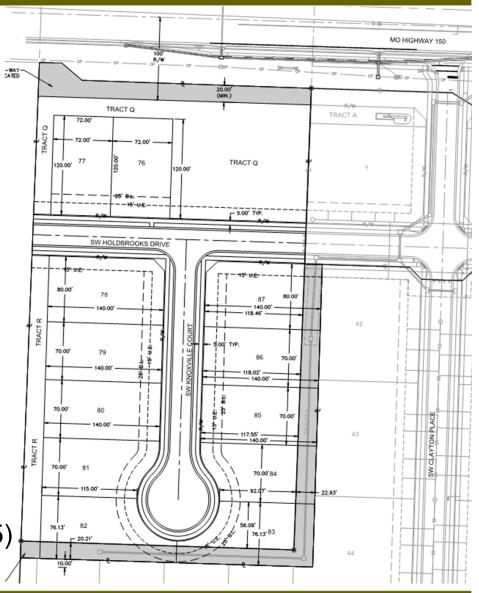
Osage 3rd Plat Rezoning and Preliminary Development Plan

#PL2021-134
June 24, 2021
LS
LEE'S SUMMIT



MISSOURI

- Size of Property
 - 4.59 Acres
- Number of lots
 - 12 Lots (24 dwelling units)
- Zoning
 - AG (existing)
 - RP-3 (Proposed)
- Density
 - 2.61 (including common area)
 - 4.17 (ex. common area)
- Comprehensive Plan Designation
 - Residential Mixed-density (2005)





Project Information





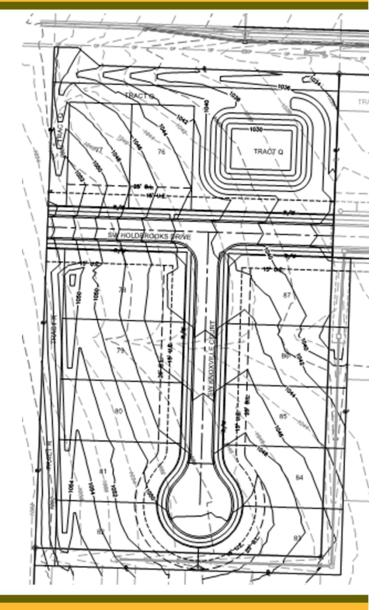
Zoning/Aerial Map




Elevations

Maximum number of Cul-de-sac lots

- Required Cul-de-sac shall be no more than 10% of the total number of lots in the subdivision.
- Proposed 12.6%







LS

Staff Analysis

- A modification shall be granted to the 10% maximum total number of cul-de-sac lots in a subdivision, to allow for 12.6% cul-de-sac lots in the Osage subdivision.
- 2. Development shall be in accordance with the preliminary development plan dated April 4, 2021.
- 3. The architectural style and building materials for the two-family homes shall be consistent with the building elevations that were submitted with the preliminary development plan dated April 4, 2021.
- 4. The name of Rivengate Court shall be changed as the "riven" series of names is used in another part of the City.



Conditions of Approval