

PLAT DEDICATION:

The undersigned owners of the above described tract of land have caused the same to be subdivided in the manner as shown on the accompanying plat, which subdivision and plat shall hereafter be known as: WOODSIDE RIDGE 1ST PLAT, LOTS 1 THRU 143, INCLUSIVE, AND TRACTS A, B, C, D, E, F, G AND H

PROPERTY DESCRIPTION: All of Lot 1, FOREST LAKE AT JOHN KNOX VILLAGE - 1ST PLAT, a subdivision recorded as Instrument Number 2007E0051292 in Book 1106 at Page 42 in said Jackson County Recorder of Deeds Office, the remaining Eastern portion of Lot 1, JOHN KNOX RETIREMENT VILLAGE - 10TH PLAT, a subdivision recorded as Instrument Number 1279980 in Book 35 at Page 61 in said Jackson County Recorder of Deeds Office, that was not re-platted with said FOREST LAKE AT JOHN KNOX VILLAGE - 1ST PLAT both subdivisions located in the Northeast Quarter of Section 2, Township 47 North, Range 32 West of the 5th Principal Meridian in Lee's Summit, Jackson County, Missouri, part of Lot 3B, WEST VILLAGE COMMERCIAL DEVELOPMENT. LOTS 3A AND 3B. a subdivision in said Lee's Summit recorded as Instrument Number 19E0018413 in Book 1182 at Page 62 in said Jackson County Recorder of Deeds of Office located in said Northeast Quarter and Southeast Quarter of said Section 2, and also an un-platted tract of land in said Northeast Quarter being bounded and described by or under the direct supervision of Jason S Roudebush, P.L.S. 2002014092 as follows: Commencing at the Southeast corner of said Southeast Quarter; thence North 02'53'56" East, on the East line of said Southeast Quarter, 1,328.34 feet to the Southeast corner of the North Half of said Southeast Quarter; thence North 87'49'43" West, on the South line of said North Half of said Southeast Quarter, also being along the North line and the Easterly extension of STERLING HILLS 1ST PLAT, a subdivision in said Lee's Summit recorded as Instrument Number I1188888 in Book I53 at Page 22 in said Jackson County Recorder of Deeds Office, 580.00 feet to the Southeast corner of said Lot 3B, also being the Southwest corner of Lot 1, WEST VILLAGE COMMERCIAL DEVELOPMENT, a subdivision in said Lee's Summit recorded as Instrument Number 2019E0004491 in Book 1181 at Page 8 in said Jackson County Recorder of Deeds Office, also being the Point of Beginning of the tract of land to be herein described; thence continuing North 87°49'43" West on said South line of said North Half of said Southeast Quarter, along said North line of said STERLING HILLS 1ST PLAT, also along the South line of said Lot 3B, also along the North line of STERLING HILLS 3RD PLAT, a subdivision in said Lee's Summit recorded as Instrument Number 11221580 in Book 153 at Page 96 in said Jackson County Recorder of Deeds Office, and also along the Easterly line of STERLING HILLS 5TH PLAT, a subdivision in said Lee's Summit recorded as Instrument Number 11273783 in Book 154 at Page 88 in said Jackson County Recorder of Deeds Office 2,048.70 feet to a point on said Easterly line, also being the Southwest corner of said Lot 3B, also being the Southwest corner of said North Half of said Southeast Quarter: thence North 03'05'41" East on said Easterly line. also along the West line of said Lot 3B, and also on the West line of said Southeast Quarter, 389.26 feet; thence leaving said East, West and Easterly lines, North 85°54'26" East, 236.75 feet; thence North 29°55'27" East, 306.11 feet; ∀ thence North 41°11'03" East, 60.06 feet; thence South 75°51'31" East, 21.43 feet; thence North 22°12'04" East, 173.03 feet; thence North 08'50'59" East, 50.00 feet; thence Easterly along a curve to the right having an initial tangent c bearing of South 81°09'01" East with a radius of 275.00 feet, a central angle of 12°33'32" and an arc distance of 60.28 feet: thence North 21°24'31" East. 135.10 feet: thence North 61°49'26" East. 951.56 feet: thence North 70°59'24" East. 137.47 feet: thence North 85°52'23" East. 130.41 feet: thence North 19°50'07" East. 178.42 feet: thence Westerly along ŽČŽŽ≥ a curve to the right having an initial tangent bearing of South 70°09'53" East with a radius of 425.00 feet, a central angle of 00°42'29" and an arc distance of 5.25 feet; thence North 20°32'36" East, 229.10 feet to a point on the North line of said Lot 3B, also being a point on the North Line of the South Half of the South Half of said Northeast Quarter; thence North 87°37'42" West, on said North lines, 574.95 feet to the Southeast Corner of THE FORESTS OF BROOKRIDGE ESTATES - THIRD PLAT LOTS 117-133, a subdivision in said Lee's Summit recorded as Instrument Number 11198645 in Book 153 at Page 46 in said Jackson County Recorder of Deeds Office; thence North 03°27'53" East, along the East Line of said THE FORESTS OF BROOKRIDGE ESTATES - THIRD PLAT LOTS 117-133, a distance of 765.70 feet to the Southwest corner of LOT 1, VILLAGE CARE CENTER PLAT, a subdivision in said Lee's Summit recorded as Instrument Number 1736897 in Book 143 at Page 122 in said Jackson County Recorder of Deeds Office; thence South 87°23'49" East, along the South line of said Lot 1, also along the North line and the Westerly extension of said JOHN KNOX RETIREMENT VILLAGE - 10TH PLAT and along the North line of said FOREST LAKE AT JOHN KNOX VILLAGE-1ST PLAT 1,343.71 feet to the Northeast corner of said Lot 1, FOREST LAKE AT JOHN KNOX VILLAGE-1ST PLAT, also being a point on the Existing West Right-of-Way Line of NW PRYOR ROAD, as established Right of Way Deed recorded as Instrument Number 2007E0042287 and rerecorded as Instrument Number 2007E0042288 and Instrument Number 2007E0042289 in said Jackson County Recorder of Deeds Office: thence South 03°27'53" West, along said Existing West right-of-way line. along the East line and the Southerly extension of Lot 1, FOREST LAKE AT JOHN KNOX VILLAGE-1ST PLAT, 481.43 feet; thence leaving said Existing West right-of-way line and said Southerly extension, North 86°32'07" West, 479.89 feet; thence South 03°27'53" West, 70.20 feet; thence North 86°32'07" West, 200.00 feet; thence South 03°27'53" West, 221.62 feet to a point on said North line of said South Half of said South Half of said Northeast Quarter, also being a point on said North line of said Lot 3B; thence South 87°37'42" East on said North Line of said South Half of said South Half of said Northeast Quarter and said North line of said Lot 3B, 200.04 feet to the Northeast corner of said Lot 3B also being the Northwest corner of JOHN KNOX RETIREMENT VILLAGE - 9TH PLAT, a subdivision in Lee's Summit recorded as Instrument Number 1274676 in Book 35 at Page 42 in said Jackson County Recorder of Deeds Office; thence South 03°27'53" West, along the West line of said JOHN KNOX RETIREMENT VILLAGE - 9TH PLAT, also being the Easterly line of said Lot 3B, 400.00 feet to the Southwest corner of said JOHN KNOX RETIREMENT VILLAGE - 9TH PLAT, also being the Northwest corner of Lot 3A of said WEST VILLAGE COMMERCIAL DEVELOPMENT. LOTS 3A AND 3B; thence South 04°27'05" West, along said Easterly line and said Westerly line of said Lot 3A, 289.53 feet; thence North 85.32'55" West, along said Easterly line and said Westerly line, 175.00 feet; thence South 04.27'05" West, along said Easterly line and said Westerly line, 425.00 feet; thence South 85'32'55" East, along said Easterly line and said Westerly line, 175.00 feet; thence South 04°27'05" West, on said Easterly line and said Westerly line 484.58 feet to the Southwest corner of said Lot 3A; thence South 02°53'56" West, along said Easterly line, along the existing West right of way line of NW Shamrock Avenue, as established by Right of Way Deed recorded as Instrument Number 2018E0091043 in said Jackson County Recorder of Deeds Office, and also along the West line of said Lot 1 of said WEST VILLAGE COMMERCIAL DEVELOPMENT. 385.97 feet to the Point of Beginning. Containing 3.353.806 square feet or 76.99 acres. more or less. SURVEYORS NOTES:

1. Property information referencing this survey was taken from the Commitment for Title Insurance Report, issued by Kansas City Title, Inc., File No. KCT—212929, with a Revised Date of April 23, 2020 and a Commitment Date of April 20, 2020 at 8:00 a.m.

 Bearings used hereon are based on the Missouri State Plane Coordinate System, NAD 1983, West Zone using Missouri Department of Natural Resources Monument "JA-51" with a grid factor of 0.9998994. All Coordinates shown are in meters.
 The term Per Plat is in reference to JOHN KNOX RETIREMENT VILLAGE - 10TH PLAT, recorded as Instrument Number 1279980, in Book 35, at Page 61 in Jackson County Recorder of Deeds Office.

4. The term Per Minor Plat is in reference to Minor Plat of FOREST LAKE AT JOHN KNOX VILLAGE — 1ST PLAT, recorded as Instrument Number E0051292, in Book 1106, at Page 42 in Jackson County Recorder of Deeds Office.

5. The term Per Minor Plat Lots 1—3 is in reference to Minor Plat of WEST VILLLAGE COMMERCIAL DEVELOPMENT, LOTS 1—3, recorded as Instrument Number 2019E0004491 in Book I181 at Page 8 in Jackson County Recorder of Deeds Office.

6. The term Per Minor Plat Lots 3A & 3B is in reference to Minor Plat of WEST VILLAGE COMMERCIAL DEVELOPMENT, LOTS 3A AND 3B, recorded as Instrument Number 19E0018413 in Book 1182 at Page 62 in Jackson County Recorder of Deeds Office.

7. The term Per Third Plat is in reference to THE FORESTS OF BROOKRIDGE ESTATES - THIRD PLAT LOTS 117 - 133 recorded as Instrument Number 11198645 in Book 153 at Page 46 in Jackson County Recorder of Deeds Office.

8. Lot Lines from Forest Lake at John Knox Village — 1st Plat and John Knox Village Retirement Village—10th Plat will be removed with the recording of this plat.
9. The Stream Buffer limits match the plans approved June 17, 2019.

10. Total Acreage of this plat is 76.99 acres.

This plat and survey of WOODSIDE RIDGE 1ST PLAT were executed by Olsson Inc., 1301 Burlington Street #100, North Kansas City, Missouri 64116.

I HEREBY CERTIFY: that the Plat of WOODSIDE RIDGE 1ST PLAT subdivision is based on an actual survey made by me or under my direct supervision and that said survey meets or exceeds the current Missouri Standards for Property Boundary Surveys as established by the Missouri Board for Architects, Professional Engineers, Professional Surveyors and Landscape Architects and the Missouri Department of Agriculture. I further certify that I have complied with all statutes, ordinances, and regulations governing the practice of surveying and platting of subdivisions to the best of my professional knowledge and belief.

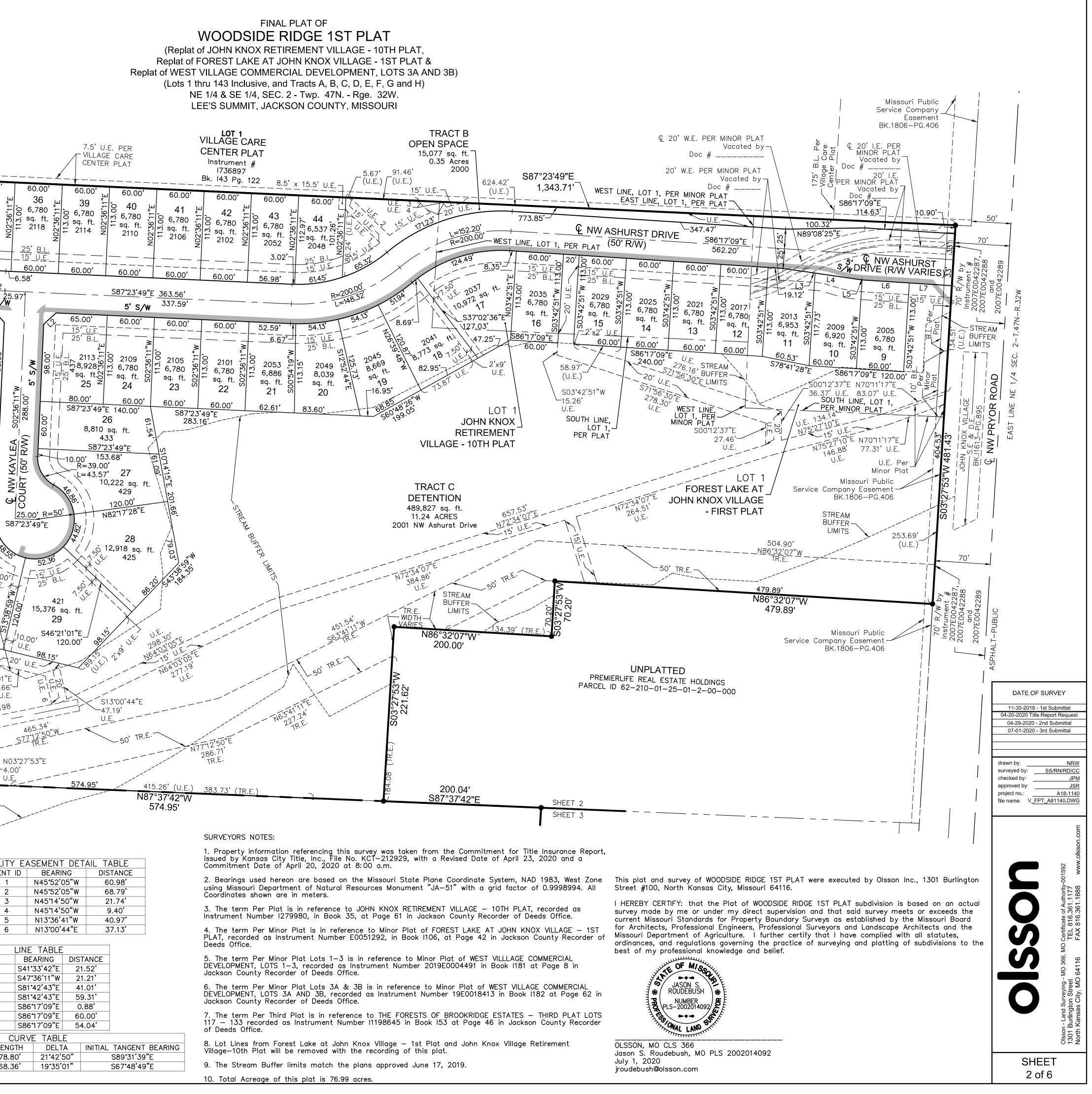


OLSSON, MO CLS 366 Jason S. Roudebush, MO PLS 2002014092 July 1, 2020 jroudebush@olsson.com

11-30-2018 - 1st Submittal 04-20-2020 Title Report Request 04-29-2020 - 2nd Submittal 07-01-2020 - 3rd Submittal drawn by:
Olsson - Land Surveying - MO 366, MO Certificate of Authority-001592 1301 Burlington Street TEL 816.361.1177 North Kansas City, MO 64116 FAX 816.361.1888 www.olsson.com
SHEET 1 of 6

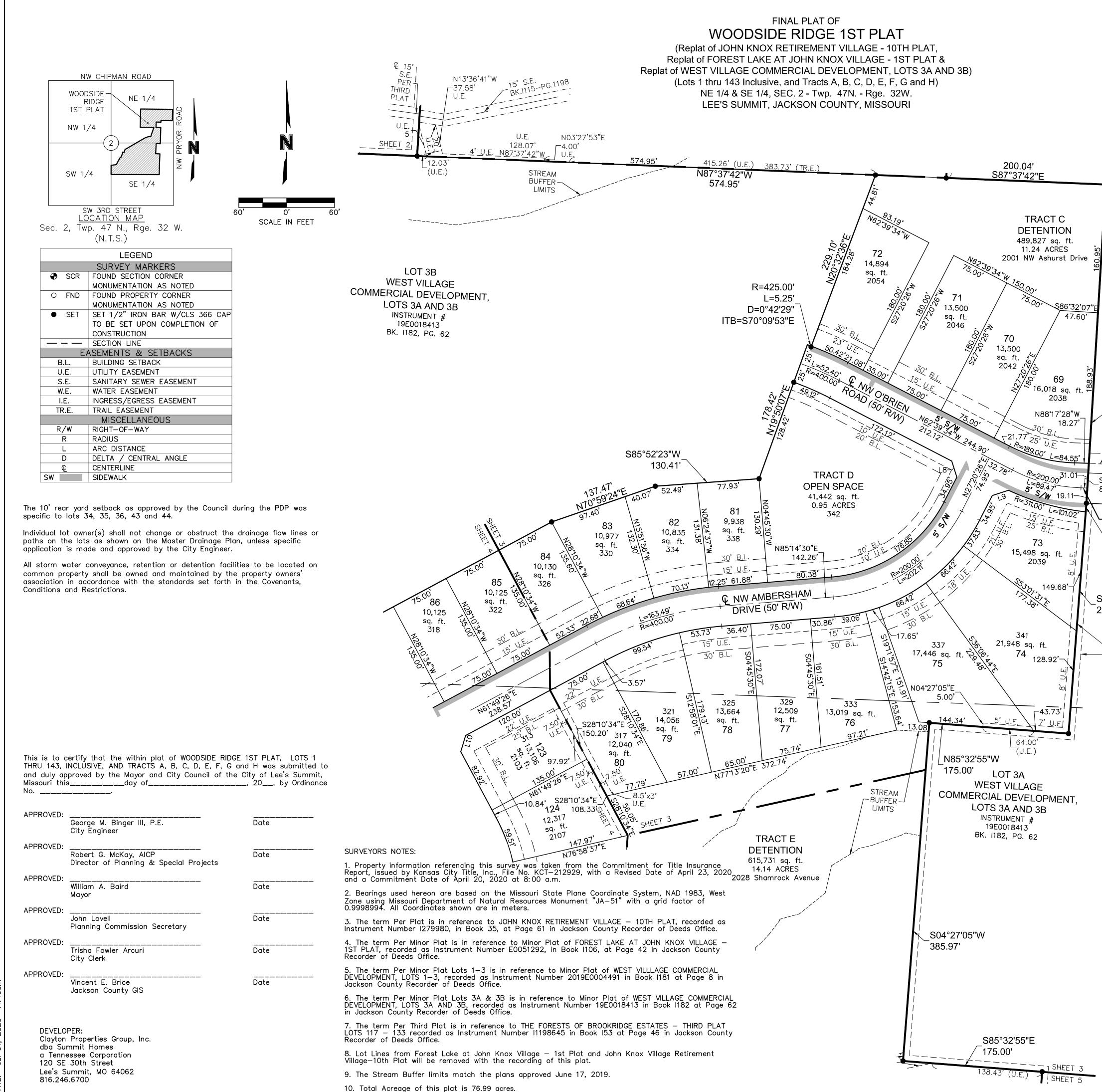
DATE OF SURVEY

	WOODS	DGE LAT 4 2	IE 1/4	NW PRYOR ROAD			OPE 2,	TRACT A N SPACE ,751 sq. ft. 0.06 Acres			
			SE 1/4	•				0.06 Acres 2200	J.E. P lat	<u>ک ال</u> اً م	60.00' 34 ш 5.781 — ч
Sec. 2	LOC	3RD STRE <u>CATION M</u> . 47 N., (N.T.S.)	ET <u>AP</u> Rge. 32	W.	60'	0' SCALE IN	60 FEET	I	Third P		5,781 11,9£.701 2126 11,9£.701
		LE	GEND	<u></u>			NV Row	25.0 V ASHUR DRIVE	ST L		<u>56.22</u> ,
•		FOUND SEC	MARKERS	ER			BLIC	S89*31'39" <u>3.50</u>	Ę4		VW ASHU
0	FND	FOUND PR	OPERTY CON	RNER				25.00 ORESTS	3'—⁄1 21.: OF¦ —	'**/5	
•	SET	SET 1/2"	RON BAR V UPON CON	V/CLS 366			ES	OKRIDGE TATES -	-	25, 2	<u>, E. </u>
		CONSTRUC	ΓΙΟΝ					RD PLAT S 117 - 13		32.49, 135.49	<u>~</u>], 0,04
B.L	EAS		& SETBA	CKS			ľ	trument # 1198645	i	2125 6,543	123.85 2.02.36'11 123.85 36.05 8.05 8.05 8.05 8.05 8.05 8.05 8.05 8
U.E	E.	UTILITY EA	SEMENT					Bk. 153 Pg. 46		37	123.8 123.8 8.5 8.5
S.E W.E	E.	WATER EAS					N03	120 °27'53"E		50.00 N87*23) [,] 70.00
I.E TR.		TRAIL EAS						_7 <u>65.70'</u>			49"W 120.0 33
R/		RIGHT-OF-	LANEOUS WAY					125			200 sq. ft. 432
R		RADIUS ARC DISTA						/			<u>N87*23'49"\</u> 120.00'
D Ç	<u> </u>	CENTERLIN	ENTRAL AN E	GLE				Per		,00.09 7,2	32 200 sq. ft.
SW		SIDEWALK					. /	U.E. P Plat	625.52		428 37°23'49"W
ne 10' rea	r vard	setback as	approved	by the Co	uncil durin	g the PDP	was	7.50' L Third P	i		120.00'
oths on the oplication I storm w ommon pro	ne lots is made vater co operty in acco	e and app onveyance, shall be o ordance wi	on the Mas oved by th retention o vned and m	ster Draina e City Eng or detention naintained	ige Plan, u gineer. n facilities by the pr	to be locat operty owne he Covenant	ted on rs'			35.08, 12, 51"E	569 ^{•17'09"W} 120.00' 14,035
oths on the oplication I storm w ommon pro- ssociation	ne lots is made vater co operty in acco	as shown e and app onveyance, shall be o ordance wi	on the Mas oved by th retention o vned and m	ster Draina e City Eng or detention naintained	ige Plan, u gineer. n facilities by the pr	unless specif to be locat operty owne	ted on rs'			00°42'51"E 124.78	4 14,035 3 5 5 5 5 5 6 4 19 5 5 6 4 19 5 5 7 6 2 5 7 6 2
oths on the oplication I storm w ommon pro- ssociation	ne lots is made vater co operty in acco	as shown e and app onveyance, shall be o ordance wi	on the Mas oved by th retention o vned and m	ster Draina e City Eng or detention naintained	ige Plan, u gineer. n facilities by the pr	unless specif to be locat operty owne	ted on rs'			513°38	4 14,035 3 5 5 5 5 5 5 6 4 19 5 5 6 4 19 5 5 6 4 19 5 5 7 6 21 3 5 9 "W ^{187.8} 20.00'
oths on the oplication I storm w ommon pro- ssociation	ne lots is made vater co operty in acco	as shown e and app onveyance, shall be o ordance wi	on the Mas oved by th retention o vned and m	ster Draina e City Eng or detention naintained	ige Plan, u gineer. n facilities by the pr	unless specif to be locat operty owne	ted on rs'	127		50°42'51"E 124.78 S13°38	4 14,035 3 5 9 9 9 9 5 9 5 9 5 9 5 7 6 21 8 5 9 "W 8 9 5 7 6 21 8 5 9 "W 8 9 7 6 21 8 7 6 21 8 7 6 21 8 7 6 21 8 9 7 2 8 9 7 2 8 9 7 2 8 9 7 2 8 9 7 8 8 9 7 8 8 9 7 8 8 9 7 8 8 9 8 8 9 7 8 8 8 9 7 8 8 9 7 8 8 9 7 8 8 9 7 8 8 9 7 8 8 9 7 8 8 9 7 8 8 9 8 8 9 8 9
oths on the oplication I storm w ommon pro- ssociation	ne lots is made vater co operty in acco	as shown e and app onveyance, shall be o ordance wi	on the Mas oved by th retention o vned and m	ster Draina e City Eng or detention naintained	ige Plan, u gineer. n facilities by the pr	unless specif to be locat operty owne	ted on rs'		 N Г ³	50°42'51"E 124.78 S13°38	4 14,035 3 5 € XX S64*19 S76*21 3'59"₩ ^{187.8} 20.00' U.E. BUFFER LII
is is to c IRU 143, 1	ne lots is made vater co operty in acco and Res certify t INCLUSI	as shown e and app onveyance, shall be or ordance wi strictions.	on the Mas roved by th retention o vned and m th the stan th the stan	ster Draina e City Eng or detention naintained dards set f WOODSIDI 3, C, D, E,	ige Plan, u gineer. n facilities by the pr forth in t Forth in t	unless specif to be locat operty owne he Covenant ST PLAT, L H was subr	ted on rs' ts, `` OTS 1 mitted to	127 ↓ ↓ ↓ ↓ ↓ ↓ ↓ ↓ ↓ ↓ ↓ ↓ ↓		S13°38 STREAM 13°36'41" 7.58'	4 14,035 3 5 5 5 5 5 5 5 7 6 2 7 8 5 9 7 8 5 9 7 8 5 9 7 8 5 9 7 8 5 9 7 8 7 6 21 8 9 7 8 7 6 21 8 9 7 8 9 8 9
nis is to c IRU 143, I ad duly ap	ne lots is made vater co operty in acco and Res certify t INCLUSI oproved	as shown e and app onveyance, shall be or ordance wi strictions.	on the Mas roved by th retention o vned and m th the stan th the stan thin plat o RACTS A, E ayor and Ci	ster Draina e City Eng or detention naintained dards set f WOODSIDI 3, C, D, E, ty Council	ge Plan, u gineer. n facilities by the pr forth in t forth in t F, G and of the Ci	unless specif to be locat operty owne he Covenant ST PLAT, L	ted on rs' ts, .0TS 1 mitted to Summit, SH	127 ↓ 15' PER PER PLAT U.E. ↓ 5 U.E. ↓		S13°38 STREAM 13°36'41" 7.58'	4 14,035 3 5 9 9 9 9 9 8 9 7 6 21 8 59"W 8 9 7 6 21 8 59"W 187.8 20.00' U.E.
nis is to c first is to c firs	ne lots is made vater co operty in acco and Res certify t INCLUSI oproved	as shown e and app onveyance, shall be or ordance wi strictions.	on the Mas roved by th retention o vned and m th the stan th the stan thin plat o RACTS A, E ayor and Ci	ster Draina e City Eng or detention naintained dards set f WOODSIDI 3, C, D, E, ty Council	ge Plan, u gineer. n facilities by the pr forth in t forth in t F, G and of the Ci	unless specif to be locat operty owne he Covenant ST PLAT, L H was subr ty of Lee's 1	ted on rs' ts, .0TS 1 mitted to Summit, SH	127 ↓ 15' S.E. PER THIRD U.E. 5 ↓ U.E. ↓		S13°38 STREAM 13°36'41" 7.58'	4 14,035 3 5 5 5 5 5 5 5 5 5 5 5 5 5 5 5 5 5
nis is to c IRU 143, I d duly ap	certify t George	as shown e and app onveyance, shall be or ordance wi strictions. that the w VE, AND T by the Ma do	on the Mas roved by th retention o vned and m th the stan th the stan thin plat o RACTS A, E ayor and Ci y of	ster Draina e City Eng or detention naintained dards set f WOODSIDI 3, C, D, E, ty Council	ge Plan, u gineer. n facilities by the pr forth in t forth in t F, G and of the Ci	unless specif to be locat operty owne he Covenant ST PLAT, L H was subr ty of Lee's 1	ted on rs' ts, .0TS 1 mitted to Summit, SH	127 ↓ 15' S.E. PER THIRD U.E. 5 ↓ U.E. ↓	N 3 U 7 12.03'	S13°38 STREAM 13°36'41" 7.58'	4 14,035 3 5 5 5 5 5 5 5 5 5 5 5 5 5 5 5 5 5
is is to c and the storm wommon pro- sociation onditions of a sociation on the sociation of	certify to served serve	as shown e and app onveyance, shall be or ordance wi strictions. that the w VE, AND T by the Ma do 	on the Mas roved by th retention o vned and m th the stan th the stan thin plat o RACTS A, E ayor and Ci y of	ster Draina e City Eng or detention naintained dards set f WOODSIDI 3, C, D, E, ty Council	ge Plan, u gineer. n facilities by the pr forth in t forth in t F, G and of the Ci	unless specif to be locat operty owne he Covenant ST PLAT, L H was subr ty of Lee's S 20, by (Date	ted on rs' ts, .0TS 1 mitted to Summit, SH	127 ↓ 15' S.E. PER THIRD U.E. 5 ↓ U.E. ↓	N 3 U 7 12.03'	S13°38 STREAM 13°36'41" 7.58'	4 14,035 3 5 5 5 5 5 5 5 5 5 5 5 5 5 5 5 5 5
his is to conditions of the plication of the product of the plication of t	certify to served serve	as shown e and app onveyance, shall be or ordance wi strictions. that the w VE, AND T by the Ma to by the Ma to by the Ma to by the Ma	on the Mas roved by th retention o vned and m th the stan th the stan thin plat o RACTS A, E ayor and Ci y of	ster Draina e City Eng or detention naintained dards set f WOODSIDI 3, C, D, E, ty Council	ige Plan, u gineer. n facilities by the pr forth in t E RIDGE 1 F, G and of the Ci	unless specif to be locat operty owne he Covenant ST PLAT, L H was subr ty of Lee's S 20, by (ted on rs' ts, .0TS 1 mitted to Summit, SH	127 ↓ 15' S.E. PER THIRD U.E. 5 ↓ U.E. ↓	N 3 U 7 12.03'	S13°38 STREAM 13°36'41" 7.58'	4 14,035 3 5 5 5 5 5 5 5 5 5 5 5 5 5 5 5 5 5
his is to conditions of the plication of the plication of the plication of the plication of the provent of the provent of the plication of the	certify to served serve	as shown e and app onveyance, shall be or ordance wi strictions. that the w VE, AND T by the Ma to by the Ma to by the Ma to by the Ma	on the Mas roved by th retention o vned and m th the stan th the stan thin plat o RACTS A, E ayor and Ci y of r III, P.E.	ster Draina e City Eng or detention naintained dards set f WOODSIDI 3, C, D, E, ty Council	ige Plan, u gineer. n facilities by the pr forth in t E RIDGE 1 F, G and of the Ci	unless specif to be locat operty owne he Covenant ST PLAT, L H was subr ty of Lee's S 20, by (Date	ted on rs' ts, .0TS 1 mitted to Summit, SH	127 ↓ 15' S.E. PER THIRD U.E. 5 ↓ U.E. ↓	N 3 U 7 12.03'	S13°38 STREAM 13°36'41" 7.58'	4 14,035 3 5 5 5 5 5 5 5 5 5 5 5 5 5 5 5 5 5
aths on the oplication of sociation on onditions of and the sociation of and the sociation of and the sociation of a sociation	certify to certify to in acco and Res certify to inCLUSI proved s George City E Roberto Directo	as shown e and app onveyance, shall be or ordance wi strictions. that the w VE, AND T by the Ma to by the Ma to M. Binge ngineer	on the Mas roved by th retention o vned and m th the stan th the stan thin plat o RACTS A, E ayor and Ci y of r III, P.E.	ster Draina e City Eng or detention naintained dards set f WOODSIDI 3, C, D, E, ty Council	ige Plan, u gineer. n facilities by the pr forth in t E RIDGE 1 F, G and of the Ci	unless specif to be locat operty owne he Covenant ST PLAT, L H was subr ty of Lee's S 20, by (Date	ted on rs' ts, .0TS 1 mitted to Summit, SH	127 ↓ 15' S.E. PER THIRD U.E. 5 ↓ U.E. ↓	N 3 U 7 12.03'	S13°38 STREAM 13°36'41" 7.58'	4 14,035 3 5 5 5 5 5 5 5 5 5 5 5 5 5 5 5 5 5
aths on the oplication of sociation on onditions of and the sociation of and the sociation of and the sociation of a sociation	certify to sertify to in acco and Res certify to in acco and Res certify to inclusion s George City E George City E Robert Directo William Mayor	as shown e and app onveyance, shall be or ordance wistrictions. trictions. that the w VE, AND T by the Ma to by the Ma	on the Mas roved by th retention o vned and m th the stan th the stan thin plat o RACTS A, E ayor and Ci y of r III, P.E.	ster Draina e City Eng or detention haintained dards set f WOODSIDI 3, C, D, E, ty Council cial Project	ige Plan, u gineer. n facilities by the pr forth in t E RIDGE 1 F, G and of the Ci	unless specif to be locat operty owne he Covenant ST PLAT, L H was subr ty of Lee's S 20, by (Date	ted on rs' ts, .0TS 1 mitted to Summit, SH	127 ↓ 15' S.E. PER THIRD U.E. 5 ↓ U.E. ↓	N 3 U 7 12.03'	S13°38 STREAM 13°36'41" 7.58'	4 14,035 3 5 5 5 5 5 5 5 5 5 5 5 5 5 5 5 5 5
aiths on the oplication of sociation pro- sociation onditions of RU 143, In d duly ap souri this PPROVED: PPROVED: PPROVED: PPROVED:	certify to scertify to certify to	as shown e and app onveyance, shall be or ordance wistrictions. strictions. that the w VE, AND T by the Ma do e M. Binge ngineer c G. McKay or of Plant a A. Baird	on the Mas roved by th retention o vned and m th the stan th the stan thin plat o RACTS A, E ayor and Ci y of r III, P.E.	ster Draina e City Eng or detention haintained dards set f WOODSIDI 3, C, D, E, ty Council cial Project	ige Plan, u gineer. n facilities by the pr forth in t E RIDGE 1 F, G and of the Ci	unless specif to be locat operty owne he Covenant ST PLAT, L H was subr ty of Lee's S 20, by (ted on rs' ts, .0TS 1 mitted to Summit, SH	127 ↓ 15' S.E. PER THIRD U.E. 5 ↓ U.E. ↓	N 3 U 7 12.03'	S13°38 STREAM 13°36'41" 7.58'	4 14,035 3 5 5 5 5 5 5 5 5 5 5 5 5 5 5 5 5 5
aths on the oplication I storm wommon pro- ssociation onditions of RU 143, Ind duly ap ssouri this PPROVED: PPROVED: PPROVED: PPROVED:	certify to scertify to certify to	as shown e and app onveyance, shall be or ordance wistrictions. strictions. that the w VE, AND T by the Ma by the Ma e M. Binge ngineer c G. McKay or of Plant o vell ng Commis Fowler Ar	on the Mas roved by th retention o vned and m th the stan th the stan thin plat o RACTS A, E ayor and Ci y of r III, P.E.	ster Draina e City Eng or detention haintained dards set f WOODSIDI 3, C, D, E, ty Council cial Project	ige Plan, u gineer. n facilities by the pr forth in t E RIDGE 1 F, G and of the Ci	unless specif to be locat operty owne he Covenant ST PLAT, L H was subr ty of Lee's S 20, by (Date Date	ted on rs' ts, .0TS 1 mitted to Summit, SH	127 ↓ 15' S.E. PER THIRD U.E. 5 ↓ U.E. ↓	N 3 U 7 12.03'	S13°38 STREAM 13°36'41" 7.58'	4 14,035 3 5 5 5 5 5 5 5 5 5 5 5 5 5 5 5 5 5
nis is to c IRU 143, I nd duly ap	certify to sertify to in acco and Res certify to in acco and Res certify to inclusion s George City E Robert Directo William Mayor John I Plannin Trisha City C	as shown e and app onveyance, shall be or ordance wistrictions. strictions. that the w VE, AND T by the Ma by the Ma e M. Binge ngineer c G. McKay or of Plant o vell ng Commis Fowler Ar	on the Mas roved by th retention o vned and m th the stan th the stan thin plat o RACTS A, E ayor and Ci y of r III, P.E.	ster Draina e City Eng or detention haintained dards set f WOODSIDI 3, C, D, E, ty Council cial Project	ige Plan, u gineer. n facilities by the pr forth in t E RIDGE 1 F, G and of the Ci	unless specif to be locat operty owne he Covenant ST PLAT, L H was subr ty of Lee's S 20, by (ted on rs' ts, .0TS 1 mitted to Summit, SH	127 ↓ 15' S.E. PER THIRD U.E. 5 ↓ U.E. ↓	N 3 U 7 12.03'	S13°38 STREAM 13°36'41" 7.58'	4 14,035 3 5 5 5 5 5 5 5 5 5 5 5 5 5 5 5 5 5
aths on the plication of the provent of the	certify to sertify to in acco and Res certify to in acco and Res certify to inclusion proved s George City E Robert Directo William Mayor John I Plannie Trisha City C	as shown e and app onveyance, shall be or ordance wistrictions. strictions. e M. Binge ngineer G. McKay or of Plant a A. Baird -ovell ng Commis Fowler Ar lerk	on the Mas roved by th retention o vned and m th the stan th the stan thin plat o RACTS A, E ayor and Ci y of r III, P.E. , AICP hing & Spec ssion Secret curi	ster Draina e City Eng or detention haintained dards set f WOODSIDI 3, C, D, E, ty Council cial Project	ige Plan, u gineer. n facilities by the pr forth in t E RIDGE 1 F, G and of the Ci	unless specif to be locat operty owne he Covenant ST PLAT, L H was subr ty of Lee's S 20, by C Date Date Date Date Date	ted on rs' ts, .0TS 1 mitted to Summit, SH	127 ↓ 15' S.E. PER THIRD U.E. 5 ↓ U.E. ↓	N 3 U 7 12.03'	S13°38 STREAM 13°36'41" 7.58'	4 14,035 3 5 5 5 5 5 5 5 5 5 5 5 5 5 5 5 5 5
aths on the plication of the provent of the	certify to sertify to in acco and Res certify to in acco and Res certify to inclusion proved s George City E Robert Directo William Mayor John I Plannie Trisha City C	as shown e and app onveyance, shall be or ordance wistrictions. strictions. hat the w VE, AND T by the Ma t e M. Binge ngineer c G. McKay or of Plann a A. Baird t fowler Ar lerk	on the Mas roved by th retention o vned and m th the stan th the stan thin plat o RACTS A, E ayor and Ci y of r III, P.E. , AICP hing & Spec ssion Secret curi	ster Draina e City Eng or detention haintained dards set f WOODSIDI 3, C, D, E, ty Council cial Project	ige Plan, u gineer. n facilities by the pr forth in t E RIDGE 1 F, G and of the Ci	unless specif to be locat operty owne he Covenant ST PLAT, L H was subr ty of Lee's S 20, by C Date Date Date Date Date	ted on rs' ts, .0TS 1 mitted to Summit, SH	127 ↓ 15' S.E. PER THIRD U.E. 5 ↓ U.E. ↓	N 3 U 7 12.03'	S13°38 STREAM 13°36'41" 7.58'	4 14,035 3 5 5 5 5 5 5 5 5 5 5 5 5 5 5 5 5 5
aths on the oplication of l storm we oplication pro- ssociation onditions of anditions of and the pressouri this operated by operation o	certify to ne lots is made vater co operty in acco and Res cand Res certify to NCLUSI oproved s George City E Directo William Mayor John I Plannie Trisha City C	as shown e and app onveyance, shall be or ordance wistrictions. trictions. hat the w VE, AND T by the Ma t by the Ma t e M. Binge ngineer c G. McKay or of Plann a A. Baird t Fowler Ar lerk	on the Mas roved by th retention of vned and m th the stan th the stan thin plat of RACTS A, E ayor and Ci y of - III, P.E. - III, P.E. - Sion Secret curi	ster Draina e City Eng or detention haintained dards set f WOODSIDI 3, C, D, E, ty Council cial Project	ige Plan, u gineer. n facilities by the pr forth in t E RIDGE 1 F, G and of the Ci	unless specif to be locat operty owne he Covenant ST PLAT, L H was subr ty of Lee's S 20, by C Date Date Date Date Date	ted on rs' ts, .0TS 1 mitted to Summit, SH	127 ↓ 15' S.E. PER THIRD U.E. 5 ↓ U.E. ↓	N 3 U 7 12.03'	S13°38 STREAM 13°36'41" 7.58'	4 14,035 3 5 5 5 5 5 5 5 5 5 5 5 5 5 5 5 5 5
aths on the plication of l storm we be an	certify to and Res certify to and Res certify to in acco and Res certify to in acco des certify to certify to cer	as shown e and app onveyance, shall be or ordance wistrictions. that the wistrictions. with the wistrictions. by the Ma by the Ma covell of A. Baird covell of A. Baird covell for a plann for a plannn for a plannnn for a plannnn for a plannnn for a plannnn for a plannnn for a plannnn for a plannnnn for a plannnnnnnn for a plannnnnnnnnnnnnnnnnnnnnnnnnnnnnnnnnn	on the Mas roved by th retention of vned and m th the stan th the stan thin plat of RACTS A, E ayor and Ci y of - III, P.E. - III, P.E. - Sion Secret curi	ster Draina e City Eng or detention haintained dards set f WOODSIDI 3, C, D, E, ty Council cial Project	ige Plan, u gineer. n facilities by the pr forth in t E RIDGE 1 F, G and of the Ci	unless specif to be locat operty owne he Covenant ST PLAT, L H was subr ty of Lee's S 20, by C Date Date Date Date Date	ted on rs' ts, .0TS 1 mitted to Summit, SH	127 ↓ 15' S.E. PER THIRD U.E. 5 ↓ U.E. ↓	N 3 U 7 12.03'	S13°38 STREAM 13°36'41" 7.58'	4 14,035 3 5 5 5 5 5 5 5 5 5 5 5 5 5 5 5 5 5



LITY E	ASEMENT DET.	AIL TABLE
ENT ID	BEARING	DISTANCE
. 1	N45 * 52'05"W	60.98'
. 2	N45 ° 52'05"W	68.79 '
. 3	N45 ° 14'50"W	21.74'
. 4	N45 ° 14'50"W	9.40'
. 5	N13 ° 36'41"W	40.97'
. 6	N13 ° 00'44"E	37.13'

	LINE	TABLE						
IE	BE	ARING	DIS	TANCE				
1	S41*	33 ' 42"E	2	1.52'				
2	S47*	7 ° 36'11"W 21.21'		1.21'				
3	S81*	42 ' 43"E	4	1.01'				
1	S81*	42 ' 43"E	5	9.31'				
5	S86*17'09"E		S86°17'09"E		C).88'		
5	S86*	S86 ° 17'09"E		0.00'				
7	S86*17'09"E		5	4.04'				
CURVE TABLE			E					
LENGTH DELT		A	INITIAL	TANGENT	BEARING			
78.8	78.80' 21'42'5		50"		S89'31'39	"Е		
68.3	3.36' 19 ' 35'				01"		S67'48'49	"F



SHEET 3 LOT 1 JOHN KNOX RETIREMENT VILLAGE -9TH PLAT Instrument # 1274676 Bk. 35, Pg. 42 S03°27'53"W 400.00' 12' U.E. Per 25'B.L. John Knox Retirement / John Knox Retirement Village — 9th Plat Village — 9th Plat LINE TABLE S88°17'28"E NW O'BRIEN BEARING DISTANCE LINE 8.00' S17*****39'34"E 21.21' L8 ROAD S72**°**07'10"W 21.32' L9 € NW O'BRIEN ROAD L10 N16°49'26"E 21.21' (R/W VARIES) -10.92' LOT 3A WEST VILLAGE COMMERCIAL DEVELOPMENT, LOTS 3A AND 3B INSTRUMENT # S04°27'05"W 19E0018413 289.53' BK. 1182, PG. 62 7.50' U.E. Per -Minor Plat Lots 3A & 3B DATE OF SURVEY 11-30-2018 - 1st Submittal 04-20-2020 Title Report Request 04-29-2020 - 2nd Submittal 07-01-2020 - 3rd Submittal drawn by: surveyed by: <u>SS/RN/RD/CC</u> checked by: approved by: project no.: file name: V_FPT_A81140.DWG This plat and survey of WOODSIDE RIDGE 1ST PLAT were executed by Olsson Inc., 1301 Burlington Street #100, North Kansas City, Missouri 64116. I HEREBY CERTIFY: that the Plat of WOODSIDE RIDGE 1ST PLAT subdivision is based on an actual survey made by me or under my direct supervision and that said survey meets or exceeds the current Missouri Standards for Property Boundary Surveys as established by the Missouri Board for Architects, Professional Engineers, Professional Surveyors and Landscape Architects and the S Missouri Department of Agriculture. I further certify that I have complied with all statutes, ordinances, and regulations governing the practice of surveying and platting of subdivisions to the best of my professional knowledge and belief. E OF MIS >••• JASON S. ROUDEBUSH NUMBER VPLS-2002014092 ►•◄

OLSSON, MO CLS 366 Jason S. Roudebush, MO PLS 2002014092 July 1, 2020 jroudebush@olsson.com

SHEET 2

SHEET 3 of 6

NRW

JPM

JSF

1177 1177 1888

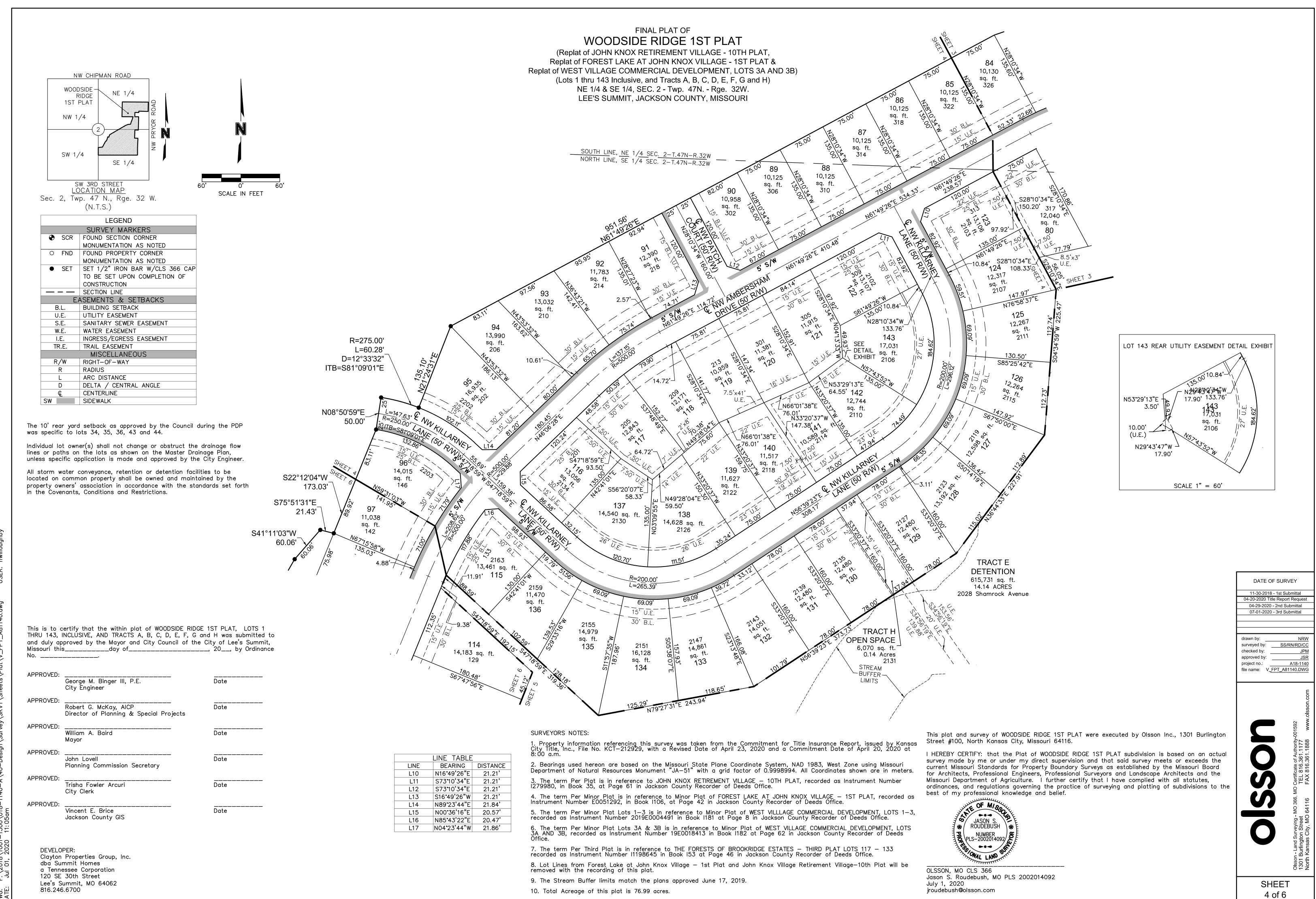
of Au 361 361

816 816

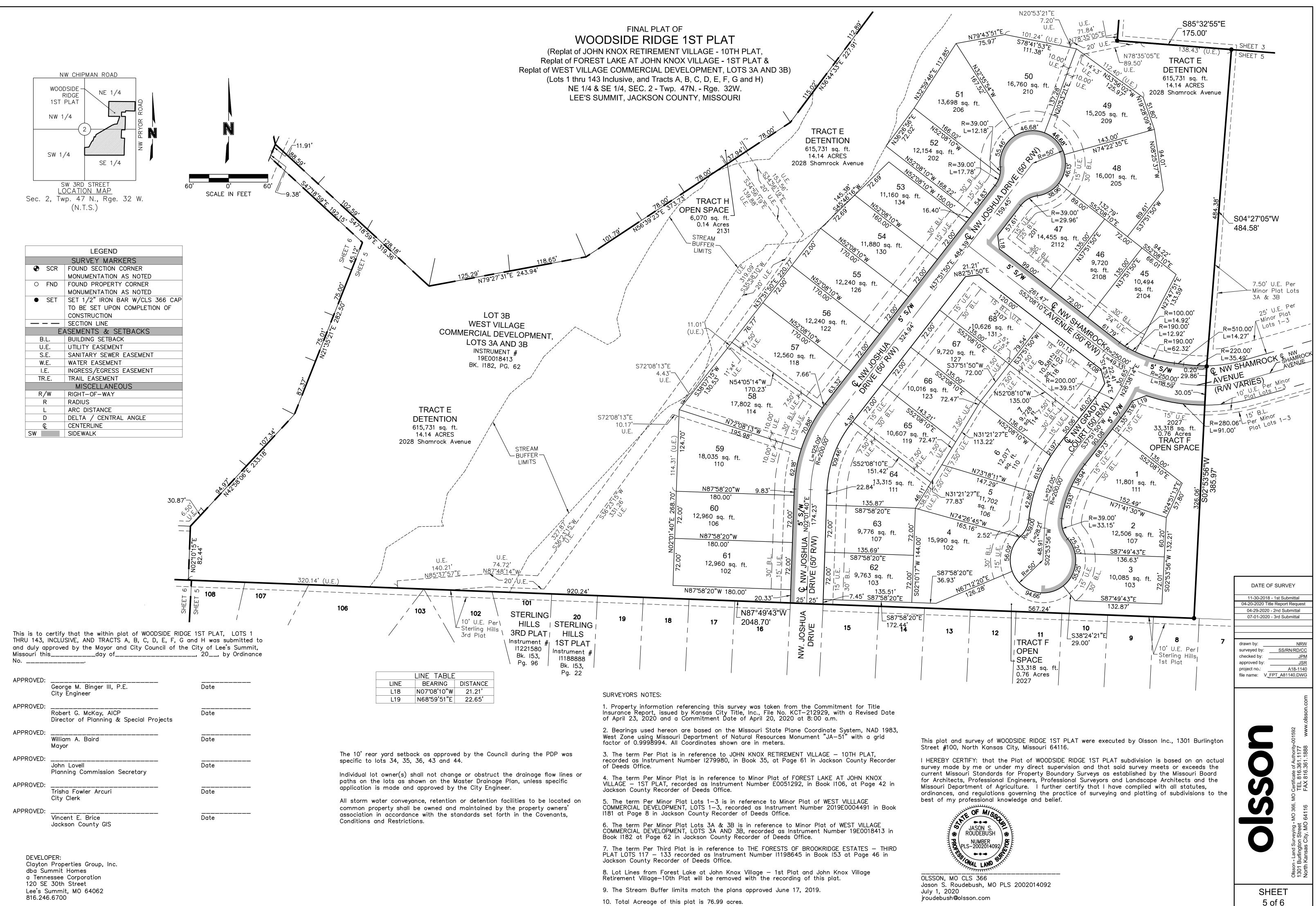
FAX

Jlssu 1301 ליל

A18-1140

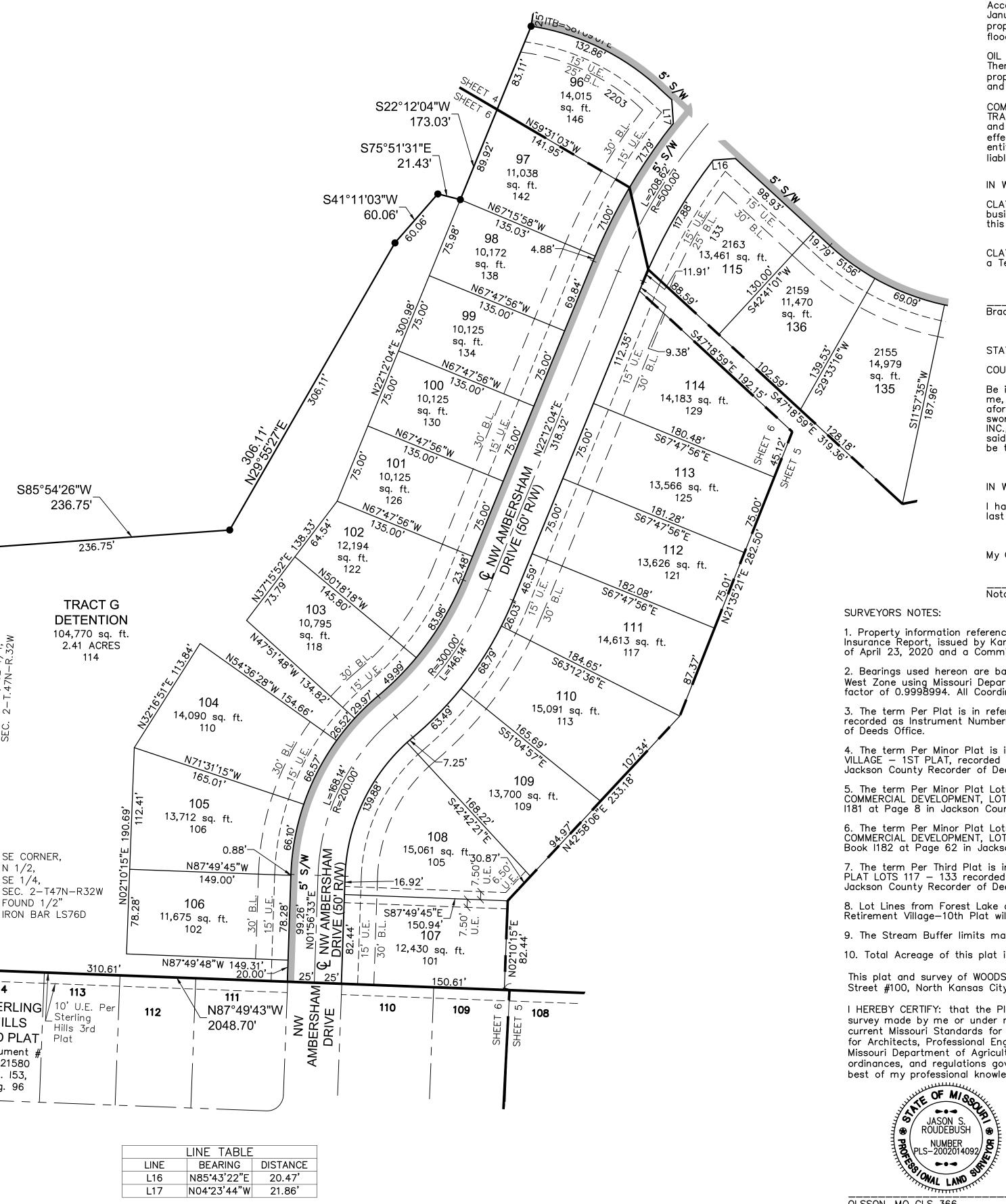


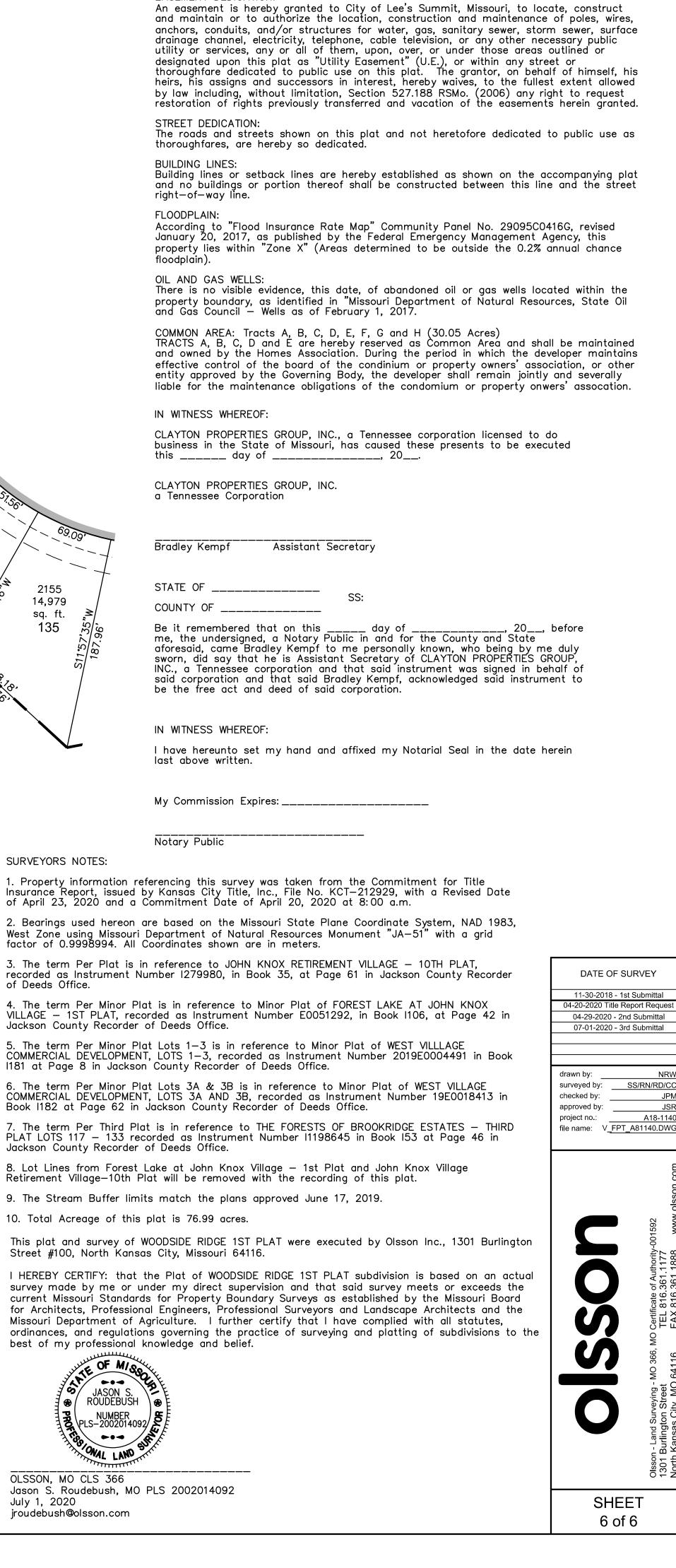
LINE	TABLE	
BEAF	RING	DISTANCE
N16 * 49	9'26"E	21.21'
S73 ° 10) ' 34"E	21.21'
S73 * 10)'34"E	21.21'
S16 * 49	26"W	21.21'
N89*23	3'44"E	21.84'
N00°36	5 ' 16"E	20.57'
N85*43	3'22"E	20.47'
N04°23	3'44"W	21.86'



	NW C	HIPMAN ROAD									
	RIDG 1ST PLA	E 🔨 NE 1/4	ROAD								
	NW 1/4		NO RO	l		N					
			NW PRY								
	SW 1/4	SE 1/4				J					
	SW 3 LOCA	BRD STREET			60'	O' ALE IN FEE	60'				
Sec.		47 N., Rge. N.T.S.)	32 W.		30		- '				
		LEGEND SURVEY MAR									
•	M	OUND SECTION	AS NOTED		_						
	M	$\frac{1}{2} \frac{1}{2} \frac{1}$	AS NOTED	366 CAP	D						
	C	BE SET UPON DNSTRUCTION	I COMPLETIO	IN OF							
R	EASE	CTION LINE MENTS & SI JILDING SETBAC									
U. S.	.E. U ⁻ .E. S <i>i</i>	ILITY EASEMEN NITARY SEWER	T EASEMENT		-						
١.	E. IN	ATER EASEMEN GRESS/EGRESS AIL EASEMENT	EASEMENT		-						
R,	/W RI	MISCELLANE									
l	L AF	ADIUS RC DISTANCE LLTA / CENTRA			_						
(Ê CE	INTERLINE DEWALK	AL ANGLE		_						
SW										218	Ì
										210	÷
The 10' red	ar yard se	tback as appr 35, 36, 43 and		Council	during the	e PDP was		-		210	
The 10' red specific to Individual la paths on t	ar yard se lots 34, ot owner(s he lots a	35, 36, 43 and s) shall not ch s shown on the	d 44. ange or obs e Master Dro	struct the ainage P	e drainage lan, unless	flow lines		-			
The 10' rec specific to Individual lo paths on t application All storm v	ar yard se lots 34, ot owner(s he lots a: is made water con	35, 36, 43 and s) shall not ch s shown on the and approved veyance, retent	d 44. ange or obs e Master Dro by the City ion or deter	struct the ainage P Engineer ntion fac	e drainage lan, unless cilities to b	flow lines specific be located	or	-		218	
The 10' rec specific to Individual lo paths on t application All storm v common pi	ar yard se lots 34, ot owner(s he lots as is made water con roperty sh in accord	35, 36, 43 and s) shall not ch s shown on the and approved veyance, retent all be owned o dance with the	d 44. ange or obs e Master Dro by the City tion or deter and maintain	struct the ainage P Engineer ntion fac ned by th	e drainage lan, unless cilities to b he propert	flow lines specific be located y owners'	or	-			
The 10' red specific to Individual la paths on t application All storm w common pr association	ar yard se lots 34, ot owner(s he lots as is made water con roperty sh in accord	35, 36, 43 and s) shall not ch s shown on the and approved veyance, retent all be owned o dance with the	d 44. ange or obs e Master Dro by the City tion or deter and maintain	struct the ainage P Engineer ntion fac ned by th	e drainage lan, unless cilities to b he propert	flow lines specific be located y owners'	or	_			
The 10' red specific to Individual la paths on t application All storm w common pr association	ar yard se lots 34, ot owner(s he lots as is made water con roperty sh in accord	35, 36, 43 and s) shall not ch s shown on the and approved veyance, retent all be owned o dance with the	d 44. ange or obs e Master Dro by the City tion or deter and maintain	struct the ainage P Engineer ntion fac ned by th	e drainage lan, unless cilities to b he propert	flow lines specific be located y owners'	or	_		217	
The 10' rea specific to Individual la paths on t application All storm w common pr association	ar yard se lots 34, ot owner(s he lots as is made water con roperty sh in accord	35, 36, 43 and s) shall not ch s shown on the and approved veyance, retent all be owned o dance with the	d 44. ange or obs e Master Dro by the City tion or deter and maintain	struct the ainage P Engineer ntion fac ned by th	e drainage lan, unless cilities to b he propert	flow lines specific be located y owners'	or			217	
The 10' red specific to Individual la paths on t application All storm w common pr association	ar yard se lots 34, ot owner(s he lots as is made water con roperty sh in accord	35, 36, 43 and s) shall not ch s shown on the and approved veyance, retent all be owned o dance with the	d 44. ange or obs e Master Dro by the City tion or deter and maintain	struct the ainage P Engineer ntion fac ned by th	e drainage lan, unless cilities to b he propert	flow lines specific be located y owners'	or		2	217	
The 10' red specific to Individual la paths on t application All storm w common pr association	ar yard se lots 34, ot owner(s he lots as is made water con roperty sh in accord	35, 36, 43 and s) shall not ch s shown on the and approved veyance, retent all be owned o dance with the	d 44. ange or obs e Master Dro by the City tion or deter and maintain	struct the ainage P Engineer ntion fac ned by th	e drainage lan, unless cilities to b he propert	flow lines specific be located y owners'	or		21 2 N03°0	217 217 216 216 15	
The 10' red specific to Individual la paths on t application All storm w common pr association	ar yard se lots 34, ot owner(s he lots as is made water con roperty sh in accord	35, 36, 43 and s) shall not ch s shown on the and approved veyance, retent all be owned o dance with the	d 44. ange or obs e Master Dro by the City tion or deter and maintain	struct the ainage P Engineer ntion fac ned by th	e drainage lan, unless cilities to b he propert	flow lines specific be located y owners'	or		21 2 N03°0	217 216 216 216 216 25'41"E	
The 10' rec specific to Individual la paths on t application All storm w common pr association Conditions	ar yard se lots 34, ot owner(s he lots as is made water con roperty sh in accord and Rest	35, 36, 43 and s) shall not ch s shown on the and approved veyance, retent all be owned of dance with the fictions.	d 44. ange or obs e Master Dro by the City tion or deter and maintain standards s	etruct the ainage P Engineer ntion fac ned by th set forth	e drainage lan, unless c cilities to b he propert n in the Co	flow lines specific be located y owners' ovenants,	on		21 	217 216 216 216 216 25'41"E	0.26
The 10' rea specific to Individual la paths on t application All storm w common pr association Conditions	certify the INCLUSIVE	35, 36, 43 and s) shall not ch s shown on the and approved veyance, retent all be owned of dance with the ictions. at the within p c, AND TRACTS y the Mayor at day of	d 44. ange or obs e Master Dro by the City tion or deter and maintain standards s blat of WOOD 5 A, B, C, D	SIDE RID , E, F, G	e drainage lan, unless c cilities to b he propert n in the Co DGE 1ST PL G and H wa	AT, LOTS	or on		21 	217 216 216 216 216 216 216 217 216 217 217 217 217 217 217 217 217 217 217	389.26
The 10' rec specific to Individual la paths on t application All storm w common pr association Conditions	certify the INCLUSIVE	35, 36, 43 and s) shall not ch s shown on the and approved veyance, retent all be owned of dance with the ictions. at the within p c, AND TRACTS y the Mayor at day of	d 44. ange or obs e Master Dro by the City tion or deter and maintain standards s blat of WOOD 5 A, B, C, D	SIDE RID , E, F, G	e drainage lan, unless c cilities to b he propert n in the Co DGE 1ST PL G and H wa	AT, LOTS	or on		21 N03°08 3 	217 216 15 5'41"E 89.26' 4 Sterling 5th	389.26'
The 10' rec specific to Individual lo paths on t application All storm w common pr association Conditions	certify the INCLUSIVE pproved b is	35, 36, 43 and a) shall not ch a shown on the and approved veyance, retent all be owned of dance with the ictions. at the within p c, AND TRACTS y the Mayor and day of	d 44. ange or obs Master Dro by the City ion or deter and maintain standards s blat of WOOD A, B, C, D, nd City Cour	SIDE RID , E, F, G	e drainage lan, unless c cilities to b he propert n in the Co DGE 1ST PL G and H wa	AT, LOTS as submitt Lee's Sum	or on		21 N03°08 3 	217 216 216 216 216 216 216 217 216 217 217 217 217 217 217 217 217 217 217	389.26
The 10' rea specific to Individual la paths on t application All storm w common pr association Conditions	certify the locure of the locu	35, 36, 43 and a) shall not ch s shown on the and approved veyance, retent all be owned of dance with the ictions. at the within p c, AND TRACTS y the Mayor a day of 	d 44. ange or obs e Master Dro by the City ion or deter and maintain standards s olat of WOOD 6 A, B, C, D, nd City Cour	SIDE RID , E, F, G	e drainage lan, unless c cilities to b he propert n in the Co DGE 1ST PL G and H wo he City of , 20 Date	AT, LOTS as submitt Lee's Sum , by Ordir	or on		21 N03°08 3 	217 216 15 5'41"E 89.26' 4 Sterling 5th	389.26'
The 10' rec specific to Individual la paths on t application All storm w common pr association Conditions This is to THRU 143, and duly a Missouri th No APPROVED: APPROVED:	certify the local state is made water con- roperty sh in accord and Resti certify the INCLUSIVE pproved b is George City Eng Robert Director	35, 36, 43 and a) shall not ch a shown on the and approved veyance, retent all be owned of dance with the ictions. at the within p c, AND TRACTS y the Mayor and day of	d 44. ange or obs e Master Dro by the City ion or deter and maintain standards s olat of WOOD A, B, C, D, nd City Cour	SIDE RID , E, F, G ncil of th	e drainage lan, unless c cilities to b he propert n in the Co DGE 1ST PL G and H wo he City of , 20	AT, LOTS as submitt Lee's Sum , by Ordir	or on		21 N03°08 3 214 213 212	217 216 216 217 216 216 217 216 217 216 217 216 217 216 217 216 217 216 217 216 217 216 217 217 216 217 217 217 217 217 217 217 217 217 217	389.26' 389.26'
The 10' rec specific to Individual lo paths on t application All storm v common pr association Conditions This is to THRU 143, and duly a Missouri th No APPROVED:	certify the local state is made water con- roperty sh in accord and Resti certify the INCLUSIVE pproved b is George City Eng Robert Director	35, 36, 43 and a) shall not ch and approved veyance, retent all be owned of dance with the ictions. at the within p c, AND TRACTS y the Mayor an day of M. Binger III, P ineer G. McKay, AICP of Planning &	d 44. ange or obs e Master Dro by the City ion or deter and maintain standards s olat of WOOD A, B, C, D, nd City Cour	SIDE RID , E, F, G ncil of th	e drainage lan, unless c cilities to b he propert n in the Co DGE 1ST PL G and H wo he City of , 20 Date	AT, LOTS as submitt Lee's Sum , by Ordir	or on		21 N03°08 3 214 213 212	217 216 5'41"E 89.26' 4 5th Plat 7.50 5th Plat	389.26
The 10' rec specific to Individual la paths on t application All storm w common pr association Conditions This is to THRU 143, and duly a Missouri th No APPROVED: APPROVED:	certify the lots add is made water con- roperty sh in accord and Resti certify the INCLUSIVE pproved b is George City Eng Robert Director	35, 36, 43 and a) shall not ch and approved veyance, retent all be owned of dance with the ictions. at the within p c, AND TRACTS y the Mayor and aday of 	d 44. ange or obs Master Dro by the City ion or deter and maintain standards s blat of WOOD A, B, C, D, nd City Cour	SIDE RID , E, F, G ncil of th	e drainage lan, unless c cilities to b he propert n in the Co DGE 1ST PL G and H wo he City of 20 Date	AT, LOTS as submitt Lee's Sum , by Ordin	or on		21 N03°08 3 214 213 212 212	217 216 5'41"E 89.26' 4 5th Plat 5th Plat	389.26
The 10' rec specific to Individual lo paths on t application All storm w common pr association Conditions This is to THRU 143, and duly a Missouri th No APPROVED: APPROVED:	certify the lots 34, ot owner(s is made water con- roperty sh in accord and Restr certify the local and Restr pproved b is George City Eng Robert Director	35, 36, 43 and a) shall not ch and approved veyance, retent all be owned of dance with the ictions. at the within p f, AND TRACTS y the Mayor and day of day of 	d 44. ange or obs Master Dro by the City ion or deter and maintain standards s blat of WOOD A, B, C, D, nd City Cour	SIDE RID , E, F, G ncil of th	e drainage lan, unless c. cilities to b he propert n in the Co DGE 1ST PL Gand H wo he City of Date Date	AT, LOTS as submitt Lee's Sum , by Ordir	or on		21 N03°08 3 214 213 212 212	217 216 5'41"E 89.26' 4 5th Plat 5th Plat	389.26
The 10' rec specific to Individual la paths on t application All storm w common pr association Conditions This is to THRU 143, and duly a Missouri th No APPROVED: APPROVED: APPROVED: APPROVED:	certify the lots 34, ot owner(s is made water con- roperty sh in accord and Resti certify the INCLUSIVE pproved b is George City Eng Robert Director William Mayor Trisha F City Cle	35, 36, 43 and a) shall not ch and approved veyance, retent all be owned of dance with the ictions. AND TRACTS y the Mayor and day of M. Binger III, P ineer G. McKay, AICP of Planning & A. Baird vell Commission S owler Arcuri	d 44. ange or obs Master Dro by the City ion or deter and maintain standards s blat of WOOD A, B, C, D, nd City Cour	SIDE RID , E, F, G ncil of th	e drainage lan, unless c. cilities to b he propert n in the Co DGE 1ST PL G and H wo he City of , 20 Date	AT, LOTS as submitt Lee's Sum , by Ordir	or on		21 N03°08 3 214 213 212 212	217 217 216 5'41"E 89.26' 4 5th Plat 217 5th Plat 217 216 217 216 217 216 217 216 217 216 217 217 217 217 217 217 217 217 217 217	- <u>+</u>
The 10' rec specific to Individual la paths on t application All storm w common pu association Conditions This is to This is to THRU 143, and duly a Missouri th No APPROVED: APPROVED: APPROVED:	certify the is made water con- roperty sh in accord and Resti certify the INCLUSIVE pproved b is George City Eng City Eng Robert Director William Mayor John Lo Planning Trisha F City Cle	35, 36, 43 and a) shall not ch and approved veyance, retent all be owned of dance with the ictions. AND TRACTS y the Mayor and day of M. Binger III, P ineer G. McKay, AICP of Planning & A. Baird vell Commission S owler Arcuri	d 44. ange or obs Master Dro by the City ion or deter and maintain standards s blat of WOOD A, B, C, D, nd City Cour	SIDE RID , E, F, G ncil of th	e drainage lan, unless c. cilities to b he propert n in the Co DGE 1ST PL Gand H wo he City of Date Date	AT, LOTS as submitt Lee's Sum , by Ordir	or on		21 N03°08 3214 213 212 212 212 21 21 21 21 21 21 21 21 21	217 217 216 5'41"E	389.26' 389.26'

FINAL PLAT OF WOODSIDE RIDGE 1ST PLAT (Replat of JOHN KNOX RETIREMENT VILLAGE - 10TH PLAT. Replat of FOREST LAKE AT JOHN KNOX VILLAGE - 1ST PLAT & Replat of WEST VILLAGE COMMERCIAL DEVELOPMENT, LOTS 3A AND 3B) (Lots 1 thru 143 Inclusive, and Tracts A, B, C, D, E, F, G and H) NE 1/4 & SE 1/4, SEC. 2 - Twp. 47N. - Rge. 32W. LEE'S SUMMIT, JACKSON COUNTY, MISSOURI





Insurance Report, issued by Kansas City Title, Inc., File No. KCT-212929, with a Revised Date of April 23, 2020 and a Commitment Date of April 20, 2020 at 8:00 a.m.

EASEMENT DEDICATION:

West Zone using Missouri Department of Natural Resources Monument "JA-51" with a grid factor of 0.9998994. All Coordinates shown are in meters.

VILLAGE - 1ST PLAT, recorded as Instrument Number E0051292, in Book 1106, at Page 42 in Jackson County Recorder of Deeds Office.

1181 at Page 8 in Jackson County Recorder of Deeds Office.

6. The term Per Minor Plat Lots 3A & 3B is in reference to Minor Plat of WEST VILLAGE COMMERCIAL DEVELOPMENT, LOTS 3A AND 3B, recorded as Instrument Number 19E0018413 in Book 1182 at Page 62 in Jackson County Recorder of Deeds Office.

7. The term Per Third Plat is in reference to THE FORESTS OF BROOKRIDGE ESTATES — THIRD PLAT LOTS 117 — 133 recorded as Instrument Number 11198645 in Book 153 at Page 46 in Jackson County Recorder of Deeds Office.

8. Lot Lines from Forest Lake at John Knox Village — 1st Plat and John Knox Village Retirement Village-10th Plat will be removed with the recording of this plat.

10. Total Acreage of this plat is 76.99 acres.

This plat and survey of WOODSIDE RIDGE 1ST PLAT were executed by Olsson Inc., 1301 Burlington Street #100, North Kansas City, Missouri 64116.

I HEREBY CERTIFY: that the Plat of WOODSIDE RIDGE 1ST PLAT subdivision is based on an actual survey made by me or under my direct supervision and that said survey meets or exceeds the current Missouri Standards for Property Boundary Surveys as established by the Missouri Board for Architects, Professional Engineers, Professional Surveyors and Landscape Architects and the Missouri Department of Agriculture. I further certify that I have complied with all statutes, ordinances, and regulations governing the practice of surveying and platting of subdivisions to the best of my professional knowledge and belief.

OLSSON, MO CLS 366 Jason S. Roudebush, MO PLS 2002014092 July 1, 2020 jroudebush@olsson.com

DATE OF SURVEY 11-30-2018 - 1st Submittal

04-29-2020 - 2nd Submittal 07-01-2020 - 3rd Submittal

drawn by:	NRW
surveyed by:	SS/RN/RD/CC
checked by:	JPM
approved by:	JSR
project no.:	A18-1140
file name: V	FPT_A81140.DWG

1177 1177 1888

of Au 361 361

816 816

FAX