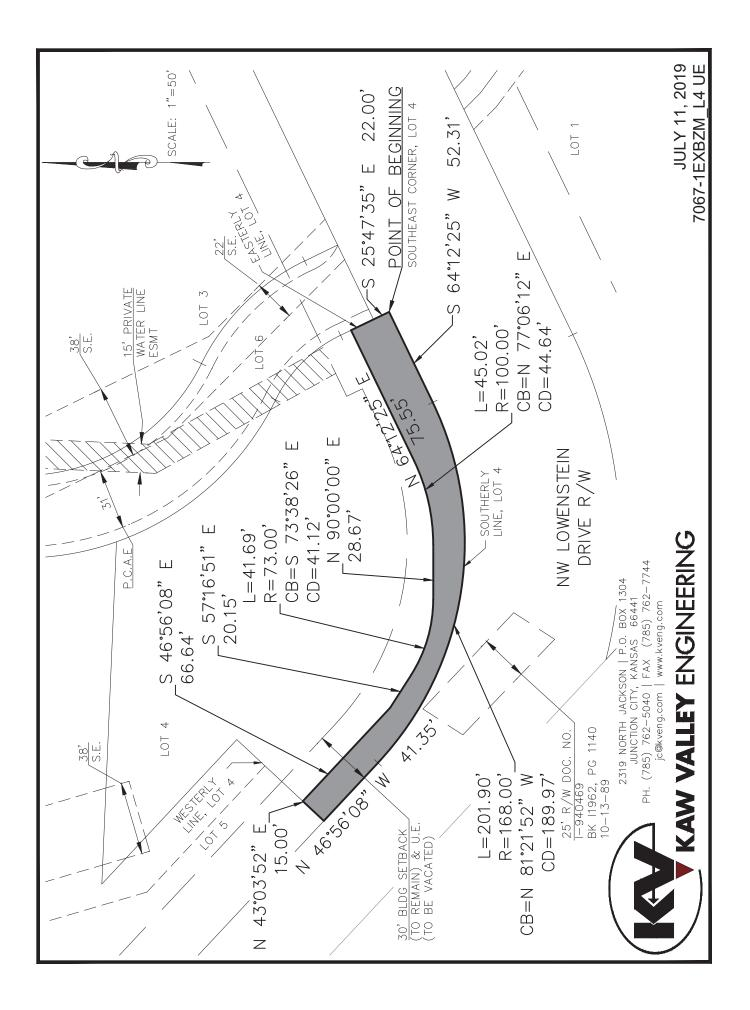


Exhibit B

THAT PORTION OF LOT 3, OF THE FINAL PLAT OF STREETS OF WEST PRYOR, LOTS 1 THRU 14, TRACTS "A", "B", "C" & "D" RECORDED AS DOCUMENT NUMBER 2019E0032538, IN THE CITY OF LEE'S SUMMIT, COUNTY OF JACKSON, STATE OF MISSOURI, BEING A STRIP OF LAND 13 FEET WIDE, LYING NORTHERLY OF THE LINE DESCRIBED AS FOLLOWS:

COMMENCING AT THE POINT OF BEGINNING AT THE SOUTHWEST CORNER OF LOT 3, ON LOWENSTEIN DRIVE RIGHT-OF-WAY; THENCE ON THE SOUTHERLY LINE OF SAID LOT 3, N 64°12'25" E 348.00 FEET TO THE SOUTHWEST CORNER OF A PLATTED 30 FOOT WIDE BUILDING SETBACK, SIDEWALK EASEMENT AND UTILITY EASEMENT, AND THE POINT OF TERMINUS.

THE SIDELINES OF THE ABOVE DESCRIBED STRIP OF LAND SHALL BE EXTENDED AND SHORTENED TO TERMINATE AT THE WEST LINE OF SAID LOT 3 AND THE WEST LINE OF SAID PLATTED 30' BUILDING SETBACK, SIDEWALK EASEMENT AND UTILITY EASEMENT.



THAT PORTION OF LOT 4, OF THE FINAL PLAT OF STREETS OF WEST PRYOR, LOTS 1 THRU 14, TRACTS "A", "B", "C" & "D" RECORDED AS DOCUMENT NUMBER 2019E0032538, IN THE CITY OF LEE'S SUMMIT, COUNTY OF JACKSON, STATE OF MISSOURI, BEING DESCRIBED AS FOLLOWS:

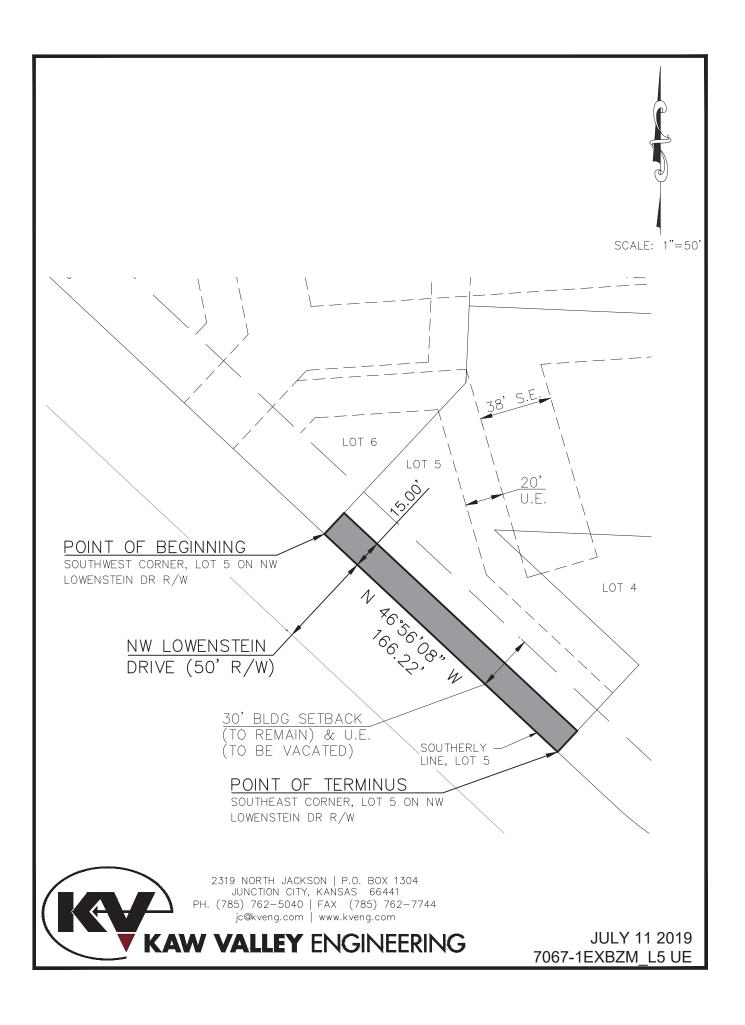
COMMENCING AT THE POINT OF BEGINNING AT THE SOUTHEAST CORNER OF SAID LOT 4; THENCE ON THE SOUTHERLY LINE OF SAID LOT 4, ON A PLATTED BEARING OF S 64°12'25" W 52.31 FEET TO A POINT OF CURVATURE; THENCE CONTINUING ON SAID SOUTHERLY LINE, SOUTHWESTERLY ON THE ARC OF A CURVE TO THE RIGHT HAVING A RADIUS OF 168.00 FEET, AN ARC LENGTH OF 201.90 FEET, AND BEING SUBTENDED BY A CHORD WHICH BEARS N 81°21'52" W 189.97 FEET; THENCE CONTINUING ON SAID SOUTHERLY LINE, N 46°56'08" W 41.35 FEET; THENCE N 43°03'52" E 15.00 FEET; THENCE S 46°56'08" E 66.64 FEET; THENCE S 57°16'51" E 20.15 FEET TO A POINT OF CURVATURE; THENCE SOUTHEASTERLY ON THE ARC OF A CURVE TO THE LEFT HAVING A RADIUS OF 73.00 FEET, AN ARC LENGTH OF 41.69 FEET, AND BEING SUBTENDED BY A CHORD WHICH BEARS S 73°38'26" E 41.12 FEET; THENCE N 90°00'00" E 28.67 FEET TO A POINT OF CURVATURE: THENCE EASTERLY ON THE ARC OF A CURVE TO THE LEFT HAVING A RADIUS OF 100.00 FEET, AN ARC LENGTH OF 45.02 FEET, AND BEING SUBTENDED BY A CHORD WHICH BEARS N 77°06'12" E 44.64 FEET; THENCE N 64°12'25" E 75.55 FEET TO THE EASTERLY LINE OF SAID LOT 4: THENCE ON SAID EASTERLY LINE, S 25°47'35" E 22.00 FEET TO THE POINT OF BEGINNING.

END OF DESCRIPTION

BASIS OF BEARINGS:

ASSUMED N 86°35'09" W ON THE NORTH LINE OF THE SOUTHEAST QUARTER OF SECTION 35, TOWNSHIP 48, RANGE 32, CITY OF LEE'S SUMMIT, COUNTY OF JACKSON, STATE OF MISSOURI.

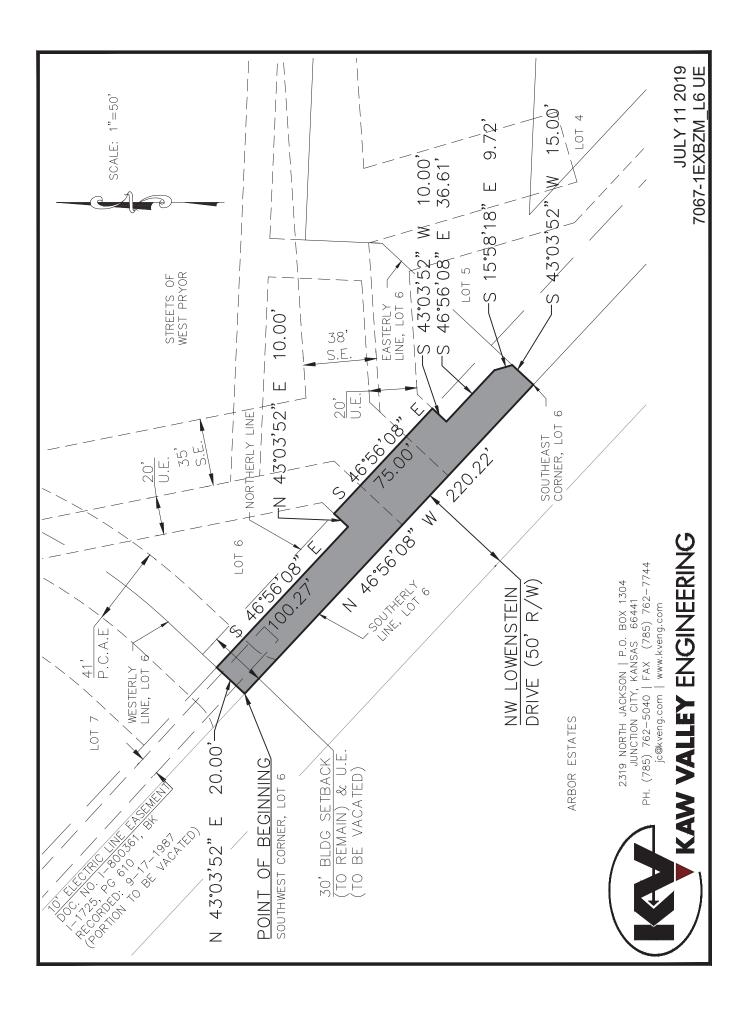
\\VMJC-FILE\CADD\CIVIL 3D PROJECTS\A14_7067-1\DESIGN\EXHIBIT\7067-1EXBZM_L4 UE.DOCX



THAT PORTION OF LOT 5, OF THE FINAL PLAT OF STREETS OF WEST PRYOR, LOTS 1 THRU 14, TRACTS "A", "B", "C" & "D" RECORDED AS DOCUMENT NUMBER 2019E0032538, IN THE CITY OF LEE'S SUMMIT, COUNTY OF JACKSON, STATE OF MISSOURI, BEING A STRIP OF LAND 15 FEET WIDE, LYING NORTHERLY OF THE LINE DESCRIBED AS FOLLOWS:

COMMENCING AT THE POINT OF BEGINNING AT THE SOUTHWEST CORNER OF LOT 5, ON LOWENSTEIN DRIVE RIGHT-OF-WAY; THENCE ON THE SOUTHERLY LINE OF SAID LOT 5, N 46°56'08" W 166.22 FEET TO THE SOUTHEAST CORNER OF SAID LOT 5, ON SAID RIGHT-OF-WAY LINE, AND THE POINT OF TERMINUS.

THE SIDELINES OF THE ABOVE DESCRIBED STRIP OF LAND SHALL BE EXTENDED AND SHORTENED TO TERMINATE AT THE EAST AND WEST LINES OF SAID LOT 5.



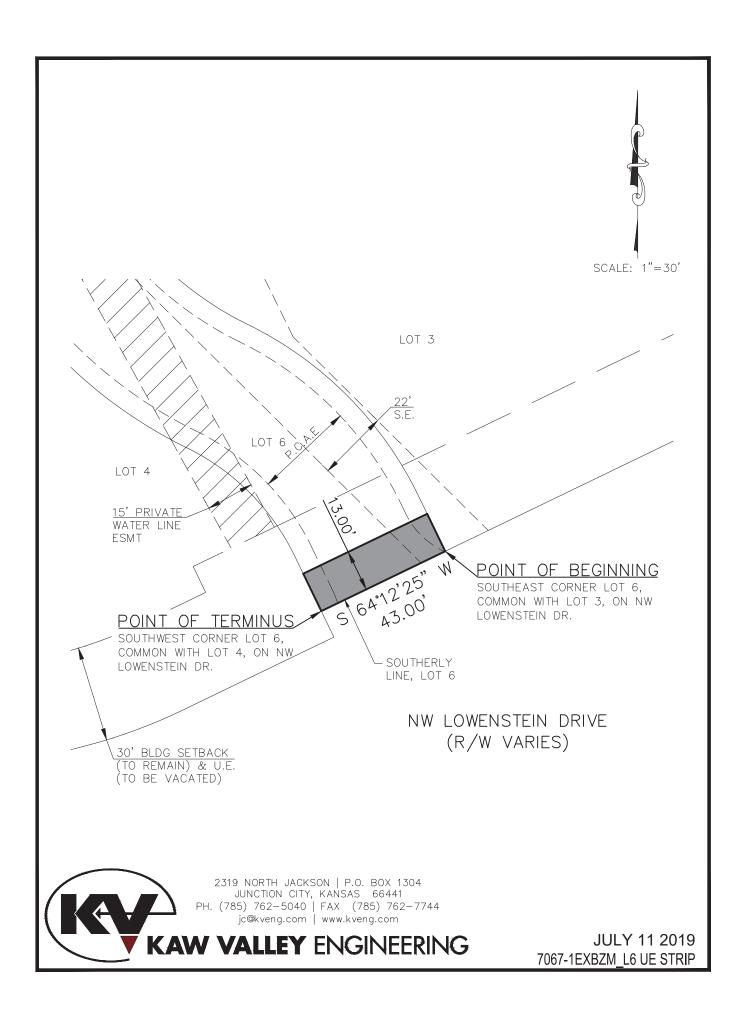
THAT PORTION OF LOT 6, OF THE FINAL PLAT OF STREETS OF WEST PRYOR, LOTS 1 THRU 14, TRACTS "A", "B", "C" & "D" RECORDED AS DOCUMENT NUMBER 2019E0032538, IN THE CITY OF LEE'S SUMMIT, COUNTY OF JACKSON, STATE OF MISSOURI, BEING DESCRIBED AS FOLLOWS:

COMMENCING AT THE POINT OF BEGINNING AT THE SOUTHWEST CORNER OF SAID LOT 6; THENCE ON THE WESTERLY LINE OF SAID LOT, ON A PLATTED BEARING OF N 43°03'52" E 20.00 FEET; THENCE PARALLEL WITH AND 20 FEET NORTHERLY FROM THE SOUTHERLY LINE OF SAID LOT 6, S 46°56'08" E 100.27 FEET; THENCE N 43°03'52" E 10.00 FEET TO THE INTERSECTION OF A PLATTED 30 FOOT WIDE BUILDING SETBACK AND UTILITY EASEMENT WITH A PLATTED 20 FOOT WIDE UTILITY EASEMENT; THENCE ON THE NORTHERLY LINE OF SAID PLATTED 30 FOOT WIDE BUILDING SETBACK AND UTILITY, S 46°56'08" E 75.00 FEET TO THE INTERSECTION OF SAID NORTHERLY LINE WITH THE EASTERLY LINE OF A PLATTED 20 FOOT WIDE UTILITY EASEMENT; THENCE S 43°03'52" W 10.00 FEET; THENCE PARALLEL WITH AND 20 FEET NORTHERLY FROM SAID SOUTHERLY LINE OF LOT 6, S 46°56'08" E 36.61 FEET; THENCE S 15°58'18" E 9.72 FEET; THENCE S 43°03'52" W 15.00 FEET TO SAID SOUTHERLY LINE; THENCE ON SAID SOUTHERLY LINE, N 46°56'08" W 220.22 FEET TO THE POINT OF BEGINNING.

END OF DESCRIPTION

BASIS OF BEARINGS:

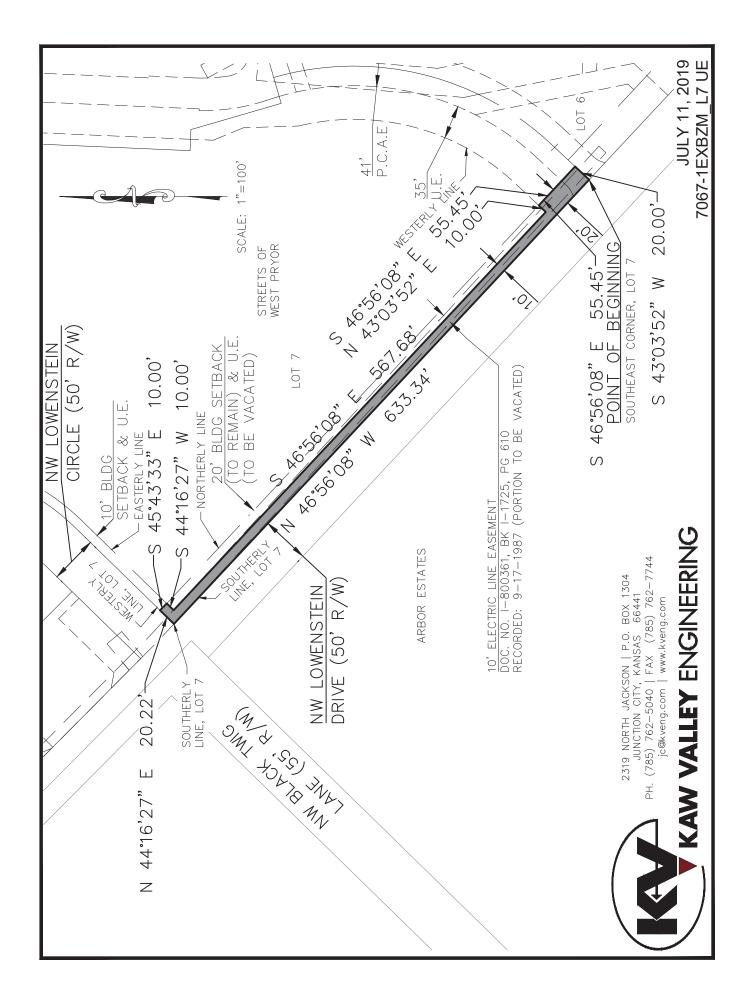
ASSUMED N 86°35'09" W ON THE NORTH LINE OF THE SOUTHEAST QUARTER OF SECTION 35, TOWNSHIP 48, RANGE 32, CITY OF LEE'S SUMMIT, COUNTY OF JACKSON, STATE OF MISSOURI.



THAT PORTION OF LOT 6, OF THE FINAL PLAT OF STREETS OF WEST PRYOR, LOTS 1 THRU 14, TRACTS "A", "B", "C" & "D" RECORDED AS DOCUMENT NUMBER 2019E0032538, IN THE CITY OF LEE'S SUMMIT, COUNTY OF JACKSON, STATE OF MISSOURI, BEING A STRIP OF LAND 13 FEET WIDE, LYING NORTHERLY OF THE LINE DESCRIBED AS FOLLOWS:

COMMENCING AT THE POINT OF BEGINNING AT THE SOUTHEAST CORNER OF LOT 6, COMMON WITH LOT 3, ON LOWENSTEIN DRIVE RIGHT-OF-WAY; THENCE ON THE SOUTHERLY LINE OF SAID LOT 6, S 64°12'25" W 43.00 FEET TO THE SOUTHWEST CORNER OF SAID LOT 6, COMMON WITH LOT 4, ON SAID RIGHT-OF-WAY LINE, AND THE POINT OF TERMINUS.

THE SIDELINES OF THE ABOVE DESCRIBED STRIP OF LAND SHALL BE EXTENDED AND SHORTENED TO TERMINATE AT THE EAST AND WEST LINES OF SAID LOT 6.



THAT PORTION OF LOT 7, OF THE FINAL PLAT OF STREETS OF WEST PRYOR, LOTS 1 THRU 14, TRACTS "A", "B", "C" & "D" RECORDED AS DOCUMENT NUMBER 2019E0032538, IN THE CITY OF LEE'S SUMMIT, COUNTY OF JACKSON, STATE OF MISSOURI, BEING DESCRIBED AS FOLLOWS:

COMMENCING AT THE POINT OF BEGINNING AT THE SOUTHEAST CORNER OF SAID LOT 7; THENCE ON THE SOUTHERLY LINE OF SAID LOT 7, ON A PLATTED BEARING OF N 46°45'08" W 633.34 FEET TO THE SOUTHWEST CORNER OF SAID LOT 7: THENCE ON THE WESTERLY LINE OF SAID LOT 7, N 44°16'27" E 20.22 FEET; THENCE S 45°43'33" E 10.00 FEET THE INTERSECTION OF THE EASTERLY LINE OF A PLATTED 10 FOOT WIDE BUILDING SETBACK AND UTILITY EASEMENT WITH THE NORTHERLY LINE OF A PLATTED 20 FOOT WIDE BUILDING SETBACK AND UTILITY EASEMENT; THENCE S 44°16'27" W 10.00 FEET; THENCE PARALLEL WITH AND 10 FEET NORTHERLY FROM SAID SOUTHERLY LINE OF SAID LOT 7, S 46°56'08" E 567.68 FEET; THENCE N 43°03'52" E 10.00 FEET TO THE INTERSECTION OF THE WESTERLY LINE OF A PLATTED 35 FOOT WIDE UTILITY EASEMENT WITH THE NORTHERLY LINE OF A PLATTED 20 FOOT WIDE BUILDING SETBACK AND UTILITY EASEMENT: THENCE ON SAID NORTHERLY LINE OF A PLATTED 20 FOOT WIDE BUILDING SETBACK AND UTILITY EASEMENT, S 46°56'08" E 55.45 FEET TO THE EASTERLY LINE OF SAID LOT 7; THENCE ON SAID EASTERLY LINE, S 43°03'52" W 20.00 FEET TO THE POINT OF BEGINNING.

END OF DESCRIPTION

BASIS OF BEARINGS:

ASSUMED N 86°35'09" W ON THE NORTH LINE OF THE SOUTHEAST QUARTER OF SECTION 35, TOWNSHIP 48, RANGE 32, CITY OF LEE'S SUMMIT, COUNTY OF JACKSON, STATE OF MISSOURI.

\\VMJC-FILE\CADD\CIVIL 3D PROJECTS\A14_7067-1\DESIGN\EXHIBIT\7067-1EXBZM_L7 UE.DOCX