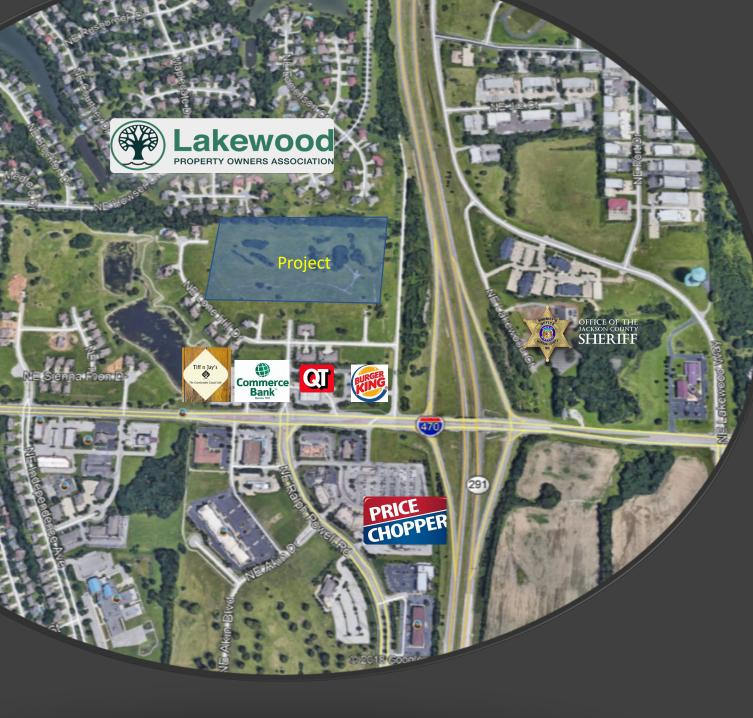
PL2019-352

Rezoning and Preliminary Development Plan for:

The Estates of Chapel Ridge Lots 23 – 31

&

The Townhomes of Chapel Ridge Lots 9 – 30 & Tracts A - F



Project Area

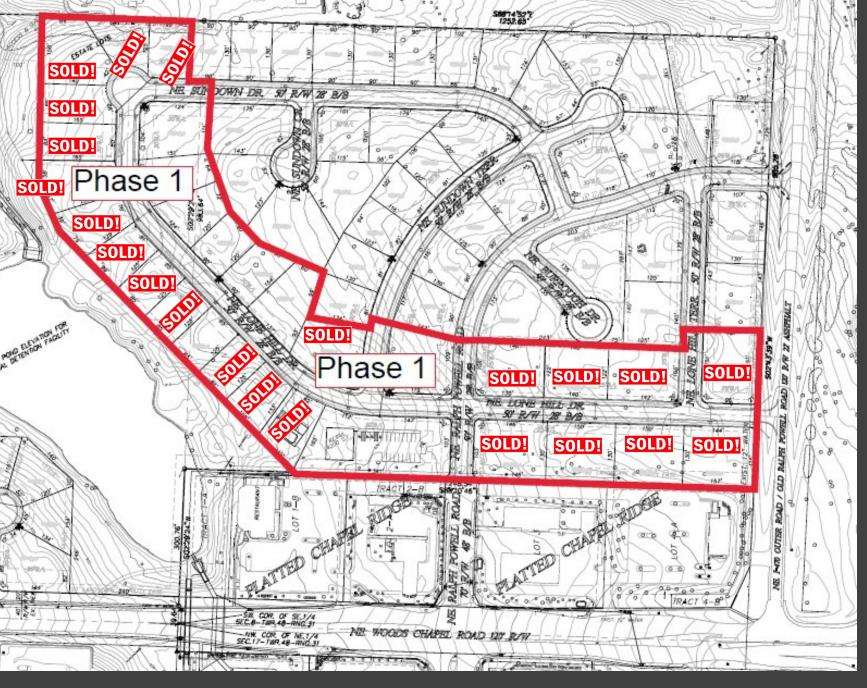
Comprehensive Plan -Medium / High Density Residential

Existing Plan

-Part of the original 2005 Development Plan for Chapel Ridge

Allowable Zoning Density

Estates (R-1) Townhomes (RP-3) 4.0 units / acre 10 units / acre



Existing Preliminary Development Plan

Townhome Lots Site Area Lots Density Estate Lots Site Area Lots Density

Overall Density

5.56 Acres 7 (21 units) 3.78 units per acre (1.26 lots per acre)

12.83 Acres 31 2.42 units per acre (2.42 lots per acre)

38 lots (2.07 lots per acre) 52 units (2.83 units per acre)

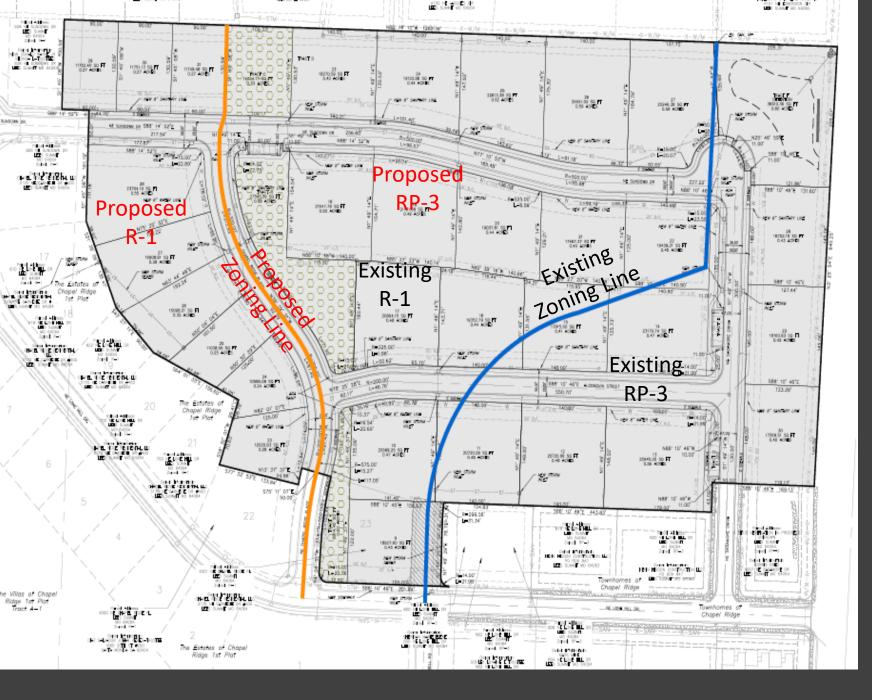
Sales Since Approval in December 2006

Estates

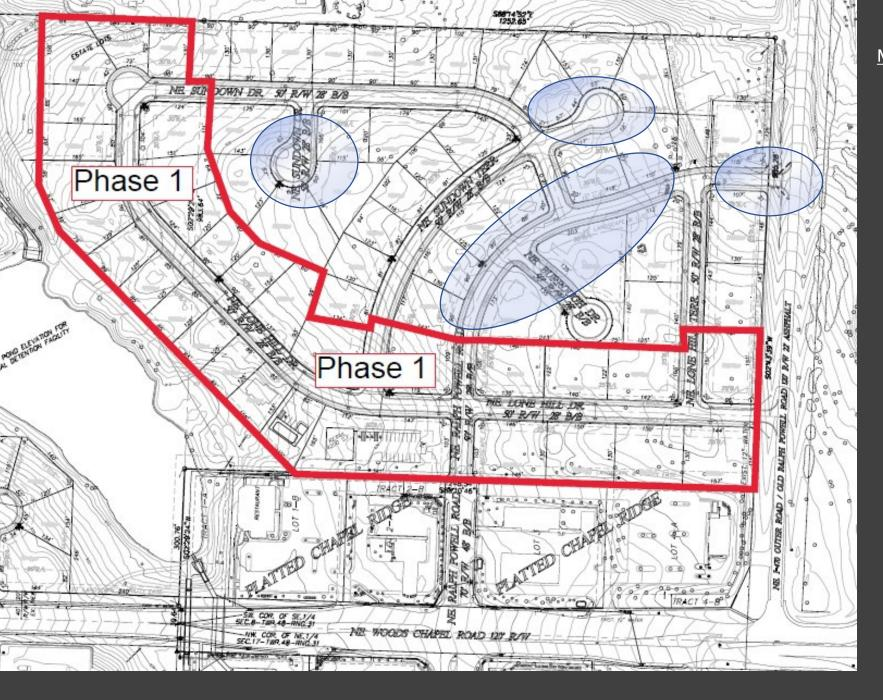
Townhomes

13 Lots (23 Lots Platted) 56% Sales in 13 Years

8 Lots (29 Units) 24 Sold 5 Under Construction 83% Sales in 13 Years



Existing Preliminary Development Plan		
Townhome Lots Site Area Lots Density	5.56 Acres 7 (21 units) 3.78 units per acre (1.26 lots per acre)	
Estate Lots Site Area Lots Density	12.83 Acres 31 2.42 units per acre (2.42 lots per acre)	
Overall Density	38 lots (2.07 lots per acre) 52 units (2.83 units per acre	
Total Units	90 Units	
Proposed Preliminary Development Plan		
Townhome Lots Site Area Lots Density	15.10 Acres 22 Lots (66 units) 4.37 units per acre (1.46 lots per acre)	
Estate Lots Site Area Lots Density	3.27 Acres 9 2.75 units per acre (2.75 lots per acre)	
Overall Density	31 lots (1.69 lots per acre) 75 units (4.08 units per acre	
Total Units	106 Units	



Modifications to Existing Plan

-Removed NE Ralph Powell Road
-Removed Access to Existing Outer Road
-Added Additional Site Greenspace
-Removed 3 cul-de-sacs
-Connected Sundown Dr to Lone Hill Terr

-Discussed Lone Hill Access to Outer Road -Required for Emergency -Required because of units

Neighborhood Meeting

Meeting Date Location Questions 11-7-19 @ 6pm Lakewood Club House

Why are you proposing more Townhomes?

The developer has elected to proceed with an increase in Townhomes and a reduction in Estates lots because the market has proven that there is a demand for good quality Townhomes and there is still a good number of Estate lots available if a building would choose to construct a larger single-family home. Additionally the developer described the new road network eliminated a number of double street lots, being a lots with a public street on the front and rear of the lot and the new plan adds a large amount of common green space, which the development team believes will provide a good buffer between the two development types and the previous plan this area was not present.

Did this plan increase the overall Density of the Development?

Yes, this plan will increase the overall density from 2.93 units per acre to 4.09 units per acre and specifically increase the Townhomes from 15 new units to 66 new units. On the previous plan there was a Landscape Easement along the entire north property line, can this be shown on the plan?

Yes, on the resubmitted plan we will provide a Landscape Easement

Can the developer or his team look into the existing retention pond on the north end because during heavy rain events the storm water goes overtop the trail and during the summer months the pond is covered with Green Algae?

During the design process the existing conditions of the pond will be evaluated in more detail but based on previous site visits it appears the pond is constructed as designed and in good working order but the Owner's Association can look into the Algae and determine if some type of maintenance can be provided if you contact them.

Why does the current plan have street parking for the development and what can be done to prevent someone from keeping a car there indefinitely?

Discussion was provided as it relates to the benefit of providing off street parking in areas where there are townhomes to alleviate on street parking and it was described that this has been a point of conversation with City staff. As for the question concerning the length of time a car can be parked in a space the Owner's Association can make some requirements about that in the CC&R's.

COMMUNITY MEETINGS



30' Landscape Easement

TREES SHALL NOT BE REMOVED FROM A TREE PRESERVATION EASEMENT WITHOUT THE CITY'S PERMISSION, UNLESS SUCH TREE IS DEAD, DISEASED OR POSE A THREAT TO THE PUBLIC OR ADJACENT PROPERTY. THE PROPERTY OWNERS, OR THEIR DESIGNEES, SHALL BE RESPONSIBLE FOR THE MAINTENANCE OF THE TREE PRESERVATION EASEMENT, INCLUDING BUT NOT LIMITED TO THE REMOVAL OF DEAD, DISEASED TREES OR TREES POSING A THREAT TO THE PUBLIC OR ADJACENT PROPERTY.

Buffer Green Space

48,550 sq of New Green Space

-Combination of Landscaping Plantings and Berms





Maintenance Provided Townhome -Yard, Snow and Exterior of Home



Main Floor	1,451 sf per Unit
Garage	472 sf per Unit
Basement	1,333 sf per Unit
Cost Per Square Foot	\$206 / sf



oor	2,058 sf
	739 sf
nt	1,497 sf
r Square Foot	\$112 / sf

