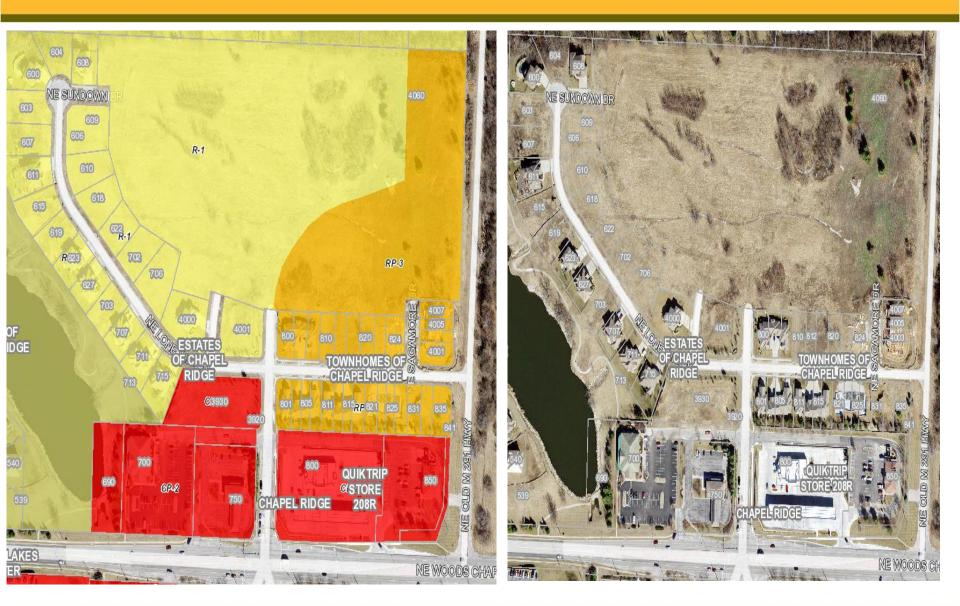
Estates of Chapel Ridge and Townhomes of Chapel Ridge Rezoning and Preliminary Development Plan



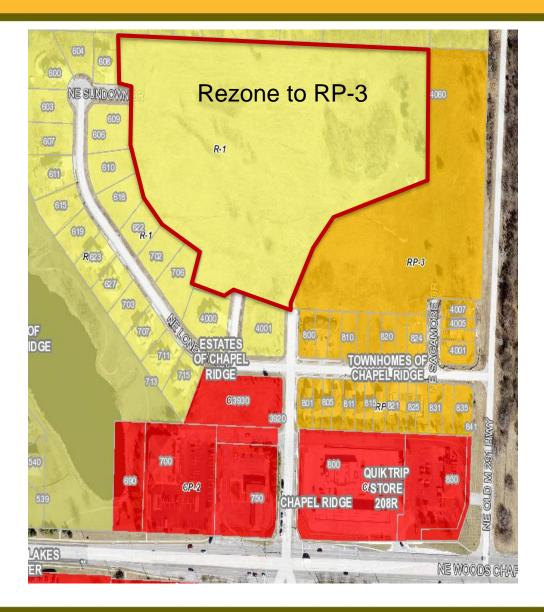


Yours Truly



Zoning and Aerial Map

LS



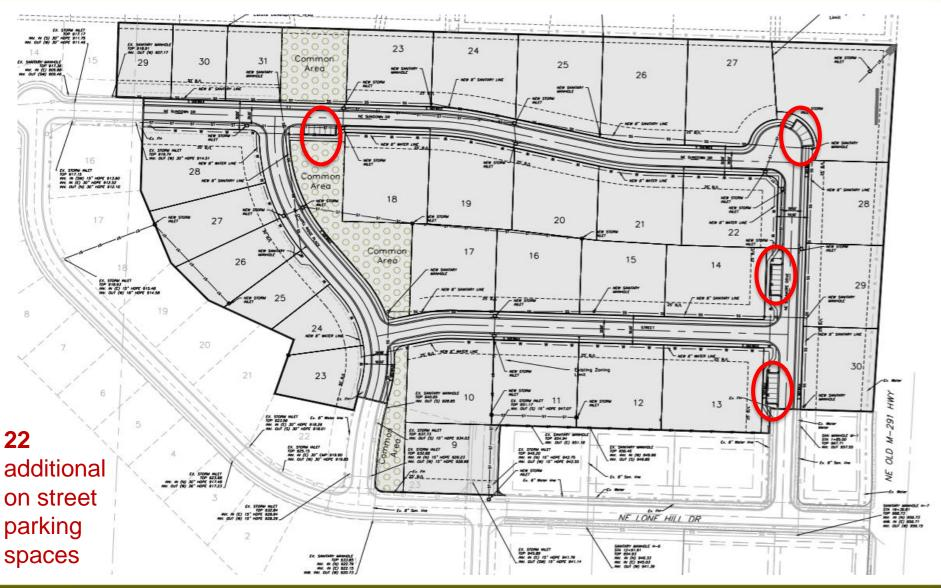
Project Information

LS

Size of Property	±19.0 Acres					
Zoning	R-1 and RP-3					
Number of Lots	31 Lots=9 estate lots +22 townhome lots					
Density	2.6 units/acre proposed – estate lots;4.4 units/acre proposed – townhome lots;					
	4.4 umts/aci	e propose	a – townnon	ne lots;		
Parking	· · · ·	le-Family Pa			wnhome Park	ing
Parking	· · · ·				wnhome Park Driveway	ing Total Spaces
Parking	Sing	le-Family Pa	rking	Tor		
Parking	Sing Garage Capacity	le-Family Par Driveway	rking Total Spaces	To Garage Capacity	Driveway	Total Spaces

Project Information

IS





Site Specific





Exterior Materials

- 1. Tile
- 2. Stone
- 3. Stucco



Elevations

- RP-3 provides for mediumdensity mixed residential uses
- Compatible with existing and planned surrounding land uses
- Meets Comprehensive Plan objectives-providing a diverse housing type that meets an identified need in the market
- Supports the Community for All Ages Plan Housing Component Goal- to encourage a more diversified housing stock for our residents.



Staff Analysis

Lee's Summit community for All Ages Plan

With the conditions of approval and as outlined in the staff letter, the application meets the requirements of the UDO and/or Design and Construction Manual

• The architectural style and building materials for the townhomes shall be consistent with the building elevations date stamped October 11, 2019.

Conditions of Approval