

Know what's below.

Call before you dig.



SITE NAME: BOWLIN ROAD

SITE NUMBER: 306045

SITE ADDRESS: 5740 NE LAKEWOOD WAY

TAKE I-70 EAST TO M-291 SOUTH, AT 2ND EXIT (#14), GO LEFT

(EAST) AND TURN LEFT (NORTH) AT FIRST STREET NE LAKEWOOD WAY, SITE WILL BE ON LEFT (WEST) SIDE OF ROAD

APPROX 0.5 MILES

LEES SUMMIT, MO 64064



LOCATION MAP

SPECIAL USE PERMIT

COMPLIANCE CODE	PROJECT LOCATION	PROJECT DESCRIPTION
ALL WORK SHALL BE PERFORMED AND MATERIALS INSTALLED IN ACCORDANCE WITH THE CURRENT EDITIONS OF THE FOLLOWING CODES AS ADOPTED BY THE LOCAL GOVERNMENT AUTHORITIES. NOTHING IN THESE PLANS IS TO BE CONSTRUED TO PERMIT WORK NOT CONFORMING TO THESE CODES.	SITE ADDRESS: 5740 NE LAKEWOOD WAY LEES SUMMIT, MO 64064 COUNTY: JACKSON GEOGRAPHIC COORDINATES:	THIS SUBMITTAL IS FOR RE-PERMITTING WITH THE CITY OF LEE'S SUMMIT. THIS SET OF DRAWINGS IS INTENDED TO DEPICT EXISTING SITE CONDITIONS.
1. INTERNATIONAL BUILDING CODE (IBC) 2. NATIONAL ELECTRIC CODE (NEC) 3. LOCAL BUILDING CODE 4. CITY/COUNTY ORDINANCES	LATITUDE: 39.01623 LONGITUDE: -94.35691 GROUND ELEVATION: 901' AMSL	PROJECT NOTES 1. THE FACILITY IS UNMANNED. 2. A TECHNICIAN WILL VISIT THE SITE APPROXIMATELY ONCE A MONTH FOR ROUTINE INSPECTION AND MAINTENANCE.
	ZONING INFORMATION: JURISDICTION: CITY OF LEE'S SUMMIT APN: 34-840-03-02-00-0-000 ZONING: AG (AGRICULTURAL)	3. EXISTING FACILITY MEETS OR EXCEEDS ALL FAA AND FCC REGULATORY REQUIREMENTS. 4. THE PROJECT WILL NOT RESULT IN ANY SIGNIFICANT LAND DISTURBANCE OR EFFECT OF STORM WATER DRAINAGE. 5. NO SANITARY SEWER, POTABLE WATER OR TRASH
UTILITY COMPANIES	PROJECT TEAM	DISPOSAL IS REQUIRED. 6. HANDICAP ACCESS IS NOT REQUIRED.
POWER COMPANY: KANSAS CITY POWER & LIGHT PHONE: (888) 471-5275 TELEPHONE COMPANY: AT&T PHONE: (888) 544-8847	TOWER OWNER: AMERICAN TOWER 10 PRESIDENTIAL WAY WOBURN, MA 01801 PROPERTY OWNER:	
	AMERICAN TOWER 10 PRESIDENTIAL WAY WOBURN, MA 01801	PROJECT LOCATION DIRECTIONS
811.	ENGINEERED BY: ATC TOWER SERVICES 3500 REGENCY PARKWAY SUITE 100 CARY, NC 27518	FROM KANSAS CITY, MO:

AGENT:

NICK CAEZZA

ATTORNEY, AMERICAN TOWER

10 PRESIDENTIAL WAY

WOBURN, MA 01801

SHEET INDEX SHEET DESCRIPTION: REV: DATE: BY: NO: G-001 TITLE SHEET 01/09/18 KL V-101 ALTA/NSPS LAND TITLE SURVEY V-102 EXISTING CONDITIONS AND TOPOGRAPHY PLAN C-101 OVERALL SITE PLAN 0 01/09/18 KL C-102 SITE PLAN 01/09/18 KL TOWER ELEVATION C-201 01/09/18 KL C-501 SIGNAGE 0 01/09/18 KL

ATC TOWER SERVICES 3500 REGENCY PARKWAY SUITE 100 CARY, NC 27518 PHONE: (919) 468-0112

COA: 2006031326

THESE DRAWINGS AND/OR THE ACCOMPANYING SPECIFICATION AS INSTRUMENTS OR SERVICE ARE THE EXCLUSIVE PROPERTY OF AMERICAN TOWER. THEIR USE AND PUBLICATION SHALL BE RESTRICTED TO THE ORIGINAL SITE FOR WHICH THEY ARE PREPARED. ANY USE OR DISCLOSURE OTHER THAN THAT WHICH RELATES TO AMERICAN TOWER OR THE SPECIFIED CARRIER IS STRICTLY PROHIBITED. ITILE TO THESE DOCUMENTS SHALL REMAIN THE PROPERTY OF AMERICAN TOWER WHETHER OR NOT THE PROJECT IS EXECUTED. NEITHER THE ARCHITECT NOR THE ENGINEER WILL BE PROVIDING ON-SITE CONSTRUCTION REVIEW OF THIS PROJECT. CONTRACTOR(S) MUST VERIFY ALL DIMENSIONS AND ADVISE AMERICAN TOWER OF ANY DISCREPANCIES. ANY PRIOR ISSUANCE OF THIS DRAWING IS SUPERSEDED BY THE LATEST VERSION ON FILE WITH AMERICAN TOWER. THESE DRAWINGS AND/OR THE ACCOMPANYING

ı	REV.	DESCRIPTION	BY	DATE
ı	<u> </u>	FOR CONSTRUCTION	KL	01/10/18
ı	\triangle			
l	\wedge			
ı				
l				

ATC SITE NUMBER:

306045

ATC SITE NAME:

BOWLIN ROAD

SITE ADDRESS: 5740 NE LAKEWOOD WAY LEES SUMMIT. MO 64064

DRAWN BY:	KL
APPROVED BY:	KRF
DATE DRAWN:	01/10/18
ATC JOB NO:	12359956

TITLE SHEET

SHEET NUMBER:

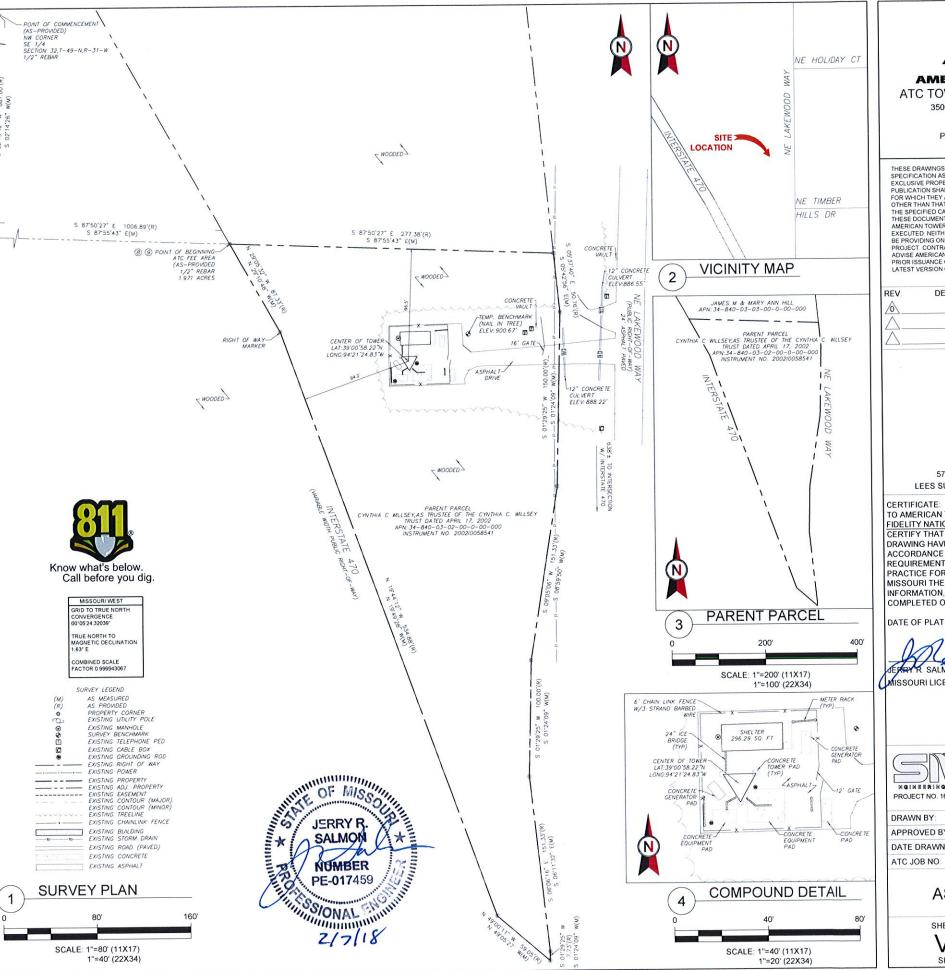
G-001

REVISION

PROJECT SUMMARY **ENGINEER'S NOTES** THIS IS AN AS-BUILT SURVEY, MADE ON THE GROUND UNDER THE SUPERVISION OF AN MISSOURI REGISTERED ENGINEER DATE OF FIELD SURVEY IS AUGUST 90, 2016 2. THE FOLLOWING SURVEYING INSTRUMENTS WERE USED AT TIME OF FIELD VISIT. NIKON INFLASS. TOTAL STATION, REFLECTORLESS AND HIPER + FIELD SURVEY DATE: 08/09/2016 SITE ADDRESS 5740 NE LAKEWOOD WAY, LEES SUMMIT, MISSOUR PARCEL INFORMATION OWNER: CYNTHIA C WILLSEY, AS TRUSTEE OF THE CYNTHIA C. WILLSEY 3. BEARINGS ARE BASED ON MISSOURI WEST STATE PLANE COORDINATES OWNER CYNTHIA C WILLSET, AS TROSTEE OF THE OFFICIAL OF WILLS TRUST DATED APRIL 17, 2002 OWNER ADDRESS: 20 NW 107TH TER, KANSAS CITY, MISSOURI 64155 APN, 34-840-03-02-00-0-00-000 AND 83 BY GPS OBSERVATION 4. NO UNDERGROUND TILLITIES, UNDERGROUND ENCROACHMENTS OR BUILDING FOUNDATIONS WERE MEASURED OR LOCATED AS A PART OF THIS SURVEY, UNLESS OTHERWISE SHOWN. TREES AND SHRUBS NOT LOCATED, UNLESS OTHERWISE SHOWN. TOTAL AREAS: PARENT PARCEL: 1.971± ACRES UNLESS OTHERWISE SHOWN 5 BENCHMARK USED IS A OPS CONTINUOUSLY OPERATING REFERENCE STATION, PID DNSSS ONSITE BENCHMARK IS AS SHOWN HEREON ELEVATIONS SHOWN ARE IN FEET AND REFER TO NAVO BE 6 THIS SURVEY WAS CONDUCTED FOR THE PURPOSE OF AN AS BUILT TOWER SURVEY ONLY. AND IS NOT INTENDED TO DELINEATE THE REGULATORY JURISDICTION OF ANY FEDERAL STATE, REGIONAL OR LOCAL AGENCY, BOADD, COMMISSION OR OTHER SIMILATE, REGIONAL OR LOCAL AGENCY, BOADD, COMMISSION OR OTHER SIMILATE, REGIONAL OR LOCAL AGENCY, BOADD, COMMISSION OR OTHER SIMILATE, REGIONAL OR LOCAL STATE NITION IS DIRECTED. 7 ATTENTION IS DIRECTED. 8 THE SURVEY WAS CONDUCTED WITH THE BENEFIT OF AN ABSTRACT TITLE SEARCH 9 ENGINEER HERBEY STATES THE GEODETIC COORDINATES AND THE ELEVATION SHOWN FOR THE CENTERLINE OF THE TOWER ARE ACCURATE TO WITHIN 1-20 FEET HORIZONTALLY AND TO WITHIN 1-3 FEET VERTICALLY (FAA ACCURACY CODE 1A). 10 SURVEY SHOWN HEREON CONFORMS TO THE MINIMUM REQUIREMENTS AS SET FORTH BY THE STATE BOARD FOR A CLASS "A" SURVEY. 11 FIELD DATA UPON WHICH THIS MAP OR PLAT IS BASED HAS A CLOSURE PRECISION OF NOT LESS THAN ONE-FOOT IN 15 5000 FEET (115,5000) AND AN ANGULAR ERROR THAT DOES NOT EXCEED IS ECONDS TIMES THE SOURCE ROOT OF THE NUMBER OF ANGLES TURNED FIELD TRANSFER WAS NOT UNLESS OTHERWISE SHOWN. 5. BENCHMARK USED IS A GPS CONTINUOUSLY OPERATING REFERENCE. ATC FEE AREA: 1.971± ACRES GEOGRAPHIC COORDINATES OF TOWER LATITUDE: 39°05'82.2' N VERTICAL DATUM NAVD 1988 HORIZONTAL DATUM NAD83 GROUND ELEVATION 901' COORDINATES ARE BASED ON MISSOURI STATE PLANE COORDINATES. WEST ZONE BEARINGS ARE BASED ON MISSOURI STATE PLANE COORDINATES, WEST FLOODPLAIN. PER THE FEMA FLOODPLAIN MAPS, THE SITE IS LOCATED IN AN AREA DESIGNATED AS ZONE X. COMUNITY PANEL NO : 29095C0188F DATED. 09:29/2006 BOUNDARY NOTE THIS PLAN WAS PREPARED TO SHOW THE INTERESTS OF AMERICAN TOWER CORPORATION AND IMPROVEMENTS PROXIMAL TO SAID INTERESTS. OOT OF THE NUMBER OF ANGLES TURNED, FIELD TRAVERSE WAS NO ENCROACHMENT STATEMENT THERE WERE NO VISIBLE ENCROACHMENTS WERE EVIDENT ONTO OR BEYOND THE FEE AREA OR PARENT PARCEL ADJUSTED 12 THIS SUBVEY IS NOT VALID WITHOUT THE ORIGINAL SIGNATURE AND THE ORIGINAL SEAL OF A STATE LICENSED PROFESSIONAL ENGINEER 13 THERE IS ACCESS TO THE SUBJECT PROPERTY VIA NE LAKEWOOD WAY. A PUBLIC RIGHT-OF-WAY. 14 THE LOCATION OF ALL UTILITIES SHOWN ON THE SURVEY ARE FROM 14 THE LOCATION OF ALL UTILITIES SHOWN ON THE SURVEY ARE FROM WISHE SURFACE EVIDENCE ONLY. 15 AT THE TIME OF THIS SURVEY THERE WAS NO OBSERVABLE SURFACE EVIDENCE OF EARTH MOVING WORK, BUILDING CONSTRUCTION OR BUILDING ADDITIONS WITHIN RECENT MONTHS. 16 AT THE TIME OF THIS SURVEY THERE WAS NO OBSERVABLE EVIDENCE OF THE SUBJECT PROPERTY BEING USED AS A SOLID WASTE DUMP. SUMPOR ANALYSE LANGE!! ZONING INFORMATION NOT PROVIDED ZONING R SANITARY LANDFILL AT THE TIME OF THIS SURVEY, THERE WAS NO OBSERVABLE EVIDENCE INFORMATION AT THE TIME OF OF ANY RECENT CHANGES IN STREET RIGHT-OF-WAY LINES EITHER COMPLETED OR PROPOSED, AND AVAILABLE FROM THE CONTROLLING THIS SURVEY JURISDICTION 18 AT THE TIME OF THIS SURVEY, THERE WAS NO OBSERVABLE EVIDENCE 16 AT THE TIME OF THIS SURVEY, THERE WAS NO OBSERVABLE EVIDENCE 16 ANY RECENT STREET OR SIDEWALK CONSTRUCTION OR REPAIRS 19. THIS PLAN WAS PREPARED TO SHOW THE INTERESTS OF AMERICAN TOWER CORPORATION AND IMPROVEMENTS PROXIMAL TO SAID INTERESTS LEGAL DESCRIPTION PARENT PARCEL - AS PROVIDED (INSTRUMENT NO. 2002)0058541]. ALT THAT PART OF THE WEST HALF OF THE SOUTHEAST QUARTER OF SECTION 32, TOWNSHIP 49 N, RANGE 31 W, IN LEE'S SUMMIT, JACKSON COUNTY, MISSOURI, DESCRIBED AS FOLLOWS COMMENCING AT THE NORTHWEST CORNER OF SAID SE %, SECTION, THENCE S 2°1942° W, (THIS AND SUBSEQUENT BEARINGS ARE BASED ON THE MISSOURI STATE PLANE COORDINATE SYSTEM, WEST ZONE, METRO MON, NO, JA-29) ALONG THE WEST LINE OF SAID QUARTER SECTION, 897 OF FT. THENCE S 87°50.27° E AND PARALLEL WITH THE NORTH LINE OF SAID QUARTER SECTION, 1006.89 FT. TO A POINT ON THE EASTERLY PRIGHT-OF-WAY LINE OF INTERSTATE ROUTE L470.AND THE TRUE POINT OF BEGINNING, THENCE CONTINUING S 87°50.27° E, 277.38 FT. TO A POINT ON THE WESTERLY RIGHT-OF-WAY LINE OF THE LAKEWOOD WAY (FORMERLY MISSOURI ROUTE OH). THENCE SOUTHERLY ALONG SAID WESTERLY RIGHT-OF-WAY OF NE LAKEWOOD WAY (FORMERLY MISSOURI ROUTE OH). THENCE SOUTHERLY ALONG SAID WESTERLY RIGHT-OF-WAY OF NE LAKEWOOD WAY THE FOLLOWING COURSES AND DISTANCES. S 5°37 40°C. 50.76 FT. THENCE S 1°29.25°W, 100.00 FT., THENCE S 90°506°W, 151.33 FT., THENCE S 1°29.25°W, 100.00 FT., THENCE S 90°506°W, 151.33 FT., THENCE S 1°29.25°W, 100.00 FT., THENCE S 90°506°W, 151.33 FT., THENCE S 1°29.25°W, 7.73 FT. TO A POINT ON THE EASTERLY RIGHT-OF-WAY LINE OF MISSOURIES AND STATEMENT OF THE POINT ON THE EASTERLY RIGHT-OF-WAY LINE OF MISSOURIES AND STATEMENT OF THE POINT ON THE EASTERLY RIGHT-OF-WAY LINE OF THE POINT ON T IND BEING THE SAME PROPERTY CONVEYED TO CYNTHIA C. WILLSEY, AS TRUSTEE OF THE CYNTHIA C. WILLSEY TRUST DATED APRIL 17, 2002 FROM YNTHIA C. WILLSEY BY MISSOURI WARRANTY DEED DATED JULY 10, 2002 AND RECORDED JULY 12, 2002 IN INSTRUMENT NO. 2002/0058541 ACCESS EASEMENT - AS PROVIDED. FEE AREA IS CONTIGUOUS WITH NE LAKEWOOD WAY (A PUBLIC RIGHT-OF-WAY) THEREFORE NO ACCESS EASEMENT REQUIRED. ATC FEE AREA - AS PROVIDED (INSTRUMENT NO: 2009E0046907). ALL THAT PART OF THE WEST HALF OF THE SOUTHEAST QUARTER OF SECTION 32, TOWNSHIP 49 NORTH, RANGE 31 WEST, IN LEE'S SUMMIT, JACKSON. NOTES CORRESPONDING TO SCHEDULE B THE COMMITMENT FOR TITLE INSURANCE ISSUED BY <u>FIDELITY NATIONAL TITLE INSURANCE COMPANY</u> COMMITMENT NO. <u>23566134</u> WITH AN EFFECTIVE DATE OF <u>AUGUST 01, 2016</u> CONTAINS THE FOLLOWS SURVEY RELATED ITEMS MEMORANDUM OF LEASE, DEED BOOK 2669, PAGE 72. <u>DOES AFFECT, IS BLANKET.</u> MEMORANDUM OF SUBLEASE AND PURCHASE OPTION, INSTRUMENT NO. 2003/10059684. <u>IS THE SAME AS-PROVIDED FEE AREA SHOWN HEREON.</u> ASSIGNMENT AND ASSUMPTION OF LEASE OR OTHER AGREEMENTS. INSTRUMENT NO. 2009/E0046907. <u>IS THE SAME AS-PROVIDED FEE AREA SHOWN</u> DEED OF TRUST, ASSIGNMENT OF LEASES AND RENTS, FIXTURE FILING AND SECURITY AGREEMENT, INSTRUMENT NO. 2009E0054460 DOES AFFECT,

IS BLANKET.

UCC/FINANCING STATEMENT, INSTRUMENT NO. 2009E0051122. DOES AFFECT, IS BLANKET.






AMERICAN TOWER®

ATC TOWER SERVICES, INC.

3500 REGENCY PARKWAY SUITE 100 CARY, NC 27518 PHONE: (919) 468-0112 FAX: (919) 466-5415

THESE DRAWINGS AND/OR THE ACCOMPANYING SPECIFICATION AS INSTRUMENTS OR SERVICE ARE THE EXCLUSIVE PROPERTY OF AMERICAN TOWER THEIR USE AND PUBLICATION SHALL BE RESTRICTED TO THE ORIGINAL SITE FOR WHICH THEY ARE PREPARED ANY USE OR DISCLOSURE OTHER THAN THAT WHICH RELATES TO AMERICAN TOWER OR THE SPECIFIED CARRIER IS STRICTLY PROHIBITED TITLE TO THESE DOCUMENTS SHALL REMAIN THE PROPERTY OF AMERICAN TOWER WHETHER OR NOT THE PROPECT IS EXPOSED THE SERVIC AND USETHER THE ARCHITECT NOR THE ENGINEER WILL EXECUTED. NEITHER THE ARCHITECT NOR THE ENGINEER WILL BE PROVIDING ON-SITE CONSTRUCTION REVIEW OF THIS PROJECT, CONTRACTOR(S) MUST VERIFY ALL DIMENSIONS AND ADVISE AMERICAN TOWER OF ANY DISCREPANCIES ANY PRIOR ISSUANCE OF THIS DRAWING IS SUPERSEDED BY THE LATEST VERSION ON FILE WITH AMERICAN TOWER



306045

ATC SITE NAME

BOWLIN ROAD

SITE ADDRESS: 5740 NE LAKEWOOD WAY LEES SUMMIT, MISSOURI 64064-1244

CERTIFICATE:

TO AMERICAN TOWER CORPORATION AND FIDELITY NATIONAL TITLE INSURANCE COMPANY: CERTIFY THAT ALL PARTS OF THIS SURVEY AND DRAWING HAVE BEEN COMPLETED IN ACCORDANCE WITH THE CURRENT REQUIREMENTS OF THE STANDARDS OF PRACTICE FOR SURVEYING IN THE STATE OF MISSOURI THE BEST OF MY KNOWLEDGE, INFORMATION, AND BELIEF. THE FIELD WORK WAS COMPLETED ON 08/09/16

DATE OF PLAT OR MAP: 08/22/16

MISSOURI LICENSE NO. PE 017459



DRAWN BY: APPROVED BY: JRS DATE DRAWN: 08/22/16 306045

AS-BUILT PLAN

SHEET NUMBER: V-101

SHEET 1 OF 2

REVISION:



FIELD SURVEY DATE: 08/09/2016

SITE ADDRESS: 5740 NE LAKEWOOD WAY, LEES SUMMIT, MISSOURI

PARCEL INFORMATION
OWNER: CYNTHIA C WILLSEY, AS TRUSTEE OF THE CYNTHIA C. WILLSEY TRUST DATED APRIL 17, 2002

OWNER ADDRESS: 20 NW 107TH TER. KANSAS CITY, MISSOURI 64155

APN: 34-840-03-02-00-0-000

TOTAL AREAS: PARENT PARCEL: 1.971± ACRES ATC FEE AREA: 1.971± ACRES


BEARINGS ARE BASED ON MISSOURI STATE PLANE COORDINATES, WEST

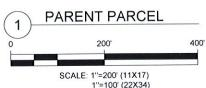
FLOODPLAIN
PER THE FEMA FLOODPLAIN MAPS. THE SITE IS LOCATED IN AN AREA
DESIGNATED AS ZONE X.
COMMUNITY PANEL NO : 2909500188F DATED :09/29/2006

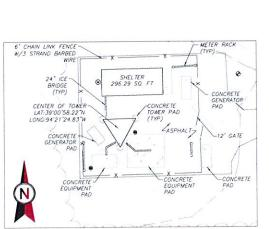
ENCROACHMENT STATEMENT
THERE WERE NO VISIBLE ENCROACHMENTS WERE EVIDENT ONTO OR
BEYOND THE FEE AREA OR PARENT PARCEL

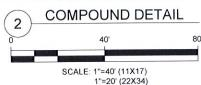
ZONING INFORMATION

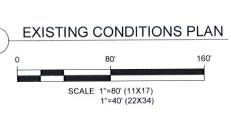
NOT PROVIDED ZONING INFORMATION AT THE TIME OF THIS SURVEY

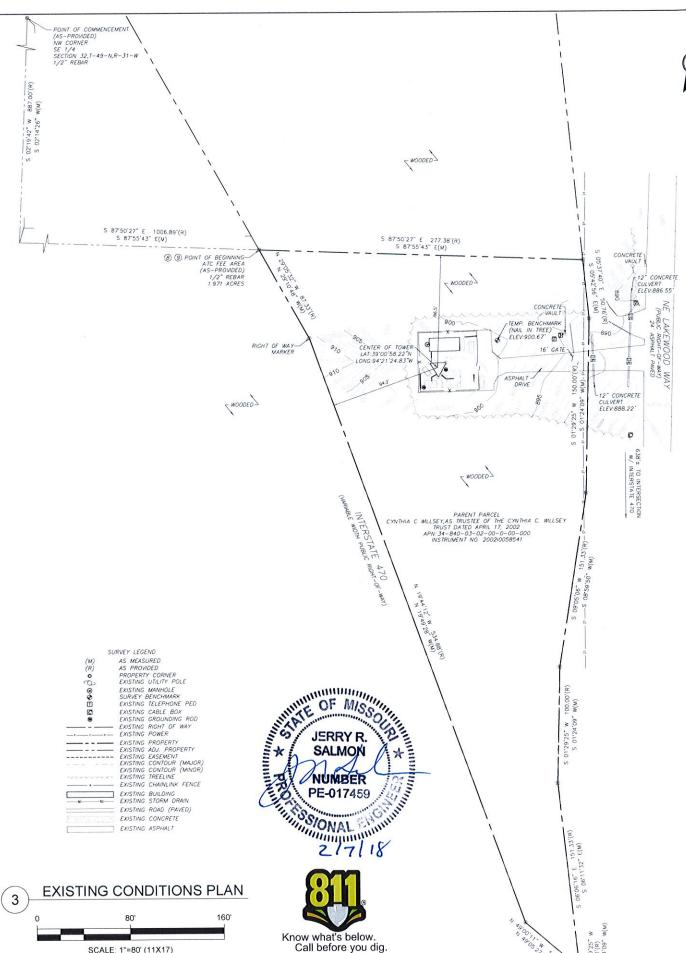














AMERICAN TOWER®

ATC TOWER SERVICES, INC.

3500 REGENCY PARKWAY SUITE 100 CARY, NC 27518 PHONE: (919) 468-0112 FAX: (919) 466-5415

THESE DRAWINGS AND/OR THE ACCOMPANYING
SPECIFICATION AS INSTRUMENTS OR SERVICE ARE THE
EXCLUSIVE PROPERTY OF AMERICAN TOWER THEIR USE AND
PUBLICATION SHALL BE RESTRICTED TO THE ORIGINAL SITE
FOR WHICH THEY ARE PREPARED ANY USE OR DISCLOSURE
OTHER THAN THAT WHICH RELATES TO AMERICAN TOWER OR
THE SPECIFIED CARRIER IS STRICTLY PROHIBITED. TITLE TO
THESE DOCUMENTS SHALL REMAIN THE PROPERTY OF
AMERICAN TOWER WHETHER OR NOT THE PROJECT IS
EXECUTED. NEITHER THE ARCHITECT NOR THE ENGINEER WILL
BE PROVIDING ON-SITE CONSTRUCTION REVIEW OF THIS
PROJECT CONTRACTOR(S) MUST VERIFY ALL DIMENSIONS AND
ADVISE AMERICAN TOWER OF ANY DISCREPANCIES. ANY
PRIOR ISSUANCE OF THIS DRAWING IS SUPERSECED BY THE
LATEST VERSION ON FILE WITH AMERICAN TOWER

REV.	DESCRIPTION	BY	DATE
6	PRELIM	JR	08/22/16
\wedge			

ATC SITE NUMBER:

306045

ATC SITE NAME:

BOWLIN ROAD

SITE ADDRESS: 5740 NE LAKEWOOD WAY LEES SUMMIT, MISSOURI 64064-1244

TO AMERICAN TOWER CORPORATION AND FIDELITY NATIONAL TITLE INSURANCE COMPANY: CERTIFY THAT ALL PARTS OF THIS SURVEY AND DRAWING HAVE BEEN COMPLETED IN ACCORDANCE WITH THE CURRENT REQUIREMENTS OF THE STANDARDS OF PRACTICE FOR SURVEYING IN THE STATE OF MISSOURI THE BEST OF MY KNOWLEDGE. INFORMATION, AND BELIEF. THE FIELD WORK WAS COMPLETED ON 08/09/16

DATE OF PLAT OR MAP: 08/22/16

ERRY R. SALMON

MISSOURI LICENSE NO. PE 017459



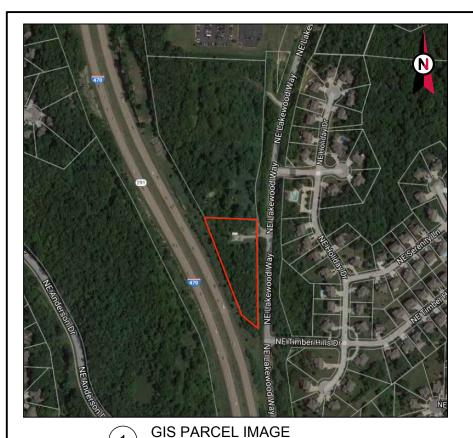
SMW Engineering Group, Inc. 158 Business Center Drive Birmingham, Alabama 35244 Ph: 205-252-6985

DRAWN BY: APPROVED BY: JRS 08/22/16 DATE DRAWN: 306045 ATC JOB NO:

AS-BUILT PLAN

SHEET NUMBER: V-102 SHEET 2 OF 2

REVISION:



EXISTING PROPERTY LINE

-- EXISTING ADJACENT PROPERTY LINE

--- EXISTING 300' SETBACK EXISTING CHAIN LINK FENCE

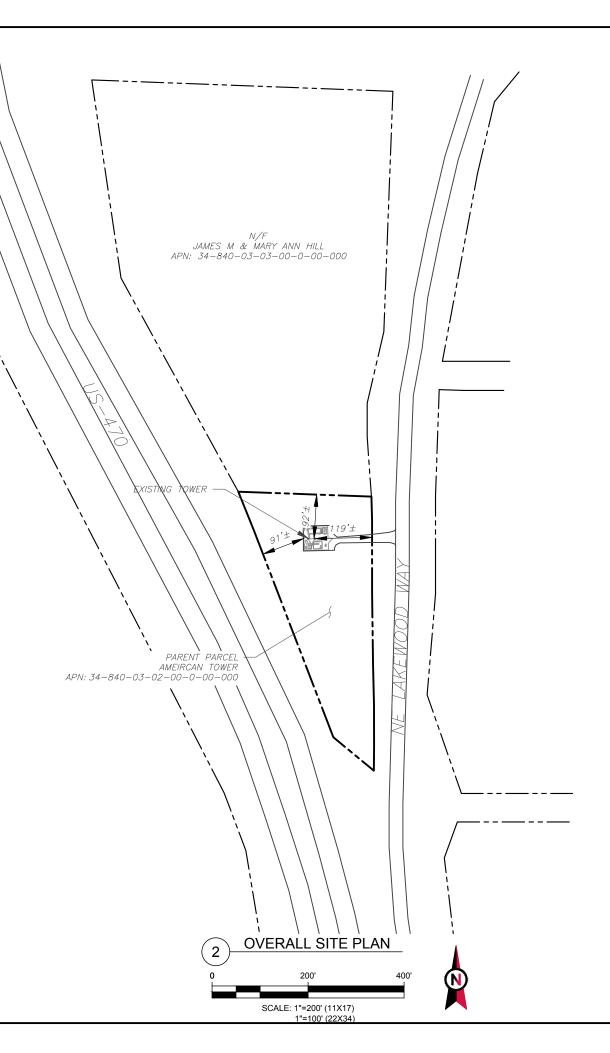
EXISTING METAL FENCE EXISTING ROAD (PAVED)

EXISTING BUILDING

EXISTING CONCRETE

- NOTES:

 1. THIS SET OF DRAWINGS IS INTENDED TO DEPICT EXISTING SITE CONDITIONS ONLY. THE PROJECT WILL NOT RESULT IN ANY PROPOSED WORK.
- 2. BOUNDARY INFORMATION OBTAINED FROM: DATA TREE ONLINE GIS





ATC TOWER SERVICES 3500 REGENCY PARKWAY

SUITE 100 CARY, NC 27518 PHONE: (919) 468-0112 COA: 2006031326

THESE DRAWINGS AND/OR THE ACCOMPANYING SPECIFICATION AS INSTRUMENTS OR SERVICE ARE THE EXCLUSIVE PROPERTY OF AMERICAN TOWER. THEIR USE AND PUBLICATION SHALL BE RESTRICTED TO THE ORIGINAL SITE FOR WHICH THEY ARE PREPARED. ANY USE OR DISCLOSURE OTHER THAN THAT WHICH RELATES TO AMERICAN TOWER OR THE SPECIFIED CARRIER IS STRICTLY PROHIBITED. TITLE TO THESE DOCUMENTS SHALL REMAIN THE PROPERTY OF AMERICAN TOWER WHETHER OR NOT THE PROJECT IS EXECUTED. NEITHER THE ARCHITECT NOR THE ENGINEER WILL BE PROVIDING ON-SITE CONSTRUCTION REVIEW OF THIS PROJECT. CONTRACTOR(S) MUST VERIEY ALL DIMENSIONS AND ADVISE AMERICAN TOWER OF ANY DISCREPANCIES. ANY PRIOR ISSUANCE OF THIS DRAWING IS SUPERSEDED BY THE LATEST VERSION ON FILE WITH AMERICAN TOWER.

1/10/18

ATC SITE NUMBER:

306045

ATC SITE NAME:

BOWLIN ROAD

SITE ADDRESS: 5740 NE LAKEWOOD WAY LEES SUMMIT, MO 64064

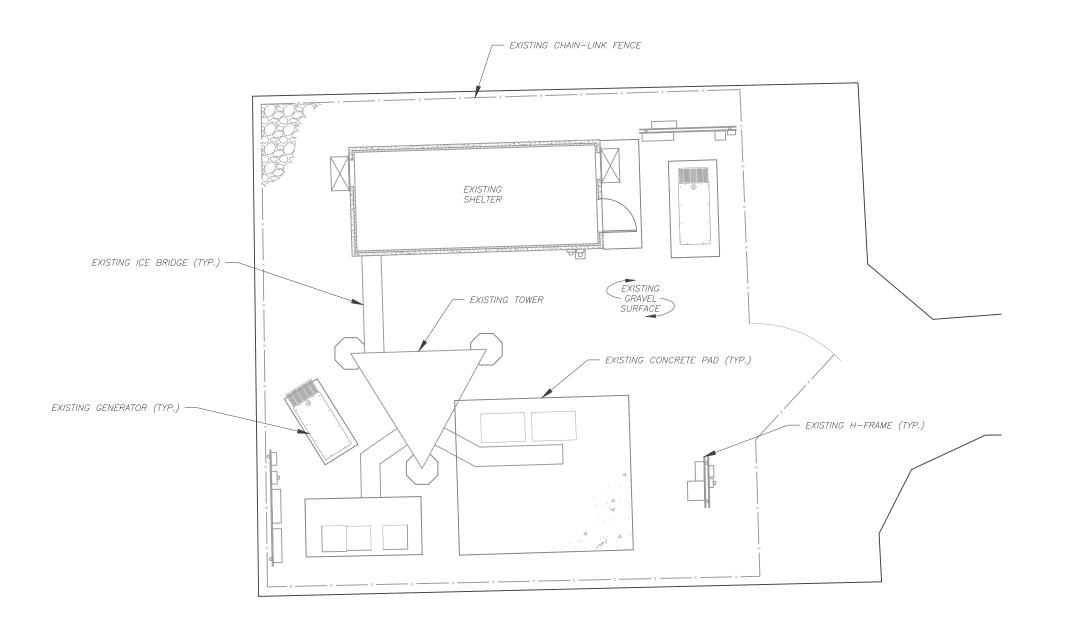
RAWN BY:	KL
PPROVED BY:	KRF
ATE DRAWN:	01/10/18
TC JOB NO:	12359956

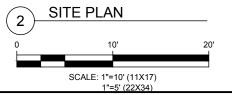
OVERALL SITE PLAN

SHEET NUMBER:

REVISION:

C-101









ATC TOWER SERVICES 3500 REGENCY PARKWAY SUITE 100 CARY, NC 27518 PHONE: (919) 468-0112 COA: 2006031326

THESE DRAWINGS AND/OR THE ACCOMPANYING SPECIFICATION AS INSTRUMENTS OR SERVICE ARE THE EXCLUSIVE PROPERTY OF AMERICAN TOWER. THEIR USE AND PUBLICATION SHALL BE RESTRICTED TO THE ORIGINAL SITE FOR WHICH THEY ARE PREPARED. ANY USE OR DISCLOSURE OTHER THAN THAT WHICH RELATES TO AMERICAN TOWER OR THE SPECIFIED CARRIER IS STRICTLY PROHIBITED. TITLE TO THESE DOCUMENTS SHALL REMAIN THE PROPERTY OF AMERICAN TOWER WHETHER OR NOT THE PROJECT IS EXECUTED. NEITHER THE ARCHITECT NOR THE ENGINEER WILL BE PROVIDING ON-SITE CONSTRUCTION REVIEW OF THIS PROJECT. CONTRACTOR(S) MUST VERIFY ALL DIMENSIONS AND ADVISE AMERICAN TOWER OF ANY DISCREPANCIES. ANY PRIOR ISSUANCE OF THIS DRAWING IS SUPERSEDED BY THE LATEST VERSION ON FILE WITH AMERICAN TOWER.

REV.	DESCRIPTION	BY	DATE
\triangle_{-}	FOR CONSTRUCTION	KL	01/10/18
\wedge_{-}			
$\overline{\wedge}$			
$\overline{\wedge}$			
\square			
-			

ATC SITE NUMBER:

306045

ATC SITE NAME:

BOWLIN ROAD

SITE ADDRESS: 5740 NE LAKEWOOD WAY LEES SUMMIT, MO 64064

DRAWN BY:	KL
APPROVED BY:	KRF
DATE DRAWN:	01/10/18
ATC JOB NO:	12359956

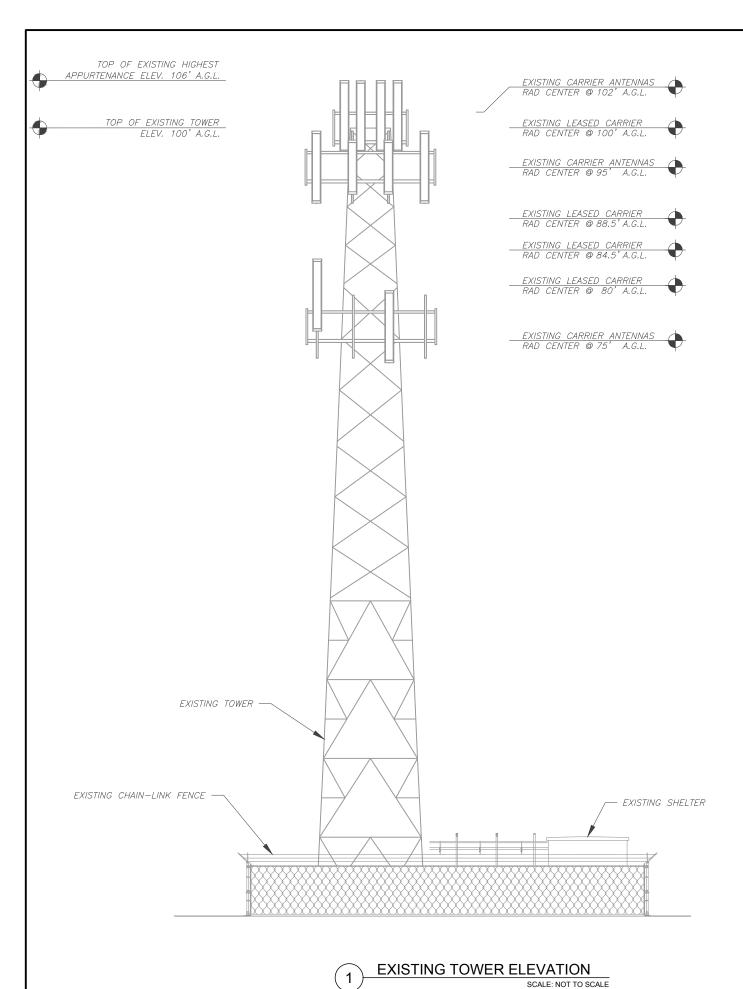
SITE PLAN


SHEET NUMBER:

REVISION:

C-102

0





EXISTING TOWER PHOTO
SCALE: NOT TO SCALE



ATC TOWER SERVICES 3500 REGENCY PARKWAY SUITE 100 CARY, NC 27518 PHONE: (919) 468-0112 COA: 2006031326

THESE DRAWINGS AND/OR THE ACCOMPANYING SPECIFICATION AS INSTRUMENTS OR SERVICE ARE THE EXCLUSIVE PROPERTY OF AMERICAN TOWER. THEIR USE AND PUBLICATION SHALL BE RESTRICTED TO THE ORIGINAL SITE FOR WHICH THEY ARE PREPARED. ANY USE OR DISCLOSURE OTHER THAN THAT WHICH RELATES TO AMERICAN TOWER OR THE SPECIFIED CARRIER IS STRICTLY PROHIBITED. TITLE TO THESE DOCUMENTS SHALL REMAIN THE PROPERTY OF AMERICAN TOWER WHETHER OR NOT THE PROJECT IS EXECUTED. NEITHER THE ARCHITECT NOR THE ENGINEER WILL BE PROVIDING ON-SITE CONSTRUCTION REVIEW OF THIS PROJECT. CONTRACTOR(S) MUST VERIEY ALL DIMENSIONS AND ADVISE AMERICAN TOWER OF ANY DISCREPANCIES. ANY PRIOR ISSUANCE OF THIS DRAWING IS SUPERSEDED BY THE LATEST VERSION ON FILE WITH AMERICAN TOWER.

REV.	DESCRIPTION	BY	DATE
<u> </u>	FOR CONSTRUCTION	KL	01/10/18
$\overline{\wedge}$			
$\overline{\wedge}$			
$\overline{\wedge}$			
\square			

ATC SITE NUMBER:

306045

ATC SITE NAME:

BOWLIN ROAD

SITE ADDRESS: 5740 NE LAKEWOOD WAY LEES SUMMIT, MO 64064

DRAWN BY:	KL
APPROVED BY:	KRF
DATE DRAWN:	01/10/18
ATC JOB NO:	12359956

TOWER ELEVATION

SHEET NUMBER:

REVISION:

C-201

0





Beyond this point: Radio frequency fields at this site may exceed FCC rules for human exposure.

For your safety, obey all posted signs and site guidelines for working in radio frequency environments.

In accordance with Federal Communications on rules on radio frequency emissions 47 CFR 1.1307(b)

NO TRESPASSING

ATC CAUTION AND NO TRESPASSING SIGN





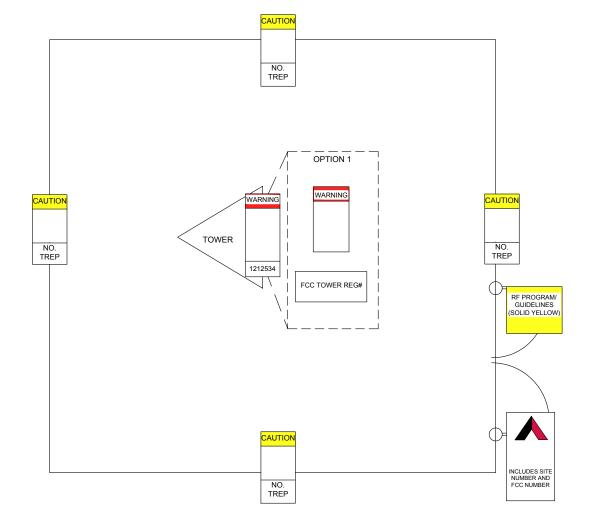
Beyond this point: Radio frequency fields at this site may exceed FCC rules for human exposure.

For your safety, obey all posted signs and site guidelines for working in radio frequency environments.

In accordance with Federal Communications sion rules on radio frequency emissions 47 CFR 1.1307(b)

ATC RF WARNING AND FCC NUMBER SIGN

A "NO TRESPASSING" SIGN MUST BE POSTED A MINIMUM OF EVERY 50'



FCC TOWER REGISTRATION

Posting of sign required by law

ATC STAND-ALONE FCC TOWER



EXISTING SIGNAGE PHOTO

THERE MUST BE AN ATC SIGN WITH SITE INFORMATION AND FCC REGISTRATION NUMBER AT BOTH THE ACCESS ROAD GATE (GATE OFF OF MAIN ROAD, IF APPLICABLE) AND COMPOUND FENCE (IF NO COMPOUND FENCE, THEN IN A CONSPICUOUS PLACE UPON DRIVE UP). IN ADDITION, PLEASE LOOK AT DIAGRAM FOR ALL ADDITIONAL SIGNS

OPTION 1 MAY BE USED TO POST TOWER REGISTRATION NUMBERS AT THE BASE OF THE TOWER IF A WARNING SIGN DOES NOT HAVE SPACE FOR THE TOWER REGISTRATION NUMBER.

IMPORTANT: FOR ANY ATC SIGN THAT DOES NOT MEET THE ATC SPECIFICATION FOR SIGNAGE (I.E., SHARPIE/PAINT PEN, WORN LABELS, ETC.), BRING IT INTO COMPLIANCE (RE-WRITE IF WORN) AND FLAG FOR REPLACEMENT ASAP WITH THE APPROPRIATE PERMANENT SIGN (YOU CAN ORDER THESE THROUGH THE WAREHOUSE)

ONLY LABELS PRINTED BY A ZEBRA LABEL PRINTER WILL BE ACCEPTED.

⚠ NOTICE ⚠

GUIDELINES FOR WORKING IN RADIOFREQUENCY ENVIRONMENTS

- All personnel should have electromagnetic energy (EME) awareness training.
- All personnel entering this site must be authorized.
- A Obey all posted signs.
- Assume all antennas are active.
- A Before working on antennas, notify owners and disable appropriate
- A Maintain minimum 3 feet clearance from all antennas.
- A Do not stop in front of antennas.
- A Never operate transmitters without shields during normal operation.
- A Do not operate base station antennas in equipment room.

ATC RF PROGRAM NOTICE SIGN



SITE NAME:

BOWLIN ROAD

SITE NUMBER: FCC REGISTRATION #:

NOT REQUIRED

306045

FOR LEASING INFORMATION:

FOR EMERGENCIES CALL:

877-282-7483 877-ATC-SITE

877-518-6937 877-51-TOWER

NO TRESPASSING

www.americantower.com

POSTING OF THIS SIGNAGE REQUIRED BY LAW

ATC SITE SIGN

REPLACEMENT OF SIGNAGE:

AS SIGNAGE BECOMES STOLEN DAMAGED, BRITTLE OR FADED, IT. SHOULD BE REPLACED WITH SIGNAGE PER THIS SPECIFICATION. ANY ACQUIRED SITE SHOULD HAVE NEW SIGNS POSTED WITHIN 60 DAYS UNLESS OTHERWISE SPECIFIED. ANY SITE SOLD SHOULD HAVE THE ATC SIGNS REMOVED WITHIN 30 DAYS UNLESS OTHERWISE SPECIFIED. ALL FCC OR REGULATORY SIGNAGE MUST BE INSTALLED OR REPLACED AS REQUIRED TO MEET OUR STANDARD. SIGNS SHOULD BE REPLACED ON NORMAL, QUARTERLY MAINTENANCE VISITS BY CONTRACTORS OR SITE MANAGERS, UNLESS OTHERWISE REQUIRED ON A CASE-BY-CASE BASIS

NOTE:

EXTERIOR SIGNS ARE NOT PROPOSED EXCEPT AS REQUIRED BY THE FCC. ALL EXISTING SIGNAGE AND ANY FUTURE SIGNAGE WILL BE COMPLIANT WITH STATUTE 164-43 4 NO HIGH-VOLTAGE SIGNAGE IS NECESSARY NO HIGH-VOLTAGE FOUIPMENT PRESENT



ATC TOWER SERVICES 3500 REGENCY PARKWAY SUITE 100 **CARY, NC 27518** PHONE: (919) 468-0112 COA: 2006031326

THESE DRAWINGS AND/OR THE ACCOMPANYING THESE DRAWINGS AND/OR THE ACCOMPANYING SPECIFICATION AS INSTRUMENTS OR SERVICE ARE THE EXCLUSIVE PROPERTY OF AMERICAN TOWER. THEIR USE AND PUBLICATION SHALL BE RESTRICTED TO THE ORIGINAL SITE FOR WHICH THEY ARE PREPARED. ANY USE OR DISCLOSURE OTHER THAN THAT WHICH RELATES TO AMERICAN TOWER OR THE SPECIFIED CARRIER IS STRICTLY PROPIBITED. TITLE TO THESE DOCUMENTS SHALL REMAIN THE PROPERTY OF AMERICAN TOWER WHETHER DRAW OF NOT THE PROJECT IS STRICTLY PROTICED THE SECOND THE SECOND THE PROJECT IS MALE REMAIN THE PROPERTY OF THE SECOND THE PROJECT IS STRICTLY PROPIBLE SECOND THE PROJECT IS STRICTLY AND THE SECOND THE SECOND THE PROJECT IS STRICTLY AND THE SECOND T AMERICAN TOWER WHE HER OR NOT THE PROJECT IS EXECUTED. NEITHER THE ARCHITECT NOR THE ENGINEER WILL BE PROVIDING ON-SITE CONSTRUCTION REVIEW OF THIS PROJECT. CONTRACTORS) MUST VERIEY ALL DIMENSIONS AND ADVISE AMERICAN TOWER OF ANY DISCREPANCIES. ANY PRIOF ISSUANCE OF THIS DRAWING IS SUPERSEDED BY THE LATEST VERSION ON FILE WITH AMERICAN TOWER.

REV.	DESCRIPTION	BY	DATE
\triangle _	FOR CONSTRUCTION	KL	01/10/18
\wedge			
$\overline{\wedge}$			
$\overline{\wedge}$			
$\overline{\wedge}$			

ATC SITE NUMBER:

306045

ATC SITE NAME:

BOWLIN ROAD

SITE ADDRESS: 5740 NE LAKEWOOD WAY LEES SUMMIT. MO 64064

DRAWN BY: KL APPROVED BY: KRF DATE DRAWN: 01/10/18 ATC JOB NO: 12359956

SIGNAGE

SHEET NUMBER:

REVISION

C-501

0