

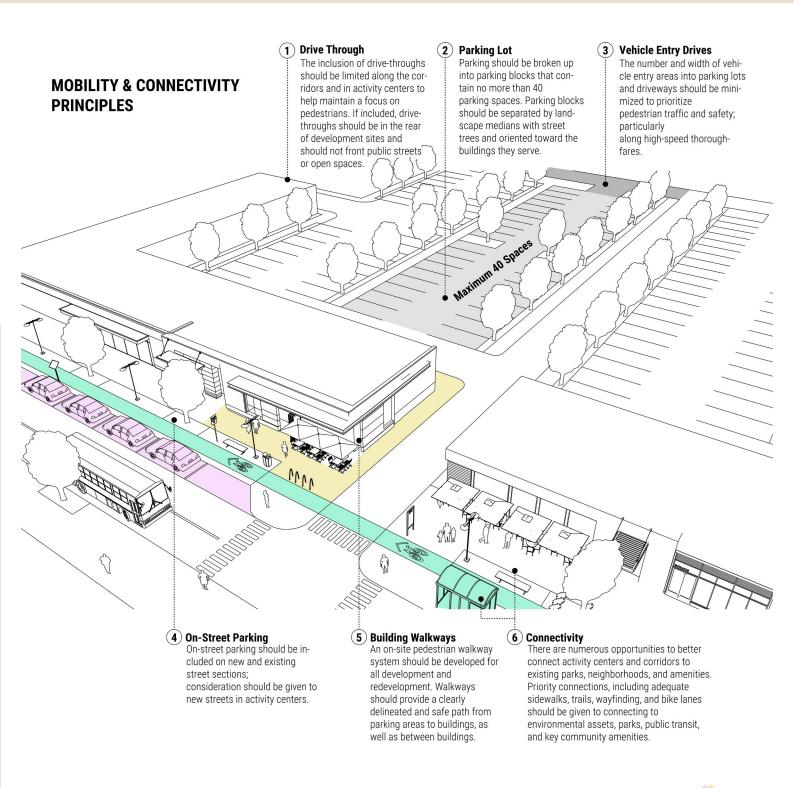




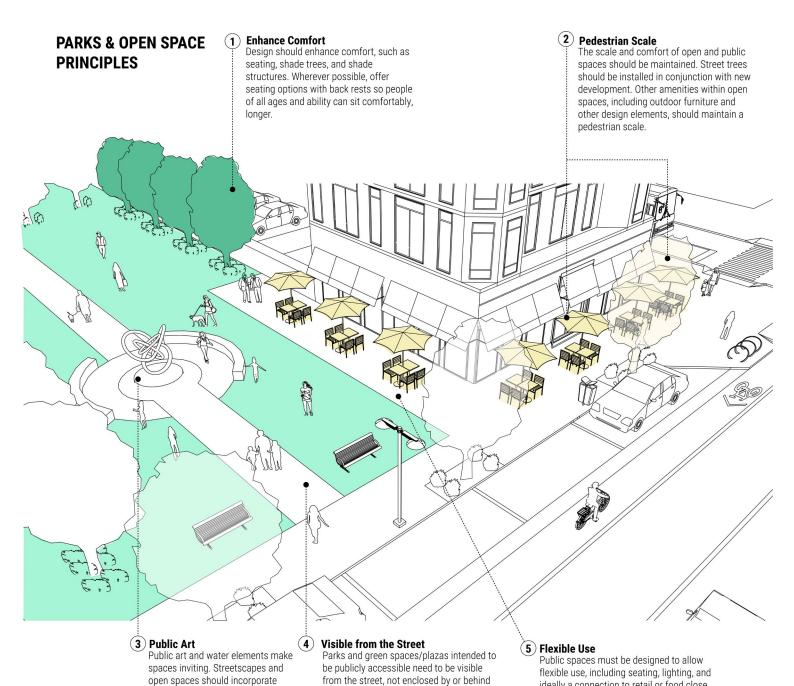


## **DESIGN PRINCIPLES**

Community design principles provide guidance for the future development and redevelopment of Lee's Summit's Activity Centers and corridors. While the principles are not prescriptive, they do provide overarching guidance for new streets, open spaces, and buildings. They serve as the basis for the review of development applications, revisions to, or the development of, future regulatory guidance, and as a signal to the community regarding the character and quality of development that is expected.



Ignite Comprehensive Plan 111





public art, including state-of-the-art

informal interaction, and draws the creativity of the local arts community

interactive digital public art that

engages passersby, promotes

into the corridor.

buildings.

ideally a connection to retail or food close

by. Incorporate programmable space in

parks, with flexibility to provide 4-season

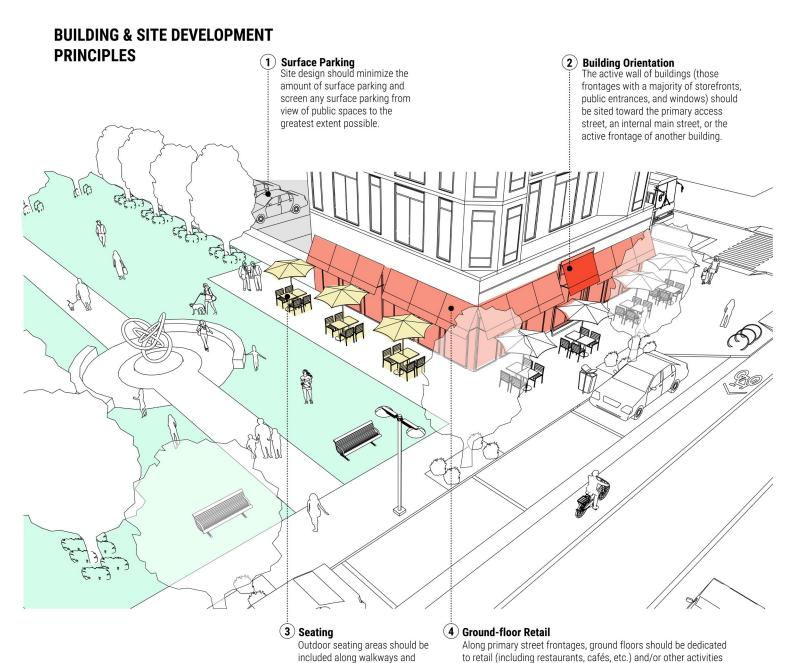
experiences.

1.0 OVERVIEW

PLAN FRAMEWORK

3.0 ELEMENT CONTEXT

4.0
IMPLEMENTATION



adjacent to restaurant/retail

buildings. A cluster of buildings

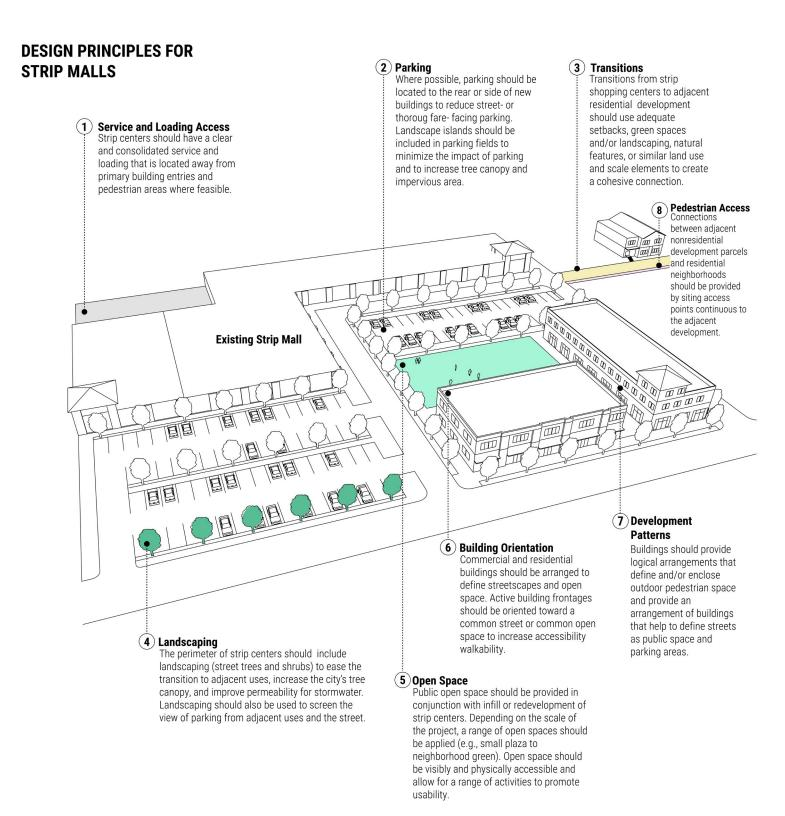
may include a pedestrian plaza

or delineated outdoor pedestrian

that animate the public realm including arts, culture (including museum), entertainment and civic uses such as a library or other community-serving activities that animate streets and public spaces. Ground floor uses that spill out into the public realm (e.g.,

spaces. Ground floor uses that spill out into the public realm (e restaurants, cafés) should front actively used public spaces.

Ignite Comprehensive Plan 113 IGNITE



## **Open Space Connection and Protection**

Develop around central organizing principle of protecting open space to produce an interconnected network of conservation lands throughout the community. For individual properties, preserving tree cover and high-quality natural resources and open space is always preferred over replacing it with new.

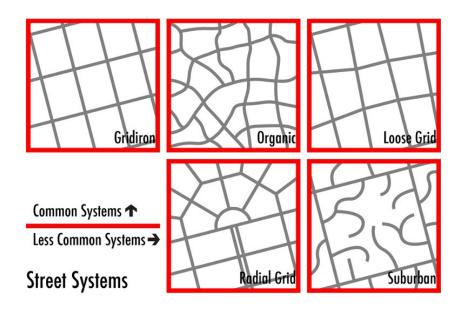


## **Grid Street Network**

New streets will have a grid system that allow for the creation of walkable neighborhoods with a mix of uses. This means that new development will follow the walkable "neighborhood model" of development-like historic neighborhoods of Lee's Summit.

Grid street networks are not just better for walking, biking, and livability, but also offer far greater vehicle capacity and connections. Because it makes turns easier, a grid street network greatly reduces the need for complicated, multiphase traffic signals. A network of small interconnected streets has more traffic capacity than the same street area arranged in a sparse hierarchy of large streets. This superior capacity is unrelated to the reduction in travel demand or shortening of travel distances.

A grid street network also cuts the cost of infrastructure and services needed to serve development making development more affordable.



Lee's Summit, Missouri