# Colbern Ridge



PL2023-056-Rezoning and Conceptual Site Plan

Lee's Summit Planning Commission– May 11, 2023

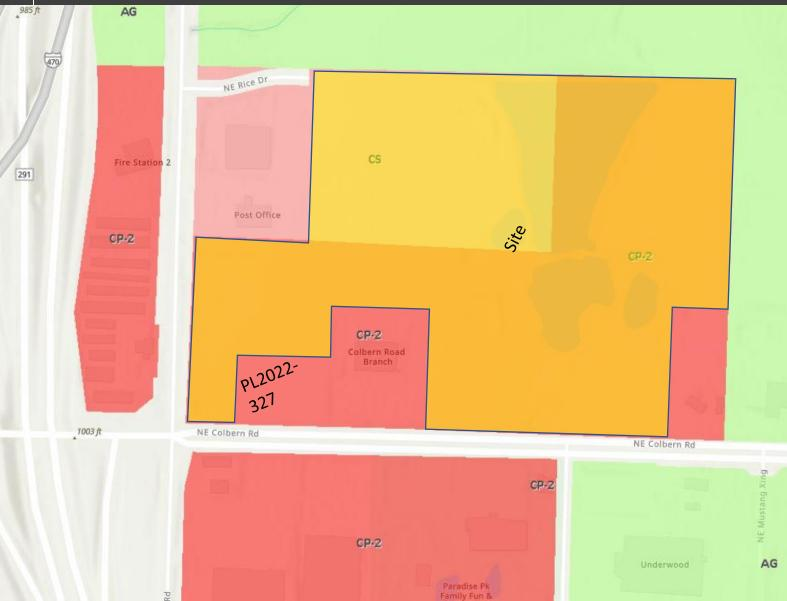


### Project Location

900 NE Colbern Road Lee's Summit, MO

Approximately 36.94 acres generally located at the Northeast corner of NE Colbern Road and NE Rice Road.

## Zoning Map



Current Zoning	CP-2 & CS
Proposed Zoning	ΡΜΙΧ
Setback for zoning districts:	
CP-2	ΡΜΙΧ

Front Yard	15	15
Rear Yard	20	20
Side Yard	10	10

## Comprehensive Plan

#### 2021 IGNITE COMP PLAN





## Concept Plan



#### Heartland Market C-Store



## Senior Facility



#### Townhomes



1) EXTERIOR ELEVATION BUILDING TYPE 'A' - FRONT & REAR ELEVATIONS



2 EXTERIOR ELEVATION BUILDING TYPE 'A' - LEFT & RIGHT ELEVATIONS

"NOTE: ALL MATERIALS LISTED ABOVE INTERCHANGEABLE BASED ON MARKET AVAILABILITY AT TIME OF CONSTRUCTION"

• 6 METAL ROOF - B CEMENTITIOUS STUCCO

-3 WOOD-LOOK PANEL 

- 2 LAP SIDING

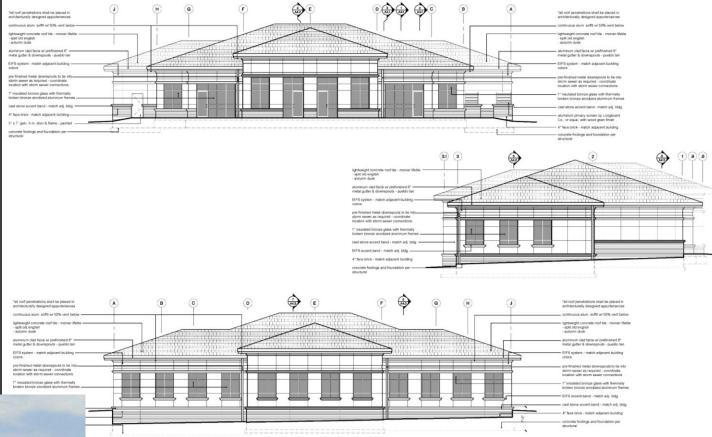


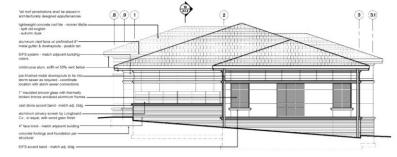
ELEVATION MATERIAL LEGEND

SPLIT-FACE BLOCK
(COLOR TO MATCH BUILDING STONE
MASONRY VENEER)

### Apartment Buildings

### Medical Office Buildings







#### Community Meeting Summary: April 18, 1725 NE Rice Road

#### **Attendees**

None

#### <u>Comments</u>

None

