

PL2023-057-Preliminary Development Plan

Lee's Summit Planning Commission— May 11, 2023

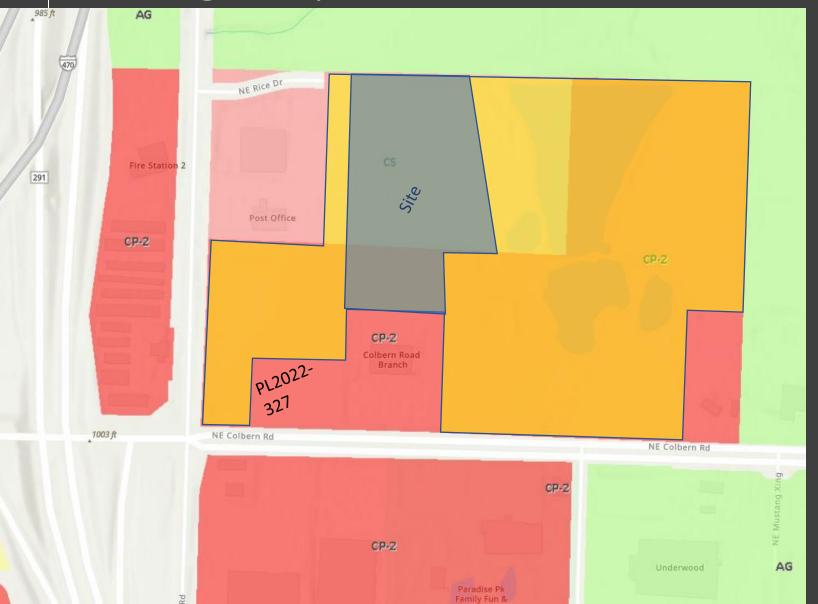


Project Location

900 NE Colbern Road Lee's Summit, MO

Approximately 17.63 acres generally located at the Northeast corner of NE Colbern Road and NE Rice Road.

Zoning Map



Current Zoning CP-2 & CS
Proposed Zoning PMIX

Setback for zoning districts:

10

Side Yard


CP-2 PMIX
Front Yard 15 15
Rear Yard 20 20

10

Comprehensive Plan

2021 IGNITE COMP PLAN





Site Plan

Site Impervious Area

Lot 4 Area10.62 acres (462,581.52 sq. ft.) Tract A Area7.01 acres (305,509.05 sq. ft.) Total Area17.63 acres (768,090.57 sq. ft.)

Commercial Office Site

768,090.57 sq. ft. Site Area 101,280 sq. ft. Building Parking 99,268 sq. ft

Impervious Area 200,548 sq. ft (26% of Site)

Floor-Area-Ratio 13.18%

Phase 1 Unit Mix

Memory Care Facility

32 Studio Units @ 348 GSF

Total of 32 Memory Care Units

Independent Living 10 Two Bedroom Units @ 1,016 GSF

Total of 30 Independent Living Units

Assisted Living

18 Two Bedroom Units @ 901 GSF 41 One Bedroom Units @ 637 GSF 12 Studio Units @ 542 GSF 7 Studio Units @ 467 GSF

Total of 78 Assisted Living Units

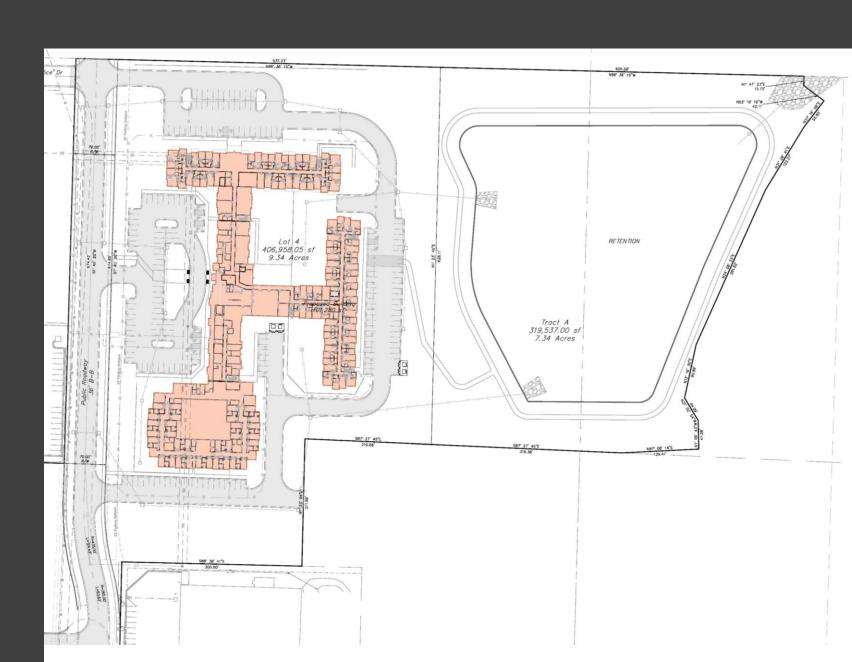
PHASE 1 TOTAL BUILDING = 140 UNITS PHASE 1 TOTAL BUILDING = 155,577 GSF

Phase 2 Unit Mix Independent Living

16 Two Bedroom Corner Units @ 1,180 GSF 8 Two Bedroom Units @ 1,016 GSF 56 One Bedroom Units @ 689 GSF

PHASE 2 TOTAL BUILDING OF 80 UNITS PHASE 2 TOTAL BUILDING = 116,606 GSF

Parking: 214 Standard (ADA Accessible)















Community Meeting Summary: April 18, 1725 NE Rice Road

Attendees

None

Comments

None

