
FY24 Capital Improvement Plan









Facilities







Bridges
Signals



IGNITE

Parks & Recreation

February 2023

Public Works Committee Meeting



<u>Agenda – FY24 Capital Improvement Plan (CIP) Preparation</u>

- ❖ Recap the November 2022 PWC CIP Kickoff Presentation
- ❖ Capital Improvement Plan Purpose & Processes
 - Engagement Opportunities (Public and Political)
 - Approval
 - Implementation
- ❖ Project & Program Funding
- Project Considerations & Discussion
 - ❖ Public Commitments, Funding Obligations, Etc.
 - ❖ Strategic Plan Alignment (Critical Success Factors)
 - Comprehensive Planning (Long-Range Plans)
 - ❖ Priority Factors (Safety, Capacity, Economic Development, Level of Service, Life Cycle, Impact, Etc.)
 - ❖Short List of Higher Priority Unfunded Projects & Programs
 - Process/Project Sequencing
- **❖**Next Steps



Capital Improvement Plan (CIP) Overview

❖What is the CIP?

- Planning Document
- ❖5-Year Fiscally Constrained Capital Improvements
- Roads, Water, Sewer, Buildings/Facilities, Parks, IT Networks, Etc.
- ❖ Local Practice: Projects greater than \$75,000 (Administrative Approval Limit Policy)

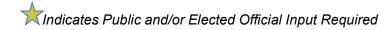
State Statutory Definition: (RSMo 447.700)

"Public capital improvements", capital improvements or facilities <u>owned by a governmental agency</u> and which such agency has authority to acquire, pay the costs of, maintain, relocate or operate, or to contract with other persons to have the same done, <u>including but not limited to</u>, highways, roads, streets, electrical, gas, water and sewer facilities, railroad and other transportation facilities, and air and water pollution control and solid waste disposal facilities.



Capital Improvement Plan (CIP) Overview

- ❖What is the Annual CIP Review & Approval Process?
 - ★1. Introductory/Kick-Off Meeting with Public Works Committee
 - 2. Project, Program, Budget, Plan and Resource Exploration/Review (Staff)
 - ★3. CIP Discussion with Public Works Committee (Preliminary Guidance Provided to Staff)
 - 4. Initial Draft of CIP (Staff)
 - ★5. Present Draft CIP to Public Works Committee (Change Recommendations to Staff)
 - 6. Revise Draft of CIP (Staff)
 - ★7. Public Comment Period for CIP
 - ★8. Present Final Draft CIP to Public Works Committee (w/Public Comments)
 - 9. Create Proposed CIP for Adoption (Staff)
 - ★10. Planning Commission Public Hearing for CIP
 - 11. Adopted in Comprehensive Plan by Planning Commission
 - ★ 12. City Council Consideration of CIP Approval; 1st Year of CIP is in the City Budget
 - 13. CIP Implementation (Staff)



Capital Improvement Plan (CIP) Overview

❖ How are Projects and Programs in the CIP Developed?

Projects:

- *Identification
- **Prioritization
- ★**☆**Funding Opportunities
- **★**❖Sequencing
 - ❖Scheduling/Financing
- * Capital Improvement Plan
- **★**�Project Delivery

Programs:

- ❖ Life Cycle Analysis/Asset Plans
- ★ **!**Level of Service
 - ❖ Maintenance/Operations
 - Regulatory Compliance
- ★ Prioritization/Balance
 - **❖**Infrastructure Coordination
 - Hazard Mitigation
 - Preventative Maintenance
- **★ Capital Improvement Plan**
- ★ **Program Delivery**





CIP Project Identification

Project Identification Process



- Long-Range Infrastructure and Facility Master Plans Recommendations
- Projects and Programs Aligned with Strategic / Comprehensive Plan
- Required projects (Ballot Measures, Grant Awards and Executed Agreements)
 - Sales Tax & Bond Issue Election Public Commitments
 - Grant and Intergovernmental Agency Commitments
- "Highly Recommended" projects
 - Public Education / Feedback from Prior Sales Tax Elections and Bond Elections
 - Projects Currently Underway
- Discuss "Short List" of unfunded projects in waiting to build depth on the bench
 - Master Planned Project Priorities
 - Urgent Safety Related Projects
 - Emerging Needs
 - "High Interest" Public and Politically Requested Projects

Projects and Programs Aligned with Strategic / Comprehensive Plan

Blank = not part of project	○ = small impact	• = some impact
■ = moderate impact	● = moderate to significant impact	● = significant impact



Ignite! Strategic Plan



City of Lee's Summit

Strategic Plan Implementation Report

August 2020

Vision

A vibrant community ensuring the finest quality of life for generations

Mission

To enrich lives in our community through collaboration, creativity and commitment

Values

Stewardship Integrity Service Excellence

Critical Success Factors:



Strong Neighborhoods



Health Well-Being



City Services
Infrastructure



Cultural Recreational



Economic Development



Education Collaboration



Community Engagement



Ignite! Comprehensive Plan



Plan Elements

Development Guide

Dashboard

Documents

Fuel Our Future Plan Elements

To continue to ignite "a vibrant community ensuring the finest quality of life for all generations" over the next 20 years, the Lee's Summit community created plans around seven essential elements of a successful community.



Quality of Life

Health | Safety | Arts / Culture / Preservation | Education | Parks & Rec



Strong Neighborhoods & Housing Choice

Housing



Resilient Economy
Economic Development



Multimodal Transportation

Streets | Transit | Sidewalks & Trails



Facilities & Infrastructure
City Services



Sustainable Environment Environment



Land Use & Community
Design

Land Use / Urban Design | Downtown | Community Appearance



Project Detail Sheet Example

- Identified as project need as part of:

 2016 TFMP as on of the Downtown Core Collectors
 - Parks Greenway Master Plan
 - Pavement Infrastructure Conditions Inspections
 - Stormwater Service Requests
- UNFUNDED for several years
 - Higher priority projects funded in 2017 CIP Sales
 - No funding for trail
 - Did not meet Stormwater CIP program criteria
 - No funded program for local road re-construction
- Funding Allocated in FY23 CIP
 - Local Road re-construction program created in 2021
 - Stormwater structural flooding verification in 2021
 - Additional Public Engagement
 - PWC and Council Prioritization
 - Highly Aligned with City's planning documents

Project Title: Olive and Orchard (Local Road reconstruction and Stormwater)

Type: Bridges, Streets & Signals

Activity # 945.32272, 945.32472, 945.31683

Project Description

This project will reconstruct Orchard from Olive to Douglas, reconstruct Olive from Orchard to Chipman, and install stormwater infrastructure in the area. Olive and Orchard are mapped as to bike/ped route in the City's Greenway Master Plan to provide a safe connection to Chipman Road at a signalized intersection. The streets will be rebuilt as improved urban streets with curb, gutter, sidewalks, enclosed stormwater systems, and pavement to accommodate mixed, local traffic.

Project Purpose

Provide bike/ped connections to Chipman Road Trail and Commerce Drive to the north at the signalized intersection; provide bike/ped connection to parks and schools in area; mitigate structural flooding; rehabilitate aging infrastructure; and provide neighborhood connectivity.

Estimated Schedule			
Design and Right of Way Acquisition	2022-23		
Construction	2024		

Funding Sources			
Transportation Sales Tax	\$1,350,000 (324)		
CIP Sales Tax Renewal	\$2,200,000 (322)		
Water Construction	\$ 743,000 (316) (FY23-24)		
Total Lifetime Budget	\$4,293,000		

Estimated Annual Operating and Maintenance \$15,500

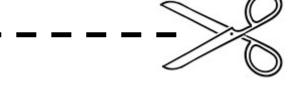
	Strategic Plan Elements					
Infrastructure Condition	Education Partners	Health& Well-being	Amenities	Community Engage	Economic Development	Neighborhoods
•	0	0	•	•	0	•

iGNITE Comp Plan Elements						
Quality of Life	Neighborhoods	Economic Development	Multi- modal	Infrastructure. Capacity	Sustain- able	Land Use & Design
•	•	0	•	•	•)



Prioritization Factors (Project Selection)

- ★ Bond Issuances (Public Commitments)
- Sales Tax Initiatives (Public Commitments)
- Grant Awards (Funding Commitments)
- Available Funds & Estimated Costs (Practical Affordability)
- Continuity (Linked Projects and/or Linked Programs)





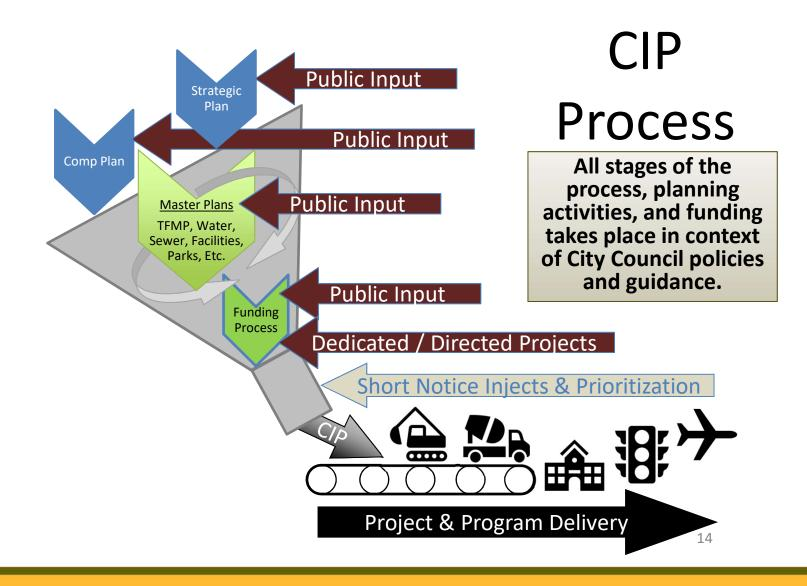
Prioritization Factors (Project Selection)

- Safety
- Mandates/Regulation
- Capacity
- Condition
- Fconomic Growth
- Livability
- Impact
- Urgency
- Hazard Mitigation
- Operation/Service
- Cost/Savings

- Strategic Plan Alignment
- Varied Significance/Importance
- Comprehensive Plan Support

Prioritized List Project/Program 3rd Street M-291 Hwy to Green Reconstruct 2/3-lane and Street US 50 Hwy to Jefferson Reconstruct 2/3-lane pibern Road - Blue Pkwy to Dougla: nprove to Urban 4/5-Lane Road ouglas Street - 2nd St to Chipman Reconstruct 2/3-lane Parking Structure endence Avenue - 5th St to Chipma Reconstruct 2/3-lane ryor Road - Longview to M-150 Hwy aprove to Urban 4/5-Lane Roa Trail Head Improvements herer Road - Sampson to Jefferson Interim 2-lane ard Road - Chipman to 2nd/Blue Pkwy Arterial, Collector & Local Curbs Sidewalk Construction rm Water Program - CMP Replacement Trail Head Improvements Streambank Stabilization* Structure Flooding Mitigations Street Lighting Street Lighting LEO Upgrades & Expansions







Adopted CIP 2023-2027

Demonstration of Committed Projects vs. Opportunity Projects

Capital Projects

Bridges, Streets, Signals Browning Street Extension - Browning to Hamblen Rd Chipman Road, Bent Tree Dr. to View High Dr.

Colbern Road - M350 to Douglas Street

Douglas Street - Chipman Road to 2nd Street

Independence Ave & Town Centre Blvd Intersect Imp

Main Street - Chipman Road to Commerce Drive

M291 North Interchange with US50

Pryor Road Widening Phase 1 - Hook to Longview

Pryor Road Widening Phase 2 - M150 to Hook

Residential Curb Replacements

Scherer Road Reconstruction - Ward Road to Jefferson Street

Sidewalk Improvements

Third Street Improvements - Jefferson St to Blue Parkway/US50

Third Street Improvements (east) - Green St to M-291

Ward Road & Persels Road Signal

Ward Road Phase 1 - NW O'Brien Road to Blue Parkway

Ward Road Phase 2- Chipman Road to NW O'Brien

Future CIP

Capital Projects Committed - Pending

Independence Ave – Chipman to 4th St Downtown Parking Garage

Facilities

Fire Station 4 Replacement Fire Station 5 Replacement Downtown Market Plaza*

Storm Water

CMP rehab / replacement

MARC / USACE Little Blue Watershed CIP Plan

Olive and Orchard (reconstruct streets & stormwater) Stormwater Infrastructure Improvements (2017)

Stormwater Utility Implementation Study

Projects Not Shown:

- Parks & Recreation
- Water/Sewer
- Airport

Example Fund Sources

- Bonds
- CIP Sales Taxes (2007/2017)
- Federal/State Grants
- Agreements (e.g. CID/LSR7)
- Excise Tax
 - Transportation Sales Tax



https://cityofls.net/public-works/infrastructure-capital-projects/capital-improvement-plan-cip https://cityofls.net/public-works/infrastructure-capital-projects/capital-projects-status

Adopted CIP 2023-2027

Capital Programs (PW)

Programs

Overlay & Microsurface FY23

Annual Curb and Gutter Replacement Program FY23

Residential Street Reconstruction Program FY23

Neighborhood Traffic Safety Program FY23

Bridge Rehab/ Maintenance FY23

Capital Project Planning FY23

Pavement Marking FY23

Crack Sealing FY23

Community Bus Service - ATA/OATS FY23

Capital Programs (WU & Facilities)

Programs

Equipment Replacement/Rehab

Program

Building Equipment Replacement Program (BERP)

- Bonds TIF/TDD/CID (Voted Requirement)
- CIP Sales Tax
 (Voted Commitment)
- CIP Sales Tax
 - (Added Commitment)
- Federal/State Grants (Specific Award)
- Federal/State Grants (Pending Award)
- Excise Tax
 - (Committee Recommended)
 - Transportation Sales Tax



CIP Sales Tax Projects (2017-2032)

Committed Projects - Pending Future CIP Programming

Capital Projects Committed in CIP Sales Tax, but not yet programmed into the CIP:

- Independence Ave.
- Downtown Parking Garage

No other Capital Projects Committed in other fund sources (e.g. Bonds)

1 – 5 years	6 – 10 years	11 – 15 years
Colbern Road Design	Colbern Rd (Douglas – M350)	Douglas St (Chipman – 2 nd)
Land Acquisition & Parking	Parking Garage	Independence
Stormwater Projects (25 of 28)	Scherer Road (Phase 1)	Scherer Road (Phase 2)
Pryor Road Design	Pryor Road (Phase 1)	Pryor Road (Phase 2)
3rd St.: US 50-Jefferson	3rd St.: Green – M291	
RIRCA trailheads -	Ward Road (Phase 1)	Ward Road (Phase 2)
Curb replacement	Curb replacement	MoDOT Partnerships
CMP replacement	CMP replacement	CMP Replacement
Street lighting	Sidewalk gaps	<mark>Sidewalk gaps</mark>
	/22 FY 23-FY27 CIP	′27 ····· FY32

<u>Unfunded Project & Program Priorities</u>

- Lakewood Way north of Bowlin Road (Proposed NTIB Project)
- Lakewood Way south of Bowlin Road (Proposed NTIB Project)
- Olive and Orchard Stormwater/Complete Streets (Funded CIP)
- Little Blue River MARC/USACE stormwater master plan (Funded CIP)
- Airport Hanger 2 (Proposed NTIB Project)
- Expand Transit Services (Add Fixed Routes)
- Traffic Signals (Newly Warranted; e.g. Chipman & Todd George)
- RR Spur Maintenance Program
- SE Douglas Street from Blue Pkwy to 4th Street (Proposed NTIB Project)
- Langsford Road (Access Management) (Proposed NTIB Project)
- Sampson Road Bridge Replacement (ARPA Grant Project)





<u>Unfunded Project & Program Priorities</u>

- SW Scherer Road (Sampson Road to M-291) (Proposed NTIB Project)
- Longview Blvd. (Longview Road to Scherer Road) (Proposed NTIB Project)
- Todd George Pkwy. (Colbern to Woods Chapel) (Proposed NTIB Project)
- Public Safety Operations Coordination Center (Proposed NTIB Project)
- Hamblen Road south of Bailey Road
- Guardrail Repair/Replacement Program
- Dam Related Bridge(s) Engineering and Repairs
- Persels Access Management (Jefferson to M291)
- Other Projects?
- Other Programs or Additional Program Funding?

*April 2023 No-Tax Increase Bond Issue (NTIB)



Implementation (Project Sequencing)

- Projects and Programs:
 - Council directed guidance (e.g. Sidewalk Gap Prioritization)
 - Funding Constraints/Funding Availability (e.g. Federal Funding Schedules)
 - Cash Flow
 - Staff Resources
 - Public Commitments and Building Master Plans (Project Continuum)
 - Project Impacts to Community & Project Alignment with Ignite!
 - 1. Public Safety Significance and Risk Mitigation
 - 2. Capacity/Operational Improvements
 - 3. Economic Development Impediments
 - 4. Demand, Quality of Life, Aesthetics, Etc.
 - Scope, Scale and Schedule (duration, complexity, delivery timeline, inflation, etc.)
- Planned Sequencing of Committed Projects or Proposed Changes?
- Other Parameters or Preferences?



Next Steps

- ❖ Annual License Tax Committee Meeting (Feb. 8th, 2023)
- ❖ PWC Meeting(s) & Public Comment Period for CIP (Mar./April)
- Planning Commission (PC) Public Hearing for CIP (May)
- ❖ PC Resolution Adopting the 2024-2028 CIP (May)
- CC Resolution Adopting the 2024-2028 CIP (June)
- CC FY24 Budget Approval (June)

George Binger, P.E.
City Engineer

Michael Park, P.E., PTOE Director of Public Works

Public.Works@Cityofls.net 816.969.1800



