


FY24 Capital Improvement Plan Kickoff





November 2022



Public Works Committee Meeting

Michael Park, PE, PTOE

Director of Public Works



FY24 CIP Overview

- Overview / Refresher of Capital Project Process
- Critical Success Factors
- ❖ Project Status and Funding Review for 2017 CIP Sales Tax
- Committed Projects
- Process / Prioritization
- Discussion

Capital Improvement Plan (CIP) Overview

❖ What is the CIP?

- ❖Planning Document
- ❖ 5-Year Fiscally Constrained Capital Improvements
- *Roads, Water, Sewer, Buildings, Parks, IT Networks, Etc.
- ❖ Local practice: Projects greater than \$75,000 (match Administrative Approval threshold)

State Statutory Definition: (RSMo 447.700)

"Public capital improvements", capital improvements or facilities <u>owned by a governmental agency</u> and which such agency has authority to acquire, pay the costs of, maintain, relocate or operate, or to contract with other persons to have the same done, <u>including but not limited to</u>, highways, roads, streets, electrical, gas, water and sewer facilities, railroad and other transportation facilities, and air and water pollution control and solid waste disposal facilities.



CIP Review and Approval Process

Project Selection Process

Required projects (Bond Issue election, Grant Related, Interagency Agreements)

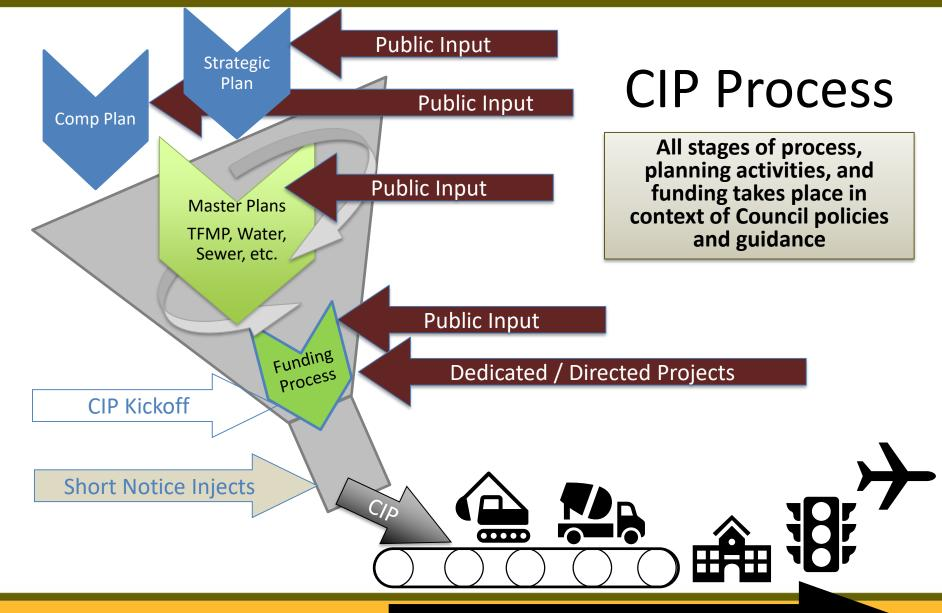
"Highly Recommended" projects

- Public Education / Comments for Sales Tax elections
- Projects Currently Underway
- Tiscuss short list of unfunded projects in waiting to build depth on the bench
- ❖ Link projects and programs with Strategic / Comprehensive Plan
- Annual Project Authorization Process
 - 5-year Plan Adopted in Comprehensive Plan by Planning Commission
 - City Council Adopts 5-year Plan by Resolution
 - Tunding for 1st Year of CIP is in authorized as part of the City Budget



Indicates Public and/or Elected Official Input Required





CIP Implementation Process

Projects:

- ★Develop Long Range Master Plans
- Projects Listed in Master Plans
- ★Identify Emerging Needs
- ★Prioritization
- Funding Identification
- ★Sequencing
- Scheduling/Financing
- ★ Capital Improvement Plan
- Project Delivery

Programs:

- ❖ Life Cycle Analysis/Asset Plans
- ★Level of Service
- Maintenance/Operations
- Regulatory Compliance
- ★Prioritization/Balance
- **❖**Infrastructure Coordination
- Hazard Mitigation
- Preventative Maintenance
- ★ Capital Improvement Plan
- Program Delivery



2017 CIP Sales Tax Prioritized List

						Pri	oritization	Factors					
Project/Program	Improvement Description	Urgency	Safety	Condition		System	Public	EcoDevo	Livability	Public	Maintenance	Cost	Cost
3rd Street M-291 Hwy to Green	Reconstruct 2/3-lane		0	0	Hazard	Capacity	Impact	0	•	Demand	Savings	Sharing	\$\$
,	*		0	0			•	0	•	0	0		+
3rd Street US 50 Hwy to Jefferson	Reconstruct 2/3-lane							-			U		\$\$
Colbern Road - Blue Pkwy to Douglas	Improve to Urban 4/5-Lane Road	•	•	•		•	•	•	•	•		•	\$\$\$\$
Douglas Street - 2nd St to Chipman	Reconstruct 2/3-lane			0			•	0	•	0	0		\$\$\$
Downtown Parking Garage	Parking Structure	0				•	•	•	0	•		•	\$\$\$
Independence Avenue - 5th St to Chipman	Reconstruct 2/3-lane		0	•			0		•				\$\$
Pryor Road - Longview to M-150 Hwy	Improve to Urban 4/5-Lane Road	0	0			•	•	•	•	•		•	\$\$\$\$
RIRC Trail Heads	Trail Head Improvements								0				\$
Scherer Road - Sampson to Jefferson	Interim 2-lane		•	•		0	0		0			0	\$\$\$\$
Ward Road - Chipman to 2nd/Blue Pkwy	Reconstruct 2/3-lane		•	•			0		•	0	0		\$\$
Curb Replacement Program	Arterial, Collector & Local Curbs	•		•						•	•		\$\$
Sidewalk Gap Program	Sidewalk Construction		•				0		•	•			\$\$
Storm Water Program - CMP Replacement	Trail Head Improvements	•		•						•	•		\$\$\$
Storm Water Program - Streambank Stabilization Projects*	Streambank Stabilization*	•		•		0					•		\$\$\$
Storm Water Program - Structure Flooding Projects	Structure Flooding Mitigations	•		•	•				0	•			\$\$\$
Street Light Program - Lakewood Way Lighting	Street Lighting		0						•	0			\$
Street Light Program - Shenandoah Dr. Lighting	Street Lighting		0						•	0			\$
Street Light Program - System Improvements	LED Upgrades & Expansions			0							•		\$
State Highway Improvements Cost Sharing Opportunity Fund	Misc.												\$\$\$
* Where conditions threaten public infrastructure											\$\$\$ - \$5M+0 \$1(\perp

^{*} Where conditions threaten public infrastructure.

2017 CIP Sales Tax: 124 Projects Pared down to 23 Projects

1 – 5 years	6 – 10 years	11 – 15 years
Colbern Road Design	Colbern Road	Douglas St
Land Acquisition & Parking	Parking Garage ———	Independence
Stormwater Projects	Scherer Road (Phase 1)	Scherer Road (Phase 2)
Pryor Road Design	Pryor Road (Phase 1)	Pryor Road (Phase 2)
3rd St.: US 50-Jefferson	3rd St.: Green – M291	
RIRCA trailheads	Ward Road (Phase 1)	Ward Road (Phase 2)
Curb replacement	Curb replacement	MoDOT Partnerships
CMP replacement	CMP replacement	CMP Replacement
Street lighting	Sidewalk gaps	<mark>Sidewalk gaps</mark>



Strategic Plan



City of Lee's Summit

Strategic Plan Implementation Report

August 2020

Vision

A vibrant community ensuring the finest quality of life for generations

Mission

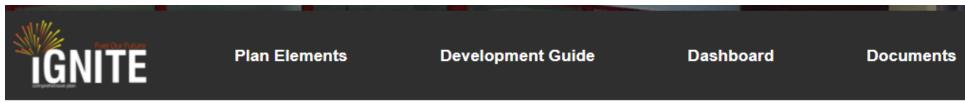
To enrich lives in our community through collaboration, creativity and commitment

Values

Stewardship
Integrity
Service Excellence



Comprehensive Plan



Fuel Our Future Plan Elements

To continue to ignite "a vibrant community ensuring the finest quality of life for all generations" over the next 20 years, the Lee's Summit community created plans around seven essential elements of a successful community.



Quality of Life

Health | Safety | Arts / Culture /

Preservation | Education | Parks & Rec



Strong Neighborhoods & Housing Choice
Housing



Resilient Economy
Economic Development



Multimodal Transportation Streets | Transit | Sidewalks & Trails



Facilities & Infrastructure
City Services



Sustainable Environment
Environment



Land Use & Community Design

Land Use / Urban Design | Downtown | Community Appearance



CIP in Context of Comp Plan

Show cip detail sheet

- Example projects/programs that support multiple comprehensive plan elements:
 - Transit Services
 - Facilities (Fire Stations)
 - Sidewalk Gap Program
 - Residential Street Reconstruction Program
 - Road Projects Mitigating Economic Development
 Barriers (Pryor Road, Colbern Road, Main Street)
 - Sewer/Water Extensions & Upsizings



Prioritization Factors / Funding Commitments

- Safety
- Mandates/Regulation
- Capacity
- Condition
- Economic Growth
- Livability
- Impact
- Urgency
- Cost/Savings







- Emerging Needs
- System Condition
- Infrastructure Growth



★ Priority Projects



New Project Example

- Identified as project need as part of:2016 TFMP as on of the Downtown Core Collectors
 - Parks Greenway Master Plan
 - Pavement Infrastructure Conditions Inspections
 - Stormwater Service Requests
- UNFUNDED for several years
 - Higher priority projects funded in 2017 CIP Sales Tax
 - No funding for trail
 - Did not meet Stormwater CIP program criteria
 - No funded program for local road re-construction
- Funding Allocated in FY23 CIP
 - Local Road re-construction program created in 2021
 - Stormwater structural flooding verification in 2021
 - Additional Public Engagement PWC and Council Prioritization

 - Highly Aligned with City's planning documents

Project Title: Olive and Orchard (Local Road reconstruction and Stormwater)

Activity # 945,32272, 945,32472, 945,31683 Type: Bridges, Streets & Signals

Project Description

This project will reconstruct Orchard from Olive to Douglas, reconstruct Olive from Orchard to Chipman, and install stormwater infrastructure in the area. Olive and Orchard are mapped as to bike/ped route in the City's Greenway Master Plan to provide a safe connection to Chipman Road at a signalized intersection. The streets will be rebuilt as improved urban streets with curb, gutter, sidewalks, enclosed stormwater systems, and pavement to accommodate mixed, local traffic.

Project Purpose

Provide bike/ped connections to Chipman Road Trail and Commerce Drive to the north at the signalized intersection; provide bike/ped connection to parks and schools in area; mitigate structural flooding; rehabilitate aging infrastructure; and provide neighborhood connectivity.

Estimated Schedule					
Design and Right of Way Acquisition	2022-23				
Construction	2024				

Funding Sources						
Transportation Sales Tax	\$1,350,000 (324)					
CIP Sales Tax Renewal	\$2,200,000 (322)					
Water Construction	\$ 743,000 (316) (FY23-24)					
Total Lifetime Budget	\$4,293,000					

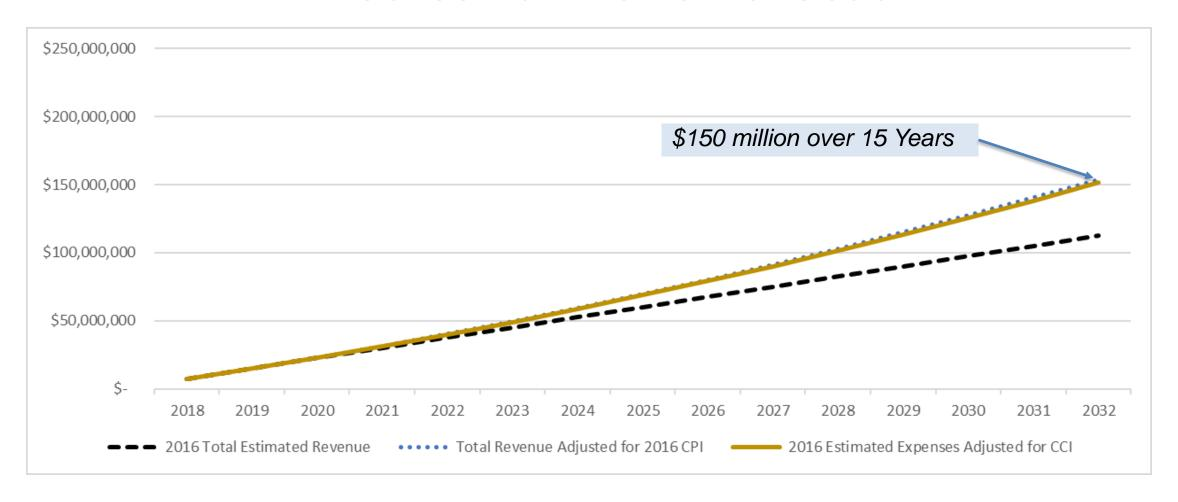
Estimated Annual Operating and Maintenance \$15,500

	Strategic Plan Elements								
Infrastructure Condition	Education Partners	Health& Amenities		Community Engage	Economic Development	Neighborhoods			
•	0	0	•	•	0	•			

iGNITE Comp Plan Elements								
Quality of Life	Neighborhoods	ighborhoods Economic Multi- Development modal		Infrastructure. Capacity	Sustain- able	Land Use & Design		
•	•	0	•	•	•	•		

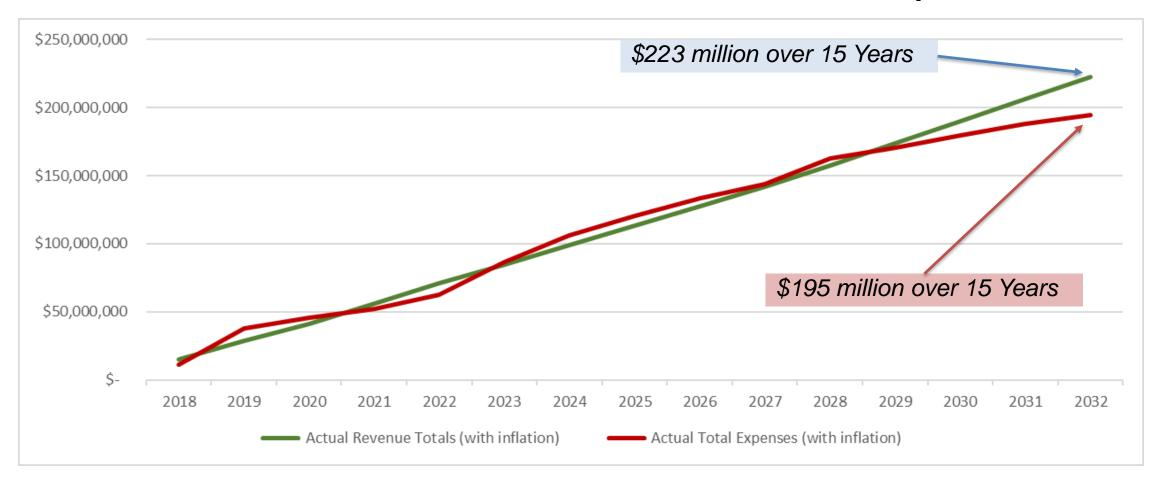


CIP Sales Tax 2016 Forecast



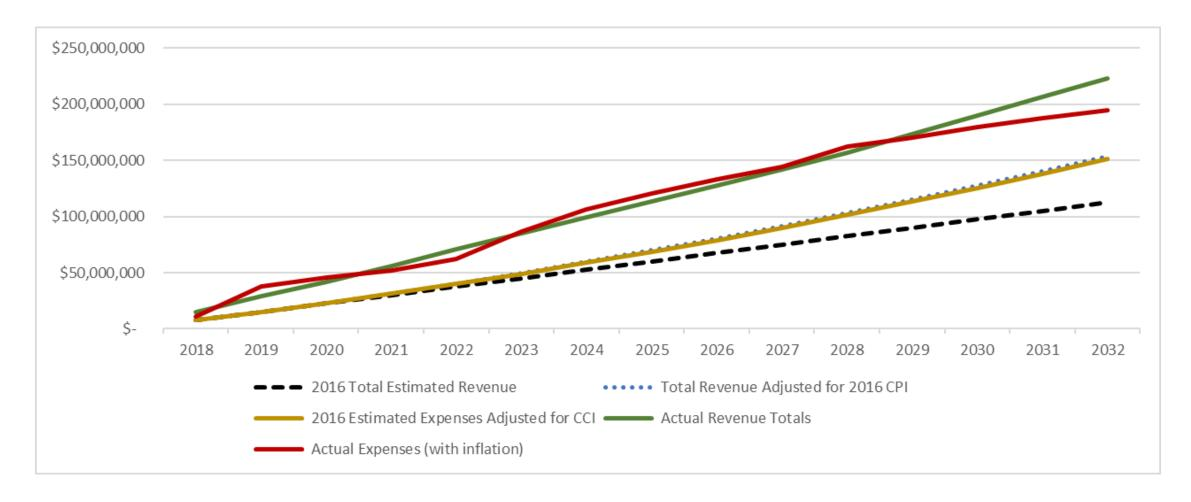


CIP Sales Tax Actual Revenues & Expenses



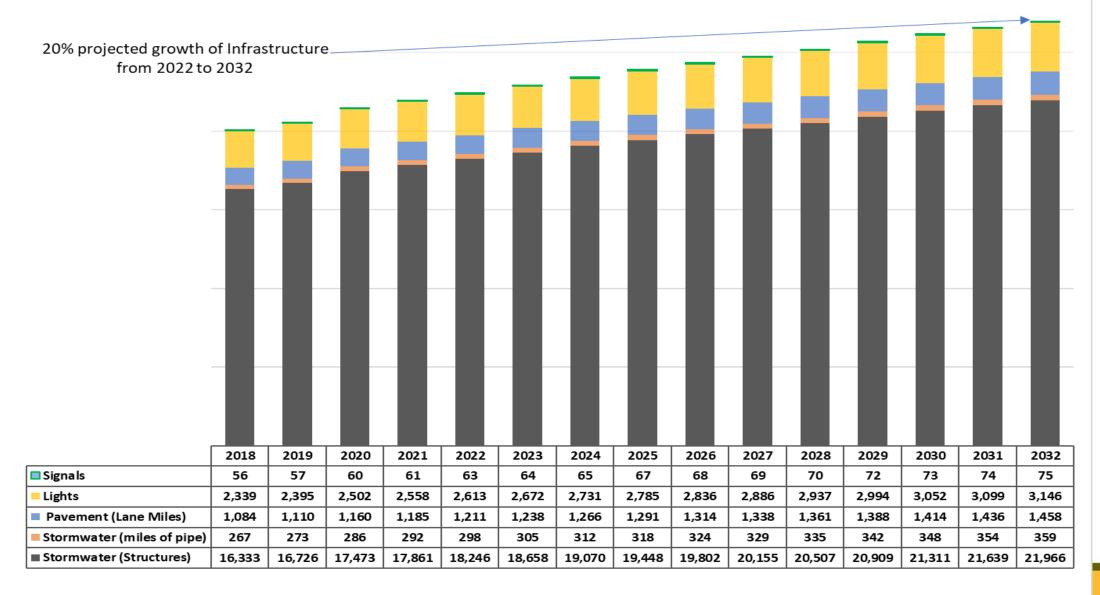


CIP Sales Tax Actual Revenues & Expenses





PROJECTED ROADWAY AN STORMWATER INFRASTRUCTURE ASSETS FROM 2022 TO 2032



Value of Long-term Commitments

- Todd George/Scruggs
 - 1968 Study
 - ROW dedicated with new plats/developments
 - Constructed 1992-2007
- Ward Road (1997-2016 phases)
- M-291 South Corridor
 - Jefferson, Scherer, Decker, Interchange
- Plans for future infrastructure growth



Unfunded Project Examples, December 2021

- Lakewood Way north of Bowlin Road
- Lakewood Way south of Bowlin Road
- Olive and Orchard Stormwater/Complete Streets
- Little Blue River MARC/USACE stormwater master plan
- Airport Hanger 2
- Expanded Fixed Route Transit Services
- Traffic Signals (Newly Warranted Locations)
- SE Douglas Street from Blue Parkway to 4th Street
- SW Scherer Road Phase 1 (Ward Road to M-291)
- Traffic Operations Center (Co-Located with Emergency Operations Center)



Next Steps

- ❖ Annual License Tax Committee Meeting (December 2022)
- ❖PWC Meeting(s) for 2024-2028 CIP
- ❖ Planning Commission (PC) Public Hearing for 2024-2028 CIP
- ❖PC Resolution Adopting the 2024-2028 CIP
- City Council Resolution Adopting the 2024-2028 CIP
- City Council FY24 Budget Approval