

Dawn Bell Project Manager City of Lee's Summit Development Center 220 SE Green Street Lee's Summit, MO 64063 Phone: 816.969.1242 Via: Email August 16, 2021

Email: Dawn.Bell@cityofls.net

RE: Streets of West Pryor – Lot 12 City Planning Commission Meeting

Pryor and I-470 Lee's Summit, MO

Dear Dawn:

The following is provided for use during the City Planning Commission meeting to be held on Thursday August 25, 2022 at 5pm. Included are the following:

Current Site Plan
 Current Landscape Plan
 Crack Shack & Via 313 Building Elevations
 Page 2
 Page 3
 Page 4-12

Thank you for your assistance. If you have any questions, please contact me.

Sincerely,

Drew Larkins Monarch Acquisitions, LLC

CC: Matt Pennington

Streets of West Pryor, LLC

Dave Olson

Monarch Acquisitions, LLC

PRELIMINARY DEVELOPMENT PLANS LOT 12 OF WEST PRYOR

UTILITIES
Electric Service
EVERGY
Nathan Michael
913-347-4310
Nathan.michael@kcpl.com

Gas Service
Spire
Katie Darnell
816-969-2247
Katie.darnell@spireenergy.com

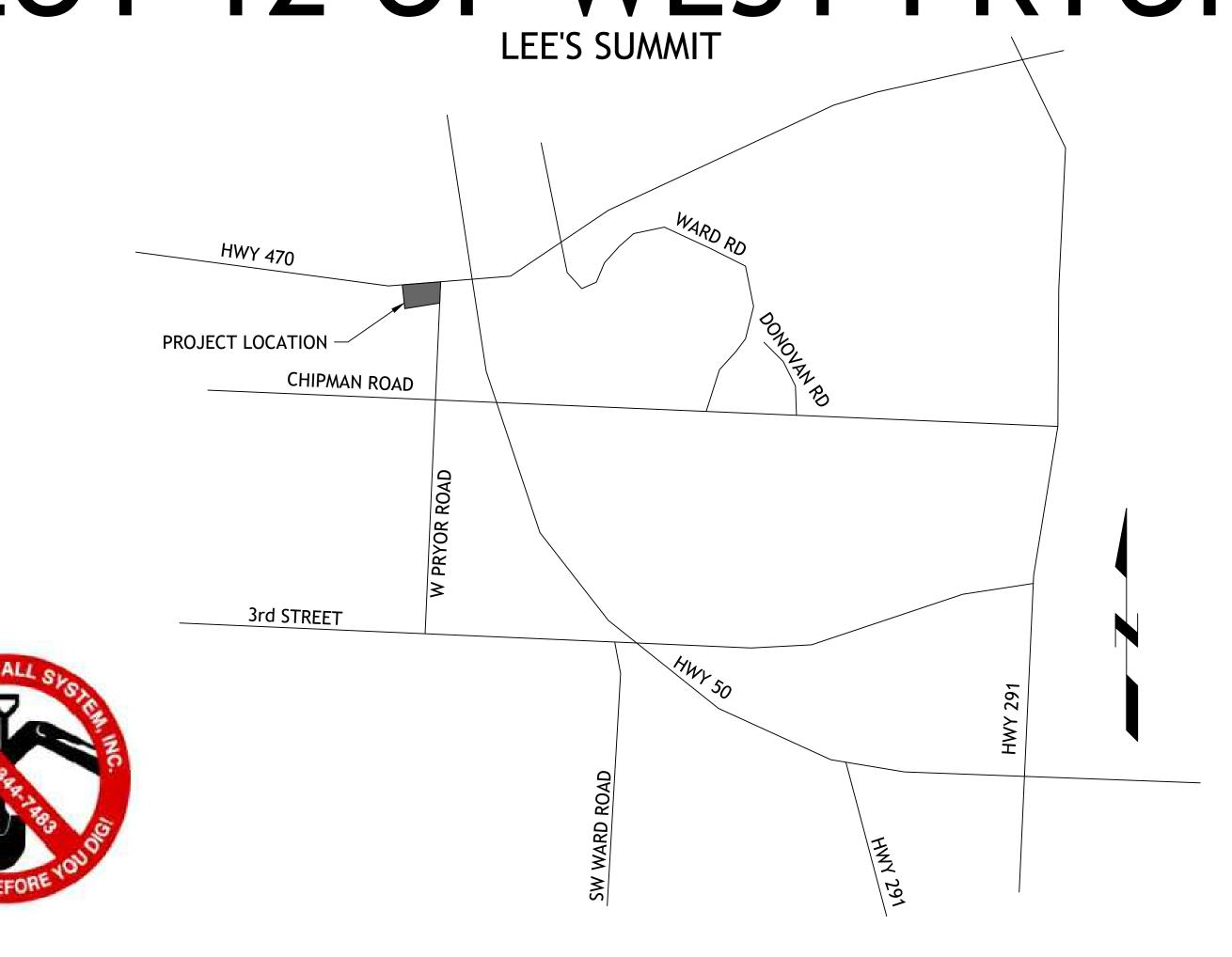
Water/Sanitary Sewer
Water Utilities Department
1200 SE Hamblen Road
Lee's Summit, Mo 64081
Jeff Thorn
816-969-1900
jeff.thorn@cityofls.net

Communication Service AT&T Carrie Cilke 816-703-4386 cc3527@att.com

Time Warner Cable Steve Baxter 913-643-1928 steve.baxter@charter.com

Comcast
Ryan Alkire
816-795-2218
ryan.alkire@cable.comcast.com

Google Fiber
Becky Davis
913-725-8745
rebeccadavis@google.com



UTILITY STATEMENT:

THE UNDERGROUND UTILITIES SHOWN HEREON ARE FROM FIELD SURVEY INFORMATION OF ONE-CALL LOCATED UTILITIES, FIELD SURVEY INFORMATION OF ABOVE GROUND OBSERVABLE EVIDENCE, AND/OR THE SCALING AND PLOTTING OF EXISTING UTILITY MAPS AND DRAWINGS AVAILABLE TO THE SURVEYOR AT THE TIME OF SURVEY. THE SURVEYOR MAKES NO GUARANTEE THAT THE UNDERGROUND UTILITIES SHOWN COMPRISE ALL SUCH UTILITIES IN THE AREA, EITHER IN SERVICE OR ABANDONED. FURTHERMORE, THE SURVEYOR DOES NOT WARRANT THAT THE UNDERGROUND UTILITIES SHOWN ARE IN THE EXACT LOCATION INDICATED ALTHOUGH HE DOES CERTIFY THAT THEY ARE LOCATED AS ACCURATELY AS POSSIBLE FROM INFORMATION AVAILABLE. THE SURVEYOR HAS NOT PHYSICALLY LOCATED THE UNDERGROUND UTILITIES BY EXCAVATION UNLESS OTHERWISE NOTED ON THIS SURVEY.

SAFETY NOTICE TO CONTRACTOR

IN ACCORDANCE WITH GENERALLY ACCEPTED CONSTRUCTION PRACTICE, THE CONTRACTOR WILL BE SOLELY AND COMPLETELY RESPONSIBLE FOR CONDITIONS OF THE JOB SITE, INCLUDING SAFETY OF ALL PERSONS AND PROPERTY DURING PERFORMANCE OF THE WORK. THIS REQUIREMENT WILL APPLY CONTINUOUSLY AND NOT BE LIMITED TO NORMAL WORKING HOURS.

WARRANTY/DISCLAIMER

THE DESIGNS REPRESENTED IN THESE PLANS ARE IN ACCORDANCE WITH ESTABLISHED PRACTICES OF CIVIL ENGINEERING FOR THE DESIGN FUNCTIONS AND USES INTENEDED BY THE OWNER AT THIS TIME. HOWEVER, NEITHER SM ENGINEERING NOR ITS PERSONNEL CAN OR DO WARRANTY THESE DESIGNS OR PLANS AS CONSTRUCTED, EXCEPT IN THE SPECIFIC CASES WHERE SM ENGINEERING PERSONNEL INSPECT AND CONTROL THE PHYSICAL CONSTRUCTION ON A CONTEMPORARY BASIS AT THE SITE.

CAUTION- NOTICE TO CONTRACTOR

THE CONTRACTOR IS SPECIFICALLY CAUTIONED THAT THE LOCATION AND/OR ELEVATION OF EXISTING UTILITIES AS SHOWN ON THESE PLANS IS BASED ON RECORDS OF THE VARIOUS UTILITY COMPANIES AND, WHERE POSSIBLE, MEASUREMENTS TAKEN IN THE FIELD. THE INFORMATION IS NOT TO BE RELIED ON AS BEING EXACT OR COMPLETE. THE CONTRACTOR MUST CALL THE APPROPRIATE UTILITY COMPANY AT LEAST 72 HOURS BEFORE ANY EXCAVATION TO REQUEST EXACT FIELD LOCATION OF UTILITIES. IT SHALL BE THE RESPONSIBILITY OF THE CONTRACTOR TO RELOCATE ALL EXISTING UTILITIES WHICH CONFLICT WITH PROPOSED IMPROVEMENTS SHOWN ON THE PLANS. THE CONTRACTOR SHALL EXPOSE EXISTING UTILITIES AT LOCATIONS OF POSSIBLE CONFLICTS PRIOR TO ANY CONSTRUCTION.

LOCATION MAP

LEGAL DESCRIPTION:

LOT 12, STREETS OF WEST PRYOR, LEE'S SUMMIT, JACKSON COUNTY MISSOURI

ALL EXISTING TOPOGRAPHIC DATA AND INFRASTRUCTURE IMPROVEMENTS SHOWN BASED ON INFORMATION BY KAW VALLEY ENGINEERING

BENCHMARKS:

#1 CHISELED "SQUARE" ON TOP OF CURB POINT OF INTERSECTION OF WEST PARK PARKING LOT AT EAST DRIVE ENTRANCE ELEVATION 985.05

#2 CHISELED "SQUARE" ON NORTHWEST CORNER AREA INLET, 25' EAST OF CURB LINE AND ON-LINE WITH SOUTH CURB OF LOWENSTEIN DRIVE AT 90° BEND IN ROAD ELEVATION 971.06

NOTE

- 1. ALL CONSTRUCTION SHALL FOLLOW THE CITY OF LEE'S SUMMIT DESIGN AND CONSTRUCTION MANUAL AS ADOPTED BY ORDINANCE 5813. WHERE DISCREPANCIES EXIST BETWEEN THESE PLANS AND THE DESIGN AND CONSTRUCTION MANUAL, THE MORE STRINGENT SHALL PREVAIL.
- 2. THERE ARE NO GAS/OIL WELLS PER MDNR DATABASE OF OIL & GAS PERMITS
- 3. FLOOD ZONE CLASSIFICATION SITE LOCATED OUTSIDE THE 100YR FLOOD PLAIN PER PANEL 20209C0152D, DATED SEPTEMBER 2, 2011

INDEX OF SHEETS

- C-1 COVER SHEET
- C-2 EXISTING CONDITIONS
- C-3 SITE PLAN
 C-4 UTILITY PLAN
- C-5 GRADING PLAN
- C-6 DETAILS
- C-7 LANDSCAPE PLAN

DEVELOPER

STREETS OF WEST PRYOR, LLC DAVID N. OLSON 7200 W 133rd ST, SUITE 150 CELL: OVERLAND PARK, KS 66213 314-413-3598

ENGINEER

SM ENGINEERING 5507 High Meadow Circle Manhattan Kansas, 66503 smcivilengr@gmail.com 785.341.9747



SAMUEL D. MALINOWSKY PROFESSIONAL ENGINEEER

5507 High Meadow Circle Manhattan Kansas, 66503 smcivilengr@gmail.com 785.341.9747

SM Engineering

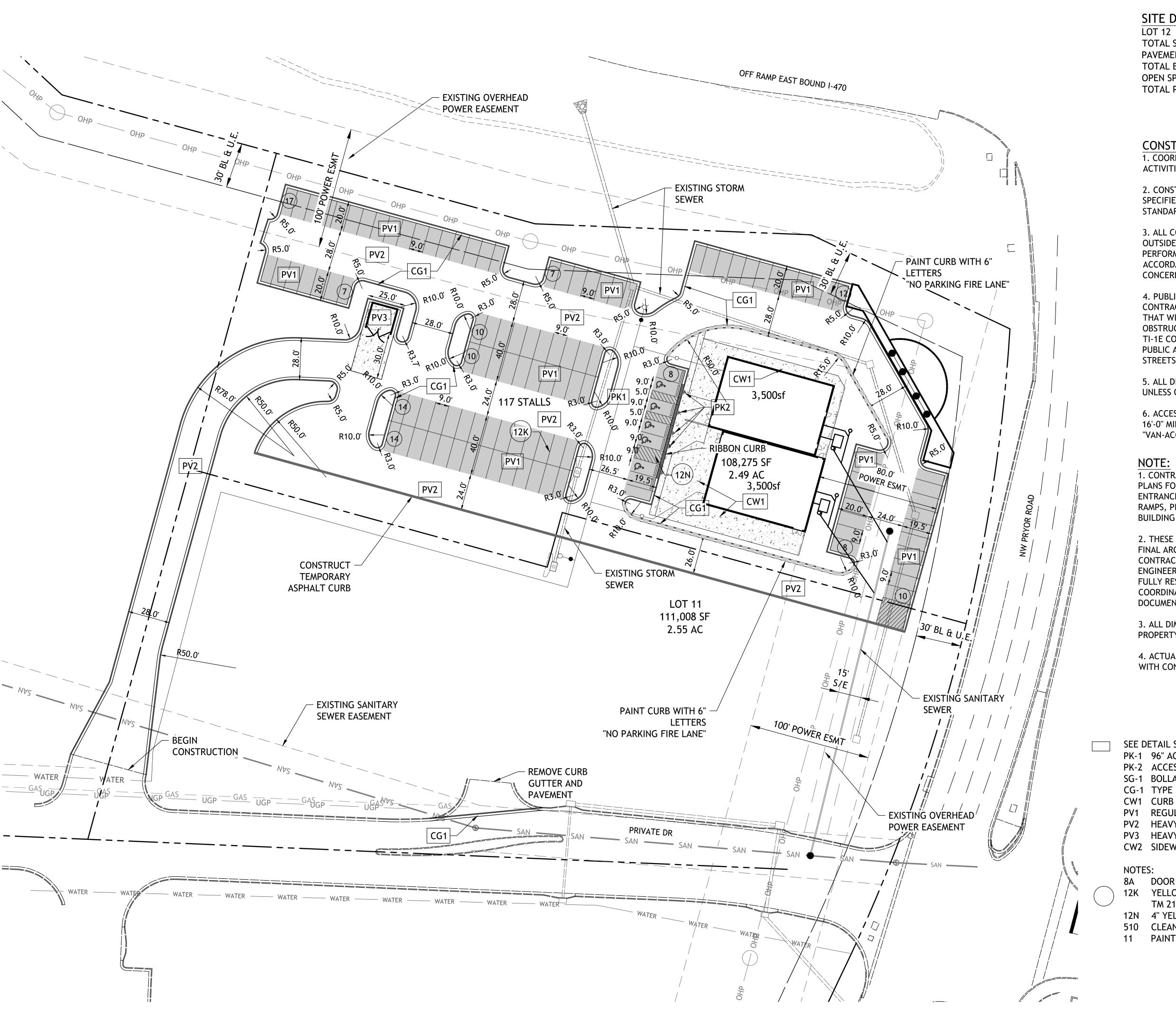
Drawings and/or Specifications are original proprietary work and property of the Engineer and intended specifically for this project. Use of items contained herein without consent of the Engineeris prohibited. Drawings illustrate best information available to the Engineer. Fie verification of actual elements, conditions and dimensions is required.

Revisions 7-11-22 CITY COMMENTS

FIS SUMMIT MISSOURI

shee Civil

Civil COVER SHEET permit 23 JUNE 2022



SITE DATA

TOTAL SITE 2.49ac (108,275sf) PAVEMENT AREA 60,372sf 7,000sf TOTAL BUILDING

40,903sf (37.7%) OPEN SPACE

TOTAL PARKING 117 (16.71 STALLS / 1000sf)

CONSTRUCTION NOTES:

1. COORDINATE START-UP AND ALL CONSTRUCTION **ACTIVITIES WITH OWNER.**

- 2. CONSTRUCTION METHODS AND MATERIALS NOT SPECIFIED IN THESE PLANS ARE TO MEET OR EXCEED THE STANDARD SPECIFICATIONS.
- 3. ALL CONSTRUCTION WORK AND UTILITY WORK OUTSIDE OF PROPERTY BOUNDARIES SHALL BE PERFORMED IN COOPERATION WITH AND IN ACCORDANCE WITH REGULATIONS OF THE AUTHORITIES CONCERNED.
- 4. PUBLIC CONVENIENCE AND SAFETY: THE CONTRACTOR SHALL CONDUCT THE WORK IN A MANNER THAT WILL INSURE, AS FAR AS PRACTICABLE, THE LEAST OBSTRUCTION TO TRAFFIC, AND SHALL PROVIDE FOR TI-1E CONVENIENCE AND SAFETY OF THE GENERAL PUBLIC AND RESIDENTS ALONG AND ADJACENT TO STREETS IN THE CONSTRUCTION AREA.
- 5. ALL DIMENSIONS SHOWN ARE TO THE BACK OF CURB UNLESS OTHERWISE NOTED.
- 6. ACCESSIBLE STALLS SHOWN WITH A "VAN" SHALL BE 16'-0" MIN. AND SHALL HAVE A SIGN DESIGNATING "VAN-ACCESSIBLE". SEE DETAIL102.

1. CONTRACTOR SHALL REFER TO ARCHITECTURAL PLANS FOR EXACT LOCATIONS AND DIMENSIONS OF ENTRANCE. SLOPED PAVING, EXIT PORCHES AND RAMPS, PRECISE BUILDING DIMENSIONS AND EXACT BUILDING UTILITY ENTRANCE LOCATIONS.

- 2. THESE PLANS HAVE NOT BEEN VERIFIED WITH FINAL ARCHITECTURAL CONTRACT DRAWINGS. CONTRACTOR SHALL VERIFY AND NOTIFY THE ENGINEER OF ANY DISCREPANCIES. CONTRACTOR IS FULLY RESPONSIBLE FOR REVIEW AND COORDINATION OF ALL DRAWINGS AND CONTRACTOR DOCUMENTS.
- 3. ALL DIMENSIONS ARE PERPENDICULAR TO PROPERTY LINE.
- 4. ACTUAL SIGN LOCATIONS TO BE COORDINATED WITH CONSTRUCTION MANAGER.

SEE DETAIL SHEET FOR THE FOLLOWING DETAILS:

PK-1 96" ACCESSIBLE & VAN ACCESSIBLE SPACE STRIPING

PK-2 ACCESSIBLE SIGN

SG-1 BOLLARD DETAIL

CG-1 TYPE B CURB AND GUTTER

CW1 CURB WALK AT BUILDING

PV1 REGULAR DUTY PAVEMENT PV2 HEAVY DUTY ASPHALT PAVEMENT

PV3 HEAVY DUTY CONCRETE PAVEMENT

CW2 SIDEWALK

8A DOOR (SEE ARCH. PLANS)

12K YELLOW PARKING LOT STRIPING (SHERWIN-WILLIAMS TM 2160 LEAD FREE OR APPROVED EQUAL)

12N 4" YELLOW STRIPES 3'-0" O.C.


510 CLEAN-OUT (SEE GRADING PLAN)

11 PAINT CURB RED

SM Engineering 5507 High Meadow Circle Manhattan Kansas, 66503

smcivilengr@gmail.com 785.341.9747

awings and/or Specifications are original proprietary work and property of the ngineer and intended specifically for this project. Use of items contained herein without consent of the Engineeris prohibited. Drawings illustrate best ation available to the Engineer. Field rification of actual elements, conditions, and dimensions is required.

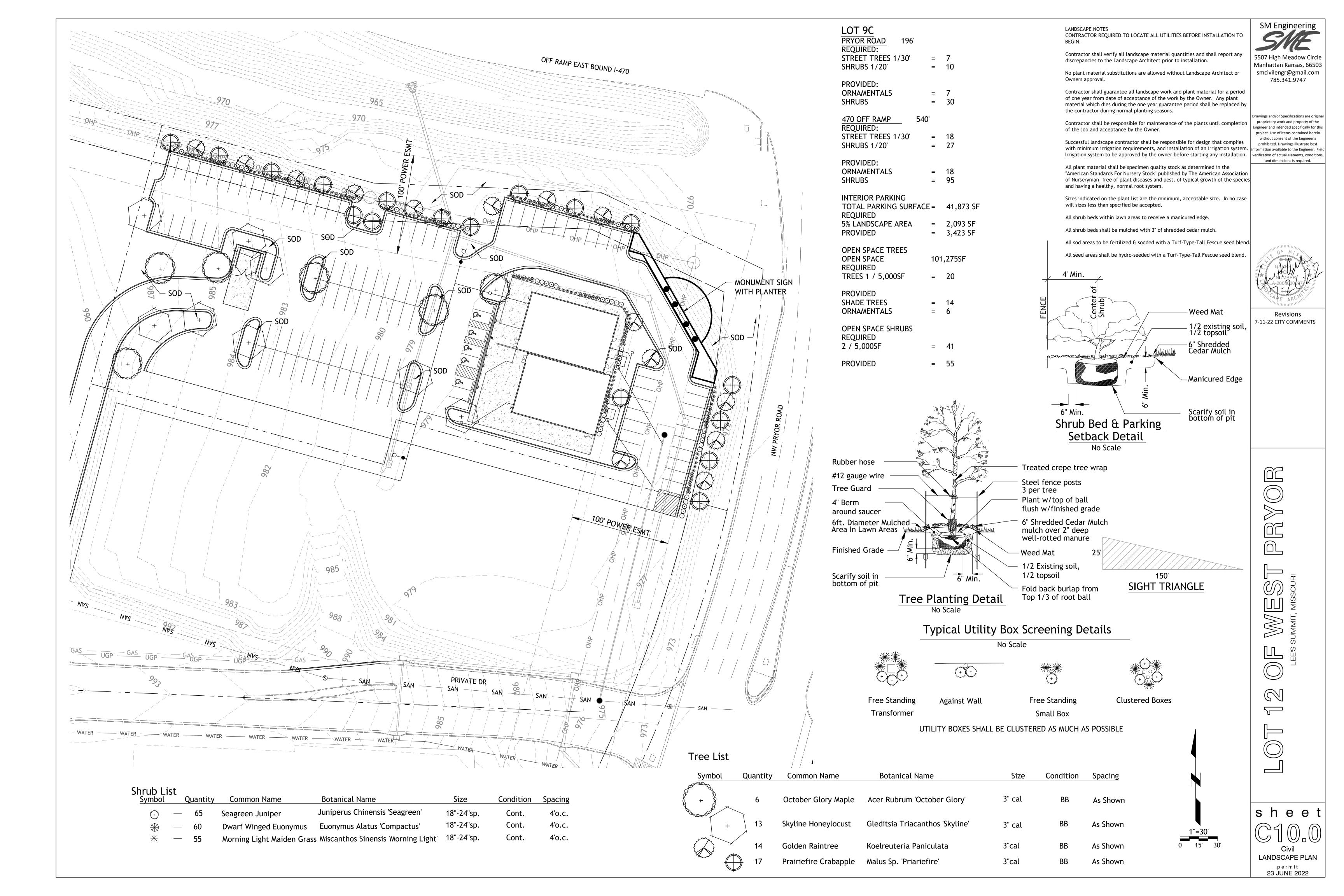


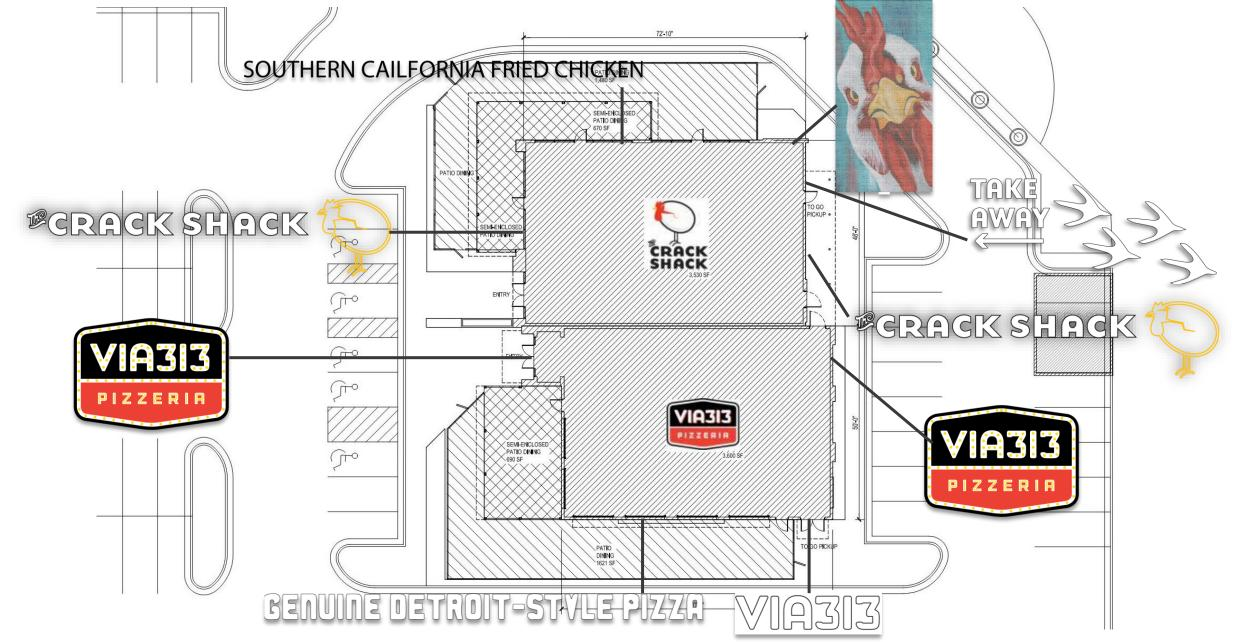
Revisions 7-11-22 CITY COMMENTS

shee SITE PLAN

> permit 23 JUNE 2022

1"=30'







CRACK SHACK/VIA 313

LEES SUMMIT, MO 08.10.2022

Outdoor Signage The Crack Shack Pan Channel Letters

STANDARD FEATURES:

- Exterior Cabinets: Black 0.40 aluminum returns 5" with 0.63 aluminum back
- 1" Black trim cap
- Faces: White Acrylic
- Illumination: L.E.D. Lighting

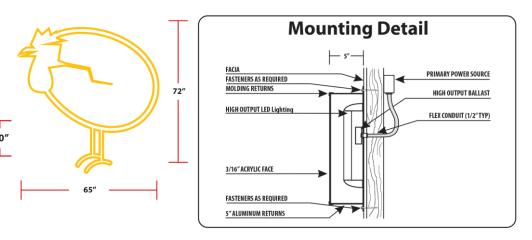
INSTALLATION:


- Mounted through stucco to wood wall into studs
- 3/16" x 4" STS Grabber Screws
- 3/16" Cement Anchors

ELECTRICAL:

Carries UL listings











Outdoor Signage - VIA313

STANDARD FEATURES:

- Exterior Cabinets: Black 0.63 aluminum returns 6" with 0.063 aluminum back & 2"x2" angle for structure
- · integral retainers with vinyl applied
- Faces: White Aluminum with Pan Channel Letters with bulbs and Neon
- Illumination: L.E.D. Lighting with 11 watt bulbs that chase
- Background Black 0.80 aluminum with 0.25"x2" Aluminum plate for mounting letters

INSTALLATION:

 Mounted through Roof beam and truss 3/8" All Thread and Strut 6 POINTS

ELECTRICAL:

Carries UL listings



72" X 100"

PIZZERIR



VIA313 – WEST ELEVATION
OUTDOOR SIGNAGE
LEES SUMMIT, MO

SIDE VIEW

OPEN FACE N with Light bulbS

LED 12watt Light bulb

10"

72"

3/8" All THREAD ATTACHED THRU FACIA TO FRAMING MEMBERS

DISCONNECT SWITCH

Outdoor Signage The Crack Shack Pan Channel Letters

STANDARD FEATURES:

- Exterior Cabinets: Black 0.40 aluminum returns 5" with 0.63 aluminum back
- 1" Black trim cap
- Faces: White Acrylic
- Illumination: L.E.D. Lighting

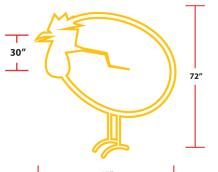
INSTALLATION:

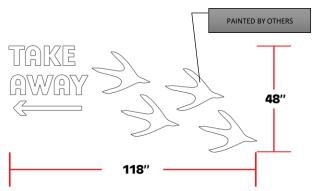
- Mounted through stucco to wood wall into studs
- 3/16" x 4" STS Grabber Screws
- 3/16" Cement Anchors


ELECTRICAL:

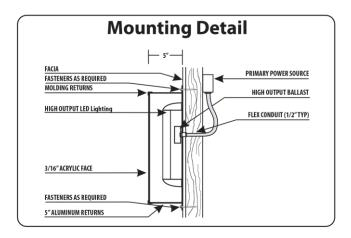
• Carries UL listings











CRACK SHACK – EAST ELEVATION OUTDOOR SIGNAGE

LEES SUMMIT, MO



Outdoor Signage - VIA313

STANDARD FEATURES:

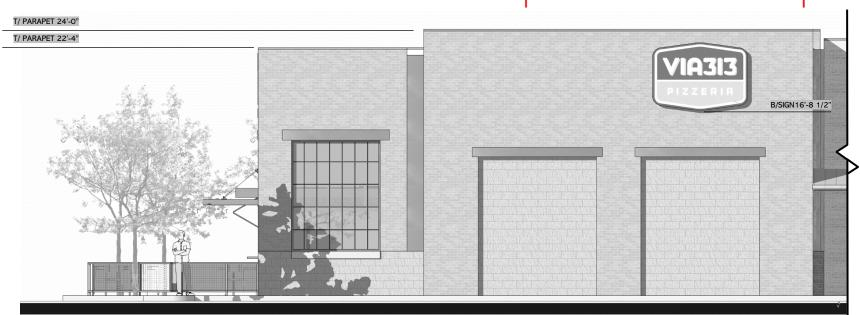
- Exterior Cabinets: Black 0.63 aluminum returns 6" with 0.063 aluminum back & 2"x2" angle for structure
- · integral retainers with vinyl applied
- Faces: White Aluminum with Pan Channel Letters with bulbs and Neon
- Illumination: L.E.D. Lighting with 11 watt bulbs that chase
- Background Black 0.80 aluminum with 0.25"x2" Aluminum plate for mounting letters

INSTALLATION:

 Mounted through Roof beam and truss 3/8" All Thread and Strut 6 POINTS

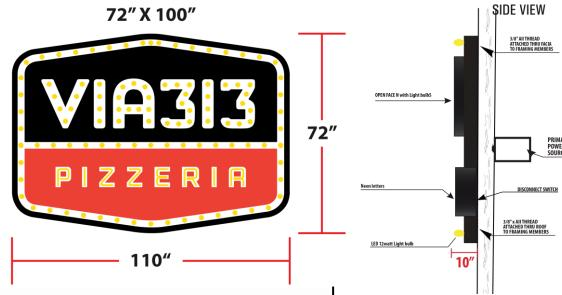
ELECTRICAL:

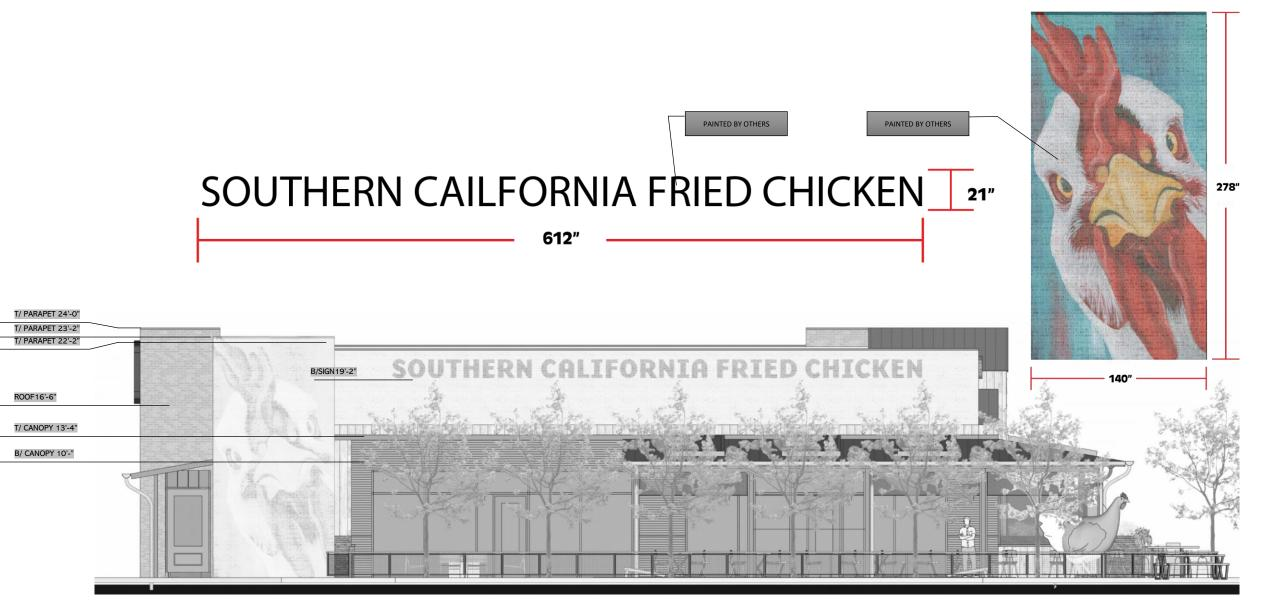
Carries UL listings





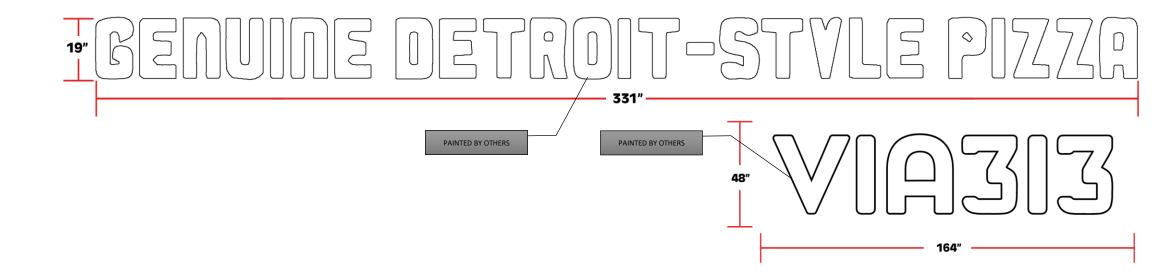








CRACK SHACK – NORTH ELEVATION OUTDOOR SIGNAGE







CRACK SHACK – SOUTH ELEVATION OUTDOOR SIGNAGE

LEES SUMMIT, MO

Outdoor Signage - VIA313

STANDARD FEATURES:

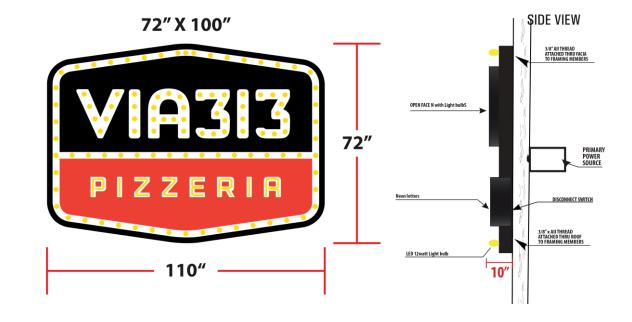
- Exterior Cabinets: Black 0.63 aluminum returns 6" with 0.063 aluminum back & 2"x2" angle for structure
- · integral retainers with vinyl applied
- Faces: White Aluminum with Pan Channel Letters with bulbs and Neon
- Illumination: L.E.D. Lighting with 11 watt bulbs that chase
- Background Black 0.80 aluminum with 0.25"x2" Aluminum plate for mounting letters

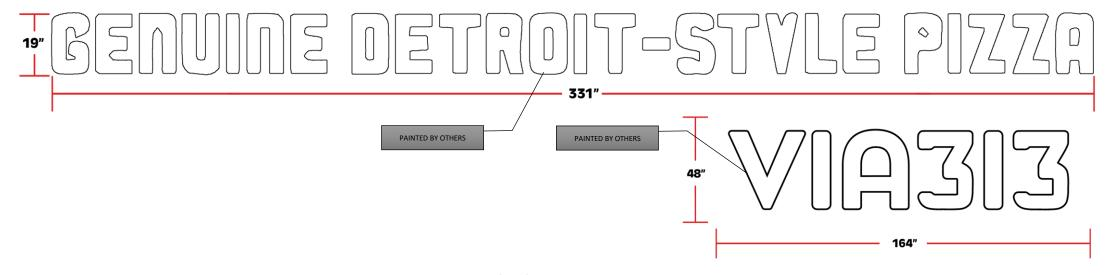
INSTALLATION:

 Mounted through Roof beam and truss 3/8" All Thread and Strut 6 POINTS

ELECTRICAL:

Carries UL listings







VIA313 OUTDOOR SIGNAGE LEES SUMMIT, MO

Outdoor Signage The Crack Shack Pan Channel Letters

STANDARD FEATURES:

- Exterior Cabinets: Black 0.40 aluminum returns 5" with 0.63 aluminum back
- 1"Black trim car
- Faces: White Acrylic
- Illumination: L.E.D. Lighting

INSTALLATION:

- Mounted through stucco to wood wall into studs
- 3/16" x 4" STS Grabber Screws
- 3/16" Cement Anchors

ELECTRICAL:

Carries UL listings

