

# **Development Services Staff Report**

PL2021-318 – VACATION OF RIGHT-OF-WAY Lee's Summit R-7 School District A segment of SE 15 <sup>th</sup> St located east of SE Dalton Dr (adjacent to 1501 SE Dalton Dr)	
August 11, 2022 Planning Commission and City Council	
Hector Soto, Jr., AICP, Senior Planner	
Kent Monter, PE, Development Engineering Manager	

# **Public Notification**

Pre-application held: January 14, 2020 Neighborhood meeting conducted: March 21, 2022 Newspaper notification published on: June 25, 2022 Radius notices mailed to properties within 300 feet on: June 17, 2022 Site posted notice on: June 17, 2022

# **Table of Contents**

1. Project Data and Facts	2
2. Land Use	3
3. Unified Development Ordinance (UDO)	4
4. Comprehensive Plan	4
5. Analysis	5
6. Recommended Conditions of Approval	7

## **Attachments**

Exhibit and Legal Description, sealed June 8, 2021 – 3 pages Neighborhood Meeting Minutes, dated March 21, 2022 Location Map

# 1. Project Data and Facts

Project Data	
Applicant/Status	Lee's Summit R-7 School District / Applicant
Applicant's Representative	Kyle Gorrell
Location of Property	An approximately 106 ft. segment of SE 15 <sup>th</sup> St located east of SE Dalton Dr
Size of Property	±0.14 Acres (6,092 sq. ft.)
Zoning	R-1 (Single-family Residential District)
<b>Comprehensive Plan Designation</b>	Residential 1
Procedure	The Planning Commission holds a public hearing and makes a recommendation to the City Council on the proposed vacation of right-of-way. The City Council holds a public hearing and takes final action on the vacation of right-of-way application. All vacation of right-of-way applications shall be approved by ordinance.
	The vacation of right-of-way goes into effect upon City Council final action, unless otherwise stated in the approval, and does not expire.

# Current Land Use

The subject segment of SE 15<sup>th</sup> St right-of-way is a dead end originally dedicated in 2001 as part of *Newberry*, 3<sup>rd</sup> *Plat*, *Lots* 165-201, 250-253 and Tract A for the purpose of future residential street extension at the time the abutting acreage to the east was developed. The street stub located within the right-ofway had a 5'-wide sidewalk along its entire south side. The abutting property to the south (1501 SE Dalton Dr) had its driveway access onto said street segment. Both the street stub and sidewalk have since been removed and replaced with a driveway to provide direct vehicular access onto SE Dalton

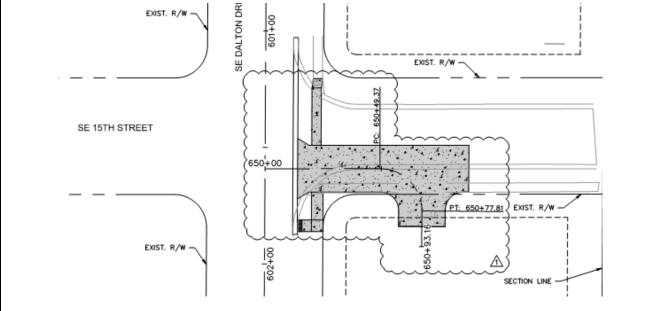
Dr. A north-south sidewalk segment has also been constructed along the east side of SE Dalton Dr to provide an accessible pedestrian connection from the existing sidewalk along the south side of SE 15<sup>th</sup> St (west of SE Dalton Dr) to the existing sidewalk along the east side of SE Dalton Dr (north of SE 15<sup>th</sup> St).

PL2021-318 Planning Commission Date / July 14, 2022 Page 3 of 7

### **Description of Applicant's Request**

The applicant requests to vacate an approximately 50' wide x 106' long segment of SE 15<sup>th</sup> St located east of SE Dalton Dr. The subject right-of-way stub was dedicated for future residential street extension to the east at the time the abutting acreage was developed. The abutting acreage is now the site of East Trails Middle School. The approved plan for the school did not require the extension of a street through the subject right-of-way and as a result no longer serves a public purpose for the street network. Interconnectivity between the new middle school and the Newberry subdivision was achieved by extending other existing street stubs located to the north and south at SE 13<sup>th</sup> St and SE Cape Dr, respectively. Upon the vacation of right-of-way, the abutting residential lots to the north and south will receive the abutting half of the vacated right-of-way.

The subject segment of right-of-way provides driveway access to the abutting residence to the south. As part of the vacation of right-of-way, the school district has removed the entire street stub and sidewalk that was located along the south side of the stub. In its place, a new driveway and north-south segment of sidewalk has been constructed (see image below) to provide public street access for 1501 SE Dalton Dr onto SE Dalton Dr.



# 2. Land Use

### **Description and Character of Surrounding Area**

The subject right-of-way sits at the eastern boundary of the Newberry single-family residential subdivision. The surrounding properties to the north, south and west are developed with single-family homes. The property to the east is the site of the new East Trails Middle School.

### **Adjacent Land Uses and Zoning**

North:	Single-family residential / R-1
South:	Single-family residential / R-1
East:	Single-family residential / R-1

### **Development Services**

### PL2021-318

Planning Commission Date / July 14, 2022 Page 4 of 7

West (across	East Trails Middle School (under construction) / AG (Agricultural)
SE Dalton Dr:	

### **Site Characteristics**

The subject right-of-way dead ends at the eastern boundary of the Newberry subdivision. The segment previously provided driveway access for 1501 SE Dalton Dr.

Special Considerations	
N/A	

# 3. Unified Development Ordinance (UDO)

Section	Description
2.460, 2.470	Vacation of Right-of-way

### **Unified Development Ordinance (UDO)**

The purpose of the application is to vacate an approximately 50' x 106' segment of SE 15<sup>th</sup> St located east of SE Dalton Dr. Elimination of the right-of-way does not negatively impact the immediate area. Two pedestrian and vehicular connection points are provided between the Newberry subdivision and East Trails Middle School at SE 13<sup>th</sup> St and SE Cape Dr. With the removal of the SE 15<sup>th</sup> St stub, a new driveway has been constructed to provide public street access onto SE Dalton Dr for 1501 SE Dalton Dr.

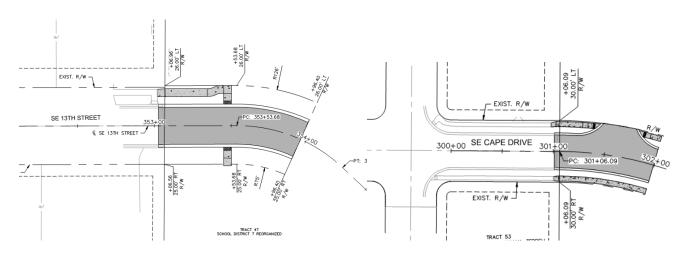
# 4. Comprehensive Plan

Focus Areas	Goals, Objectives & Policies
Public Facilities, Infrastructure & Resiliency	Goal 3.5.B: Plan and build City services & infrastructure to promote quality growth & resiliency

### **Comprehensive Plan**

The proposed vacation of right-of-way does not compromise the ability to implement and/or achieve any policies, goals or objectives outlined in the Comprehensive Plan. Interconnectivity between the Newberry subdivision and East Trails Middle School is accomplished via the extension of SE 13<sup>th</sup> St to the north and SE Cape Dr to the south. To provide pedestrian access between the abutting developments, sidewalk is constructed along one side of SE 13<sup>th</sup> St and along both sides of SE Cape Dr (see images below).

PL2021-318 Planning Commission Date / July 14, 2022 Page 5 of 7



# 5. Analysis

### **Background and History**

- February 17, 2000 The City Council approved a rezoning from A (now AG), C-B (now CP-1) and CS to R-1, R-3 (now RP-3) and M-1P (now PI) for the Newberry single-family subdivision; Newberry Commons residential condos and commercial development; and Newberry Landings industrial development (Appl. #1999-040) by Ordinance No. 4917.
- July 11, 2000 The Planning Commission approved a preliminary plat (Appl. #2000-122) for *Newberry, Lots 165-279*.
- August 10, 2000 The City Council approved the final plat (Appl. #2000-123) for *Newberry*, 3<sup>rd</sup> Plat, Lots 165-201, 250-253 and Tract A by Ordinance No. 5010. The subject right-of-way was dedicated as part of this plat.
- October 18, 2001 The Jackson County Recorder of Deeds office recorded the final plat of *Newberry*, *3<sup>rd</sup> Plat*, *Lots 165-201*, *250-253 and Tract A* by Instrument #2001-I-0084709.

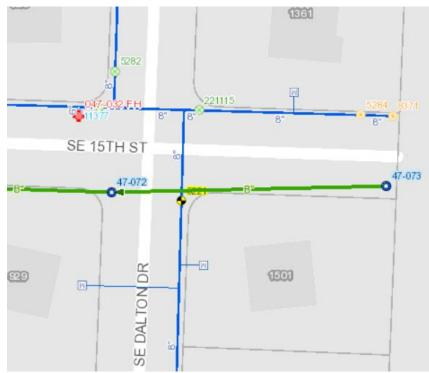
### **Compatibility**

The proposed vacation of right-of-way is consistent with the approved plan for the development of the new middle school to the east, which does not require a street extension for connectivity at this location.

### **Public Services**

The proposed vacation of right-of-way will not impede the normal and orderly development and improvement of the surrounding property. The subject right-of-way no longer serves a public purpose for the area's street network. The existing street stub will be removed by the school district as part of the off-site improvements for the abutting East Trails Middle School project.

The subject right-of-way currently houses a public water main along the north side of SE 15<sup>th</sup> St and a public sanitary sewer main along the south side. The City has received feedback on the requested vacation from both Spire and Google indicating that they each also have infrastructure located within the right-of-way that is to be vacated. The establishment of easements shall be required to protect both the public and private utilities that will remain in the vacated right-of-way.



*Figure 1 - Existing public infrastructure (green - sanitary sewer; blue - water)* 

### **Adverse Impacts**

The subject segment no longer serves a public purpose for a street extension to the east to serve the middle school. The existing residence at 1501 SE Dalton Dr that previously had its only vehicular access via the street stub has had a new driveway constructed that provides direct vehicular access onto SE Dalton Dr.

The proposed vacation of right-of-way will not negatively impact the use or aesthetics of any neighboring property, nor is it expected to negatively impact the health, safety and welfare of the public. Both pedestrian and vehicular connections between the Newberry subdivision and the middle school are provided along SE 13<sup>th</sup> St and SE Cape Dr.

### **Public Comments**

Citing increased pedestrian safety and a reduction in walking distance for area students traveling by foot between the Newberry subdivision and the middle school, the City has received comments from two (2) area residents as of the writing of this report requesting that a public pedestrian connection be maintained through the subject right-of-way proposed to be vacated. Both pieces of correspondence are included as attachments.

PL2021-318 Planning Commission Date / July 14, 2022 Page 7 of 7

Two public sidewalk connections between the Newberry subdivision and the middle school are provided along SE 13<sup>th</sup> St and SE Cape Dr, which staff believes to provide reasonable pedestrian access between both developments. Public sidewalks are constructed along public streets to provide safe, parallel travel facilities for non-vehicular modes of transportation. With no street connection between the middle school and subdivision at SE 15<sup>th</sup> St, there is no need for a public sidewalk connection through this location that the City would own and maintain. Understanding that a connection between the subdivision and middle school at this location would provide a benefit to Newberry residents, staff is not opposed to any efforts by Newberry residents or its homeowner's association (HOA) to pursue a private sidewalk connection between the two developments that would be owned and maintained by the HOA.

### **Recommendation**

With the conditions of approval below, the application meets the requirements of the UDO and Design and Construction Manual (DCM).

# 6. Recommended Conditions of Approval

### **Site Specific**

1. Easements shall be retained to cover the existing public (water and sanitary sewer) and private (Spire and Google) infrastructure located within the subject right-of-way as described in Exhibit A of the ordinance.

### **Standard Conditions of Approval**

2. The ordinance approving the vacation of right-of-way shall be recorded with the Jackson County Recorder of Deeds office and a copy of the recorded document shall be returned to the Development Services Department prior to the issuance of a building permit.