
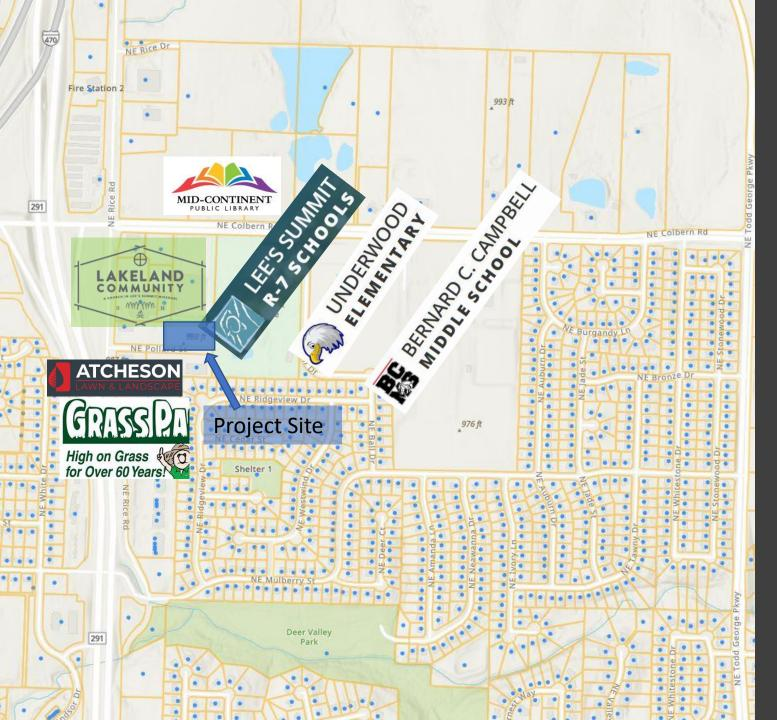
## 950 NE Pollard St



PL2022-239 — Comprehensive Plan Amendment; and PL2022-155-Rezoning and Preliminary Development Plan Lee's Summit Planning Commission — July 14, 2022



#### Project Location

950 NE Pollard St Lee's Summit, MO

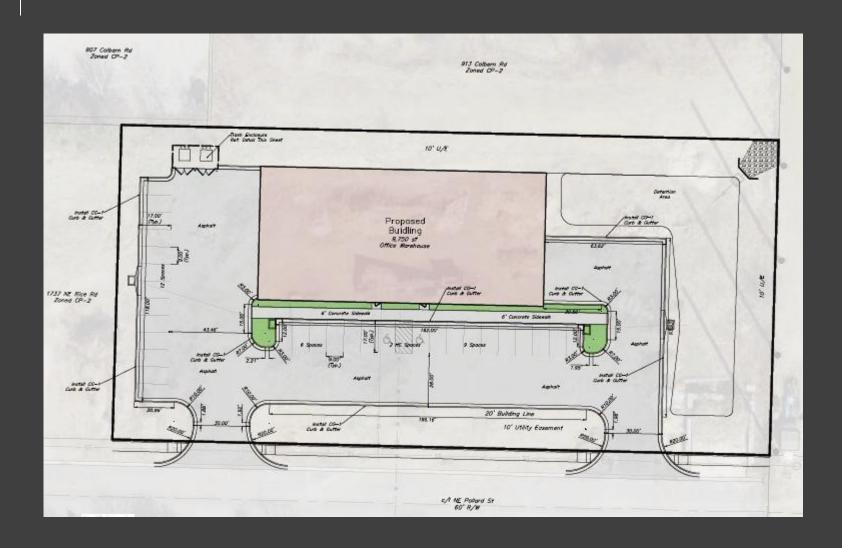
1.31 acres generally located east of NE Rice Road, north of NE Custer Drive, and north of NE Strother Road.

#### Project Team



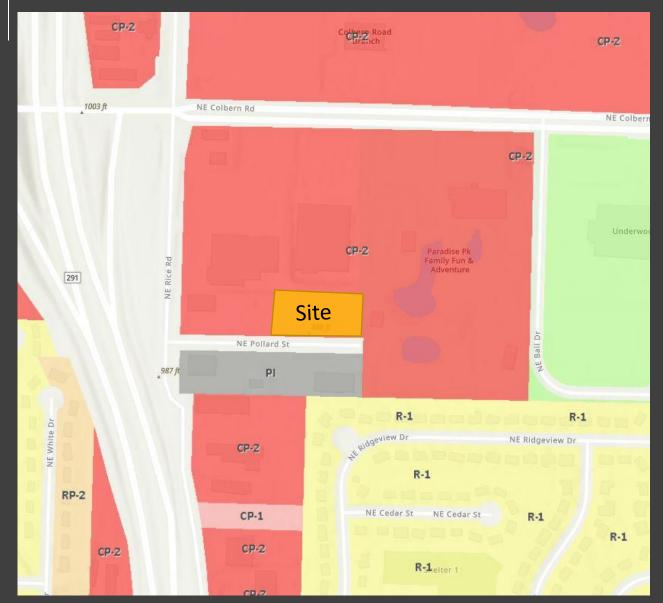


### Project Summary



- 9,750 sf Building
- 21 Parking Spaces
- Office / Warehouse

# Zoning Map



Current Zoning	CP-2
Proposed Zoning	PΙ

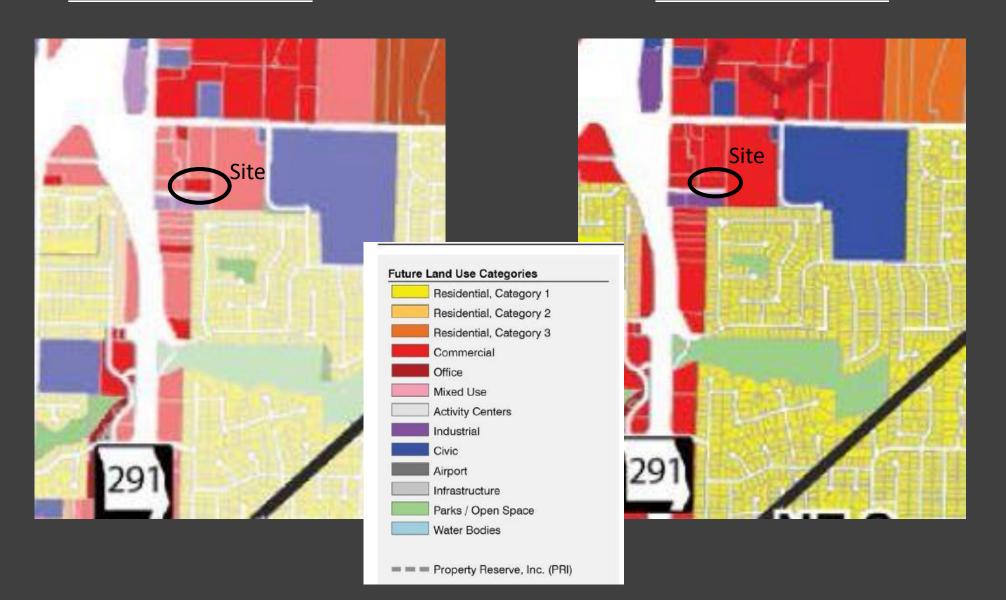
#### Setback for zoning districts:

	CP-2	PI
Front Yard	15	20
Rear Yard	20	20
Side Yard	10	10

# Comprehensive Plan

2021 IGNITE COMP PLAN

**FUTURE LAND USE MAP** 



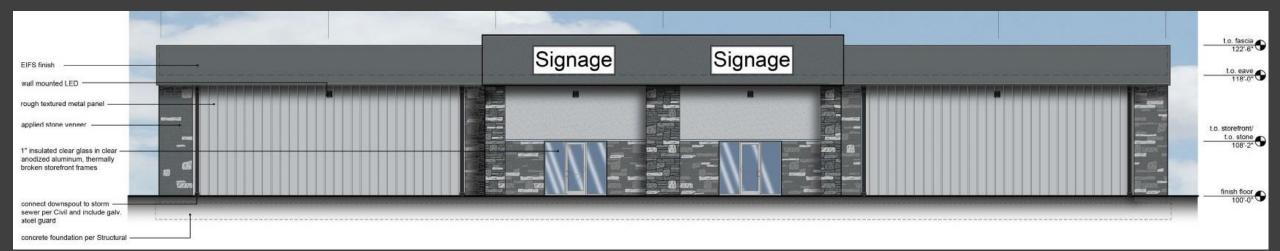
### NE Pollard St





### **Building Elevations**





#### Community Meeting Summary: June 16, 1725 NE Rice Rd

#### **Comments**

General questions about the use

Chemical or material storage

Hours of operation

Thank you

Questions?