Waste Water Master Plan

Public Works Commission Meeting





03/14/2022

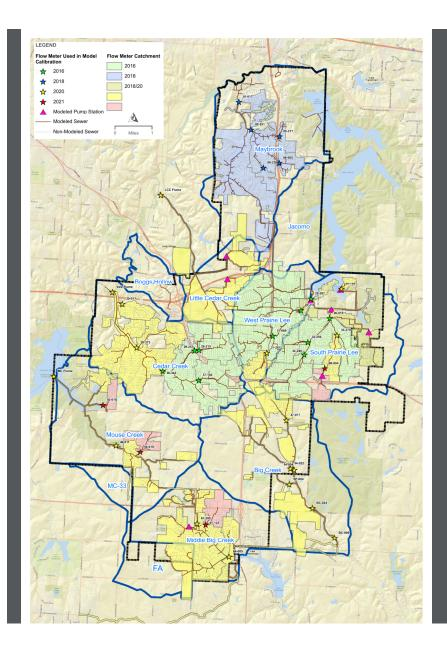
- 01 Planning History & Scope Overview of 2021 Update
- **02** Flow Monitoring
- **03** Growth Projections
- 04 Hydraulic Model
- 05 Design Criteria
- 06 System-wide Condition Assessment
- 07 Capital Improvement Projects

1 Planning History & Scope of 2021 Master Plan

- Prior plan completed in 2007
- Scope of 2021 Master Plan Update
 - Flow Monitoring
 - Growth Projections
 - 10 year and 20 year planning periods
 - Hydraulic Modeling of Collection System
 - Scenarios: Existing Dry Weather, Existing Wet Weather, 10-yr Development, 20-yr Development
 - Design Criteria Review
 - System-wide Condition Assessment (renewal model)
 - Capital Improvements Projects

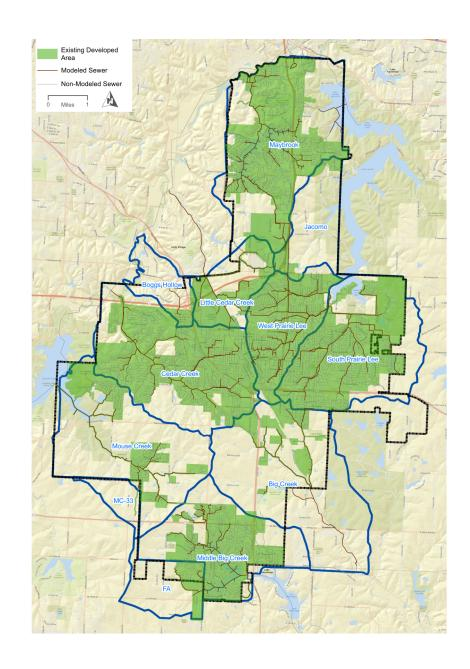
Flow Monitoring of Existing System

Watershed	Quantity of Meters				
	2016	2018	2020	2021	
Big Creek			6		
Cedar Creek	4		3		
Little Cedar Creek			1		
Maybrook		5			
Middle Big Creek			2	1	
Mouse Creek			2	2	
South Prairie Lee	3		2	1	
West Prairie Lee	3		1		
TOTAL	36				



03 Growth Projections

Existing developed areas

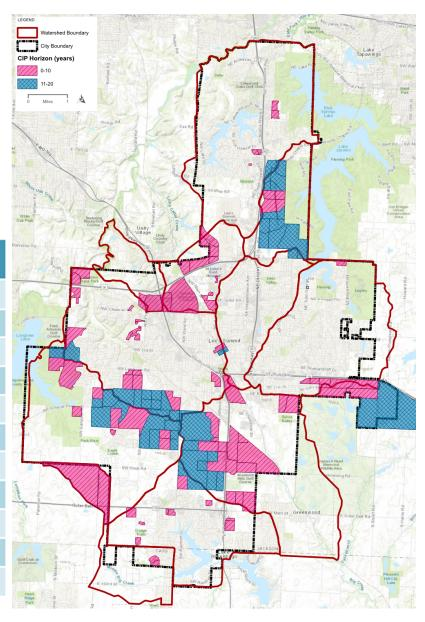


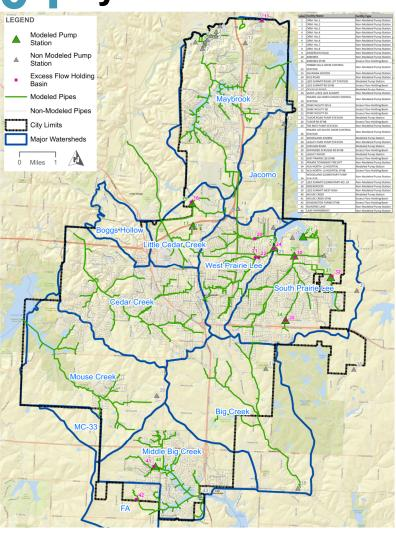
03 Growth Projections

• 10-year: 4,590 acres

• 20-year: 4,158 acres

Watersheds	Residential Acreage			Non-Residential Acreage*			Grand Total
	0-10 Yr CIP	11-20 Yr CIP	Total	0-10 Yr CIP	11-20 Yr CIP	Total	(Acres)
Big Creek	684	850	1,534	693	56	749	2,283
Cedar Creek	273	351	624	345	175	520	1,144
Jacomo	118	287	405	72	622	694	1,099
Little Cedar Creek				477		477	477
Maybrook	22		22	42		42	64
Middle Big Creek	162	96	258	15		15	273
Mouse Creek	1,159	767	1,926	18	80	98	2,024
South Prairie Lee	272	874	1,146	217		217	1,363
West Prairie Lee				21		21	21
Grand Total	2,690	3,225	5,915	1,900	933	2,833	8,748

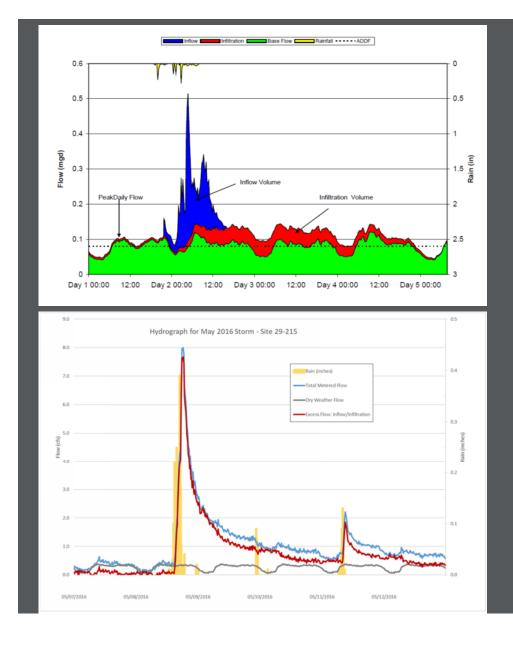




- Model built from GIS mapping and system verifications
- Broken out by watershed
- Utilize City's GIS
 - Updated by survey in select spots
- Modeled lines 10" in diameter and greater

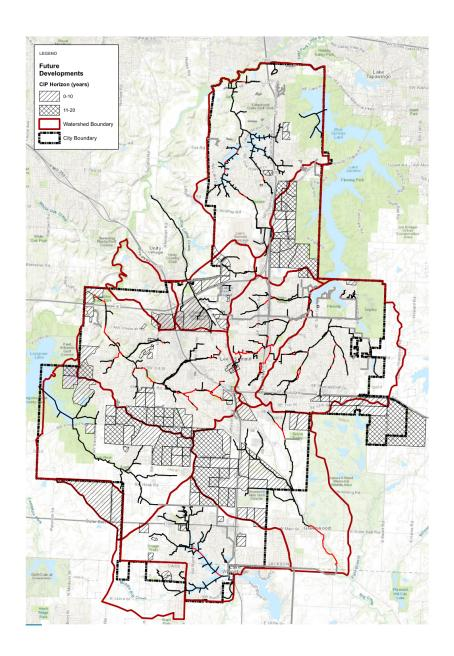
Existing Dry Weather, Existing Wet Weather

- Calibrate model to existing flow monitoring results
- Predict collection system response to wet weather



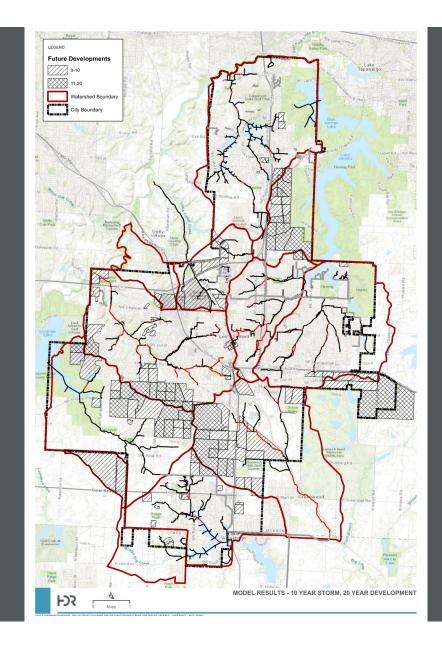
Results – Existing Wet Weather

Review capacity on watershed level



Results for 20 year Development Scenario

 Predict collection system response after 20-year development



05 Design Criteria

Current Planning Criteria – Regional Comparison

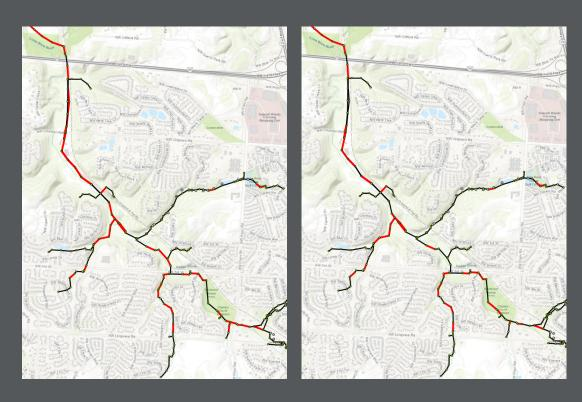
- Lee's Summit 2020
 - Design Storm = 50-Year
 - Results in Peaking Factor of approximately 15:1, depending on size of area
- JCW
 - Design Storm = 10-yr
 - Model parameters results in peaking factor of approximately 6 to 7:1 on 10-year storm, depending on size of area

- UG
 - Design Storm = 5-yr (western part of service area)
 - K=0.004
 - Peaking factor equates to approximately 5 to 6:1 peak for the 5-year storm, depending on size of area

05 Design Criteria

Impacts on Revision

- Utilize reserve capacity in existing collection system
- Optimize Tudor Road Pump Station operation
 - Maximize capacity in interceptors beneath Lakewood Lakes

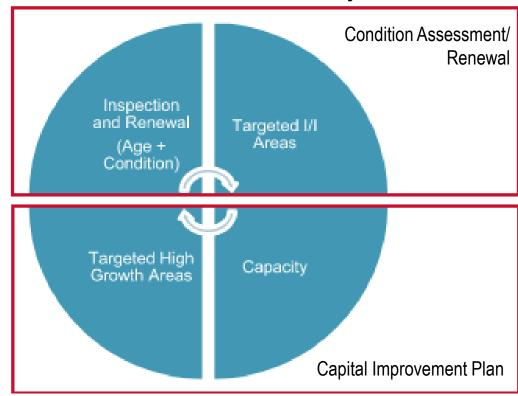


50-year Design Storm

10-year Design Storm

06 System-wide Condition Assessment

- Renewal Planning for infrastructure as it reaches end of useful life
- Project 20-year needs that would not be addressed by other CIP activities



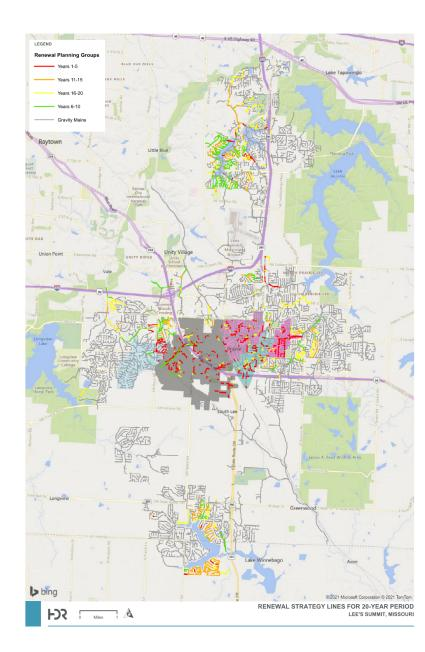
06 System-wide Condition Assessment

Renewal Plan

Table 6-14: Inspection and Renewal 20-Year Planning Period Estimates

Planning Years	Total Miles	Estimated Renewal Cost	Estimated Inspection Costs	Contingency (30%)	Total Planning Period Costs
1-5 Years	18	\$3,346,900	\$163,705	\$1,053,180	\$4,563,780
6-10 Years	18	\$2,749,600	\$160,886	\$873,150	\$3,783,650
11-15 Years	18	\$3,571,700	\$180,881	\$1,125,780	\$4,878,380
16-20 Year	18	\$4,799,600	\$219,802	\$1,505,820	\$6,525,220
Total (20 Yrs.)	72	\$14,467,800	\$725,274	\$4,557,930	\$19,751,030

 Renewal budget ~\$1M /yr (2021\$) keeps pace with system renewal



07 Capital Improvement Projects

- 20-year CIP
 - \$62M in potential projects
 - Projects include Tap and User Funds
 - Projects include:
 - System Upsizing/Expansion
 - System Renewal / I&I Removal

