

 \square

-

The following documents are the sole property of davidson architecture & engineering, IIc for the specific purpose of construction of said building. These documents are considered confidential and subject to davidson architecture & engineering llc's copyright protection. Neither receipt nor possession transfers any rights to reproduce these documents or any part thereof. Any re-use of these documents without the express written permission of davidson architecture & engineering, IIc is strictly prohibited and shall confer no liability to davidson architecture & engineering, Ilc.

disclaimer:

These documents are accurate to the best of davidson architecture & engineering, llc's professional knowledge. In the event a discrepancy in the documents is encountered, it is the responsibility of that party to notify davidson architecture & engineering in a timely manner, for corrections and/or explanation of the documents.

project description:

Expansion and renovation of Raintree Animal Health Center.

submittal dates:

tracking number preliminary development plan submittal: planning submittal planning resubmittal: planning approval: permit submittal: permit approval:

September 17, 2021 pending pending pending pending pending





COO

total

de	review:	

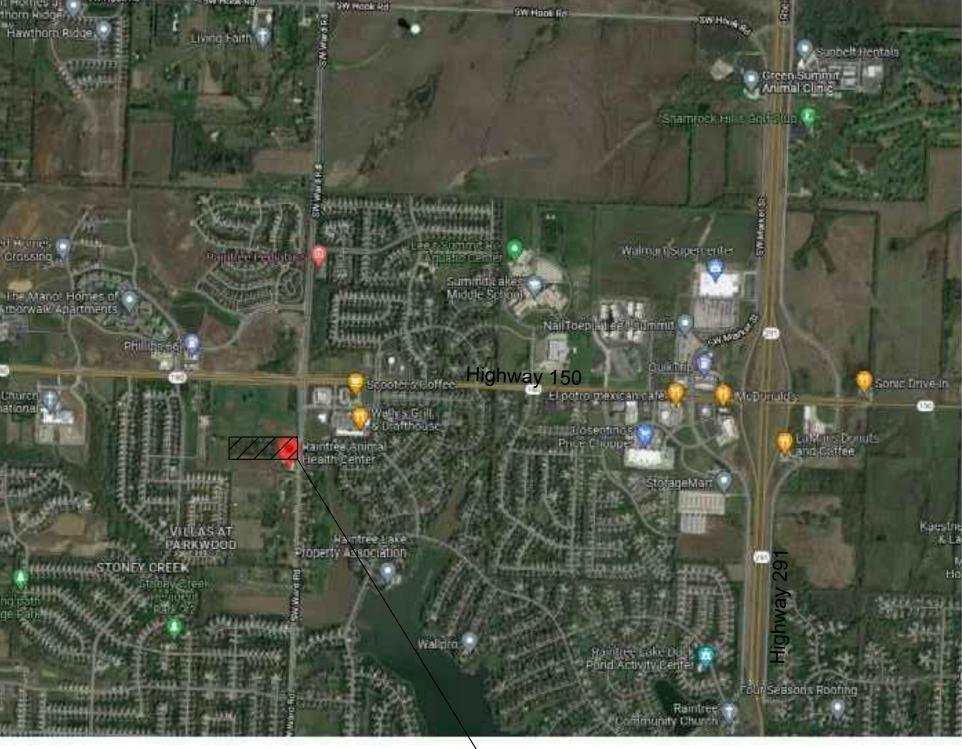
sheet index:

governing municipality: Lee's Summit, Missouri governing code: 2018 IBC, 2018 IMC, 2018 IPC		A0.0	cover sheet
2017 NEC, 2018 IFC, 2018 IFGC, ADA Property Description: SEC-36 TWP-47 RNG-32PT NE 1/4 DAF: BEG E LI SEC 36 1329.79' N OF SE COR NE 1/4 TH W 990' MOL TH N 220.81' TH E 990' MOL TH S 220.81' TO POB(EX PT IN WARD RD).		C.001 C100 C200 C201	civil coversheet civil site plan grading plan spot elevations
zoning: AG/ M-150 Corridor Overlay		L1.0	landscape plan
parking ratio: parking required: parking provided: construction:	-	A2.1 A2.2 A2.3 A3.1	renovation floor plan building footprint roof plan exterior elevations & materials
stories:	1-story		
building height:	37'-0" max.		
fire suppression:	no		
total bldg. area:	6,580 s.f. (3,950 s.f. existing + 2,630 s.f. new)		

occupancy group: Business Group B (Outpatient Clinic)

 $\overline{\ }$

vicinity map:



- Raintree Animal Health Center



client:

Keith Placke Raintree Animal Health Center 3820 SW Ward Road Lee's Summit, Missouri 64082

architect:

Powell Minnis, RA Davidson Architecture & Engineering 4301 Indian Creek Parkway Overland Park, Kansas 66207 p: 913.451.9390 f: 913.451.9391

civil engineer:

Matthew J. Schlicht, PE **Engineering Solutions** 50 SE 30th Street Lee's Summit, Missouri 64082 p: 816.626.9888

structural engineer:

Logan K. Chamberlin, PE Apex Engineers, Inc. 1625 Locust St Kansas City, Missouri 64108

- mechanical engineer:

Mark Miller

Henry Miller Mechanical, LLC 6609 Royal Street, Ste 104 Pleasant Valley, Missouri 64068 p: 816.582.7065

plumbing engineer:

Mark Bessmer

Henry Miller Mechanical, LLC 6609 Royal Street, Ste 104 Pleasant Valley, Missouri 64068 p: 816.582.7065

electrical engineer:

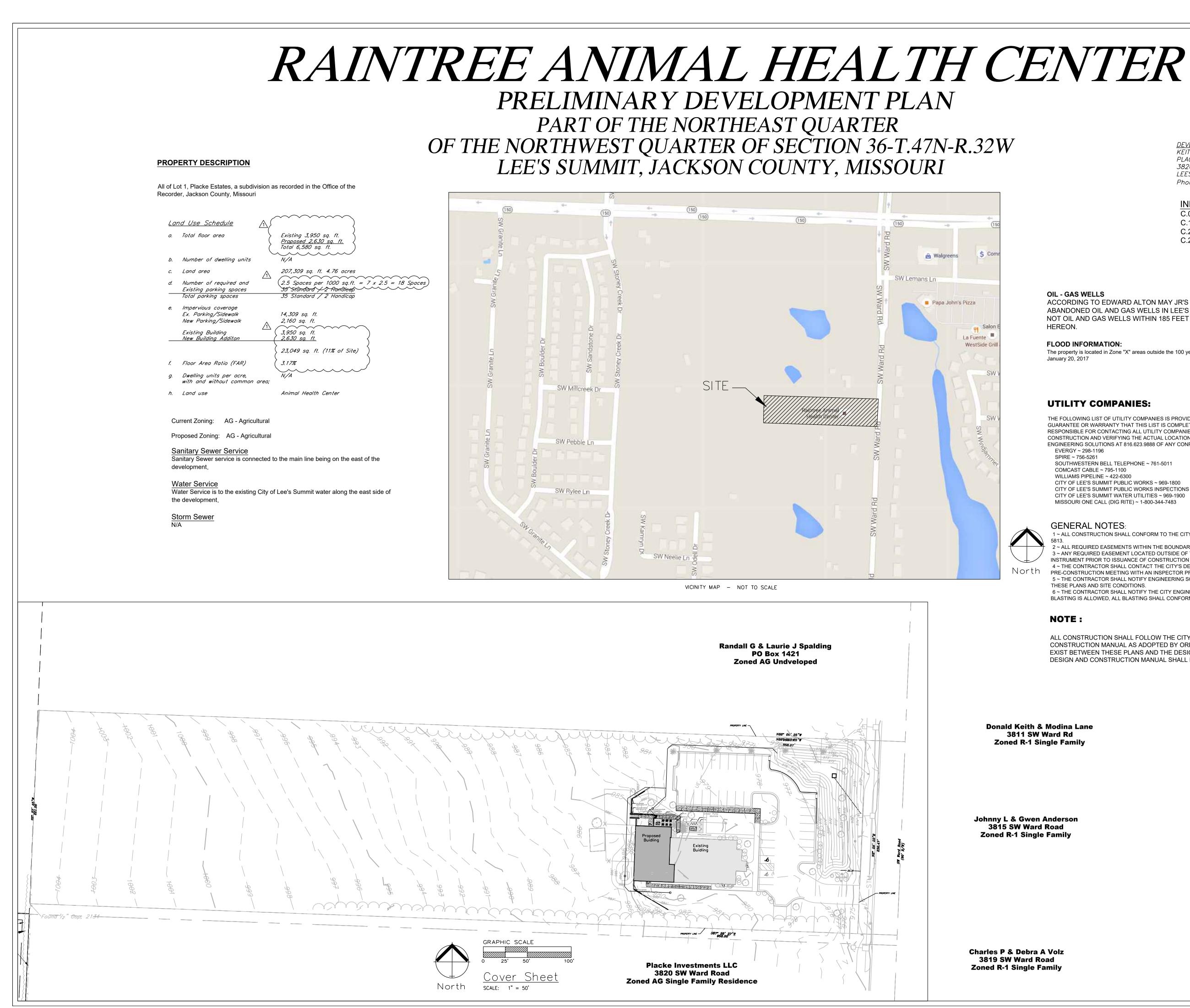
Ernie Cota

KASA Electric LLC 1206 NW Valley Ridge Dr. Grain Valley, Missouri 64029

Rothwell Construction, Inc. 1500 N. 7Hwy, Ste 100 Blue Springs, Missouri 64014 p: 816.228.8808 f: 816.228.8843







HEREON.

January 20, 2017

EVERGY ~ 298-1196

North

5813.

NOTE :

Donald Keith & Modina Lane 3811 SW Ward Rd Zoned R-1 Single Family

Johnny L & Gwen Anderson 3815 SW Ward Road **Zoned R-1 Single Family**

Charles P & Debra A Volz 3819 SW Ward Road Zoned R-1 Single Family



<u>DEVELOPER:</u> KEITH PLACKE PLACKE INVESTMENTS LLC 3820 SW WARD RD LEES SUMMIT, MO 64082 Phone: (816) 623-3960

INDEX OF SHEETS: C.001 ~ COVER SHEET C.100 ~ SITE PLAN C.200 ~ GRADING PLAN C.201 ~ SPOT ELEVATIONS

OIL - GAS WELLS

ACCORDING TO EDWARD ALTON MAY JR'S ENVIRONMENTAL IMPACT STUDY OF ABANDONED OIL AND GAS WELLS IN LEE'S SUMMIT, MISSOURI IN 1995, THERE ARE NOT OIL AND GAS WELLS WITHIN 185 FEET OF THE PROPERTY AS SURVEYED

FLOOD INFORMATION:

The property is located in Zone "X" areas outside the 100 year flood plain per FEMA Map 29095C0532G, dated

UTILITY COMPANIES:

THE FOLLOWING LIST OF UTILITY COMPANIES IS PROVIDED FOR INFORMATION ONLY. WE DO NOT OFFER ANY GUARANTEE OR WARRANTY THAT THIS LIST IS COMPLETE OR ACCURATE. THE CONTRACTOR SHALL BE RESPONSIBLE FOR CONTACTING ALL UTILITY COMPANIES THAT MAY BE AFFECTED BY THE PROPOSED CONSTRUCTION AND VERIFYING THE ACTUAL LOCATION OF EACH UTILITY LINE. THE CONTRACTOR SHALL NOTIFY ENGINEERING SOLUTIONS AT 816.623.9888 OF ANY CONFLICT WITH PROPOSED IMPROVEMENTS.

SPIRE ~ 756-5261

SOUTHWESTERN BELL TELEPHONE ~ 761-5011 COMCAST CABLE ~ 795-1100

WILLIAMS PIPELINE ~ 422-6300

CITY OF LEE'S SUMMIT PUBLIC WORKS ~ 969-1800 CITY OF LEE'S SUMMIT PUBLIC WORKS INSPECTIONS ~ 969-1800

CITY OF LEE'S SUMMIT WATER UTILITIES ~ 969-1900

MISSOURI ONE CALL (DIG RITE) ~ 1-800-344-7483

GENERAL NOTES:

1 ~ ALL CONSTRUCTION SHALL CONFORM TO THE CITY OF LEE'S SUMMIT DESIGN AND CONSTRUCTION MANUAL AS ADOPTED BY ORDINANCE

2 ~ ALL REQUIRED EASEMENTS WITHIN THE BOUNDARY OF THIS PROJECT SHALL BE PROVIDED BY SEPARATE DOCUMENT 3 ~ ANY REQUIRED EASEMENT LOCATED OUTSIDE OF THE BOUNDARY OF THIS PROJECT SHALL BE PROVIDED FOR BY SEPARATE

INSTRUMENT PRIOR TO ISSUANCE OF CONSTRUCTION PERMITS. 4 ~ THE CONTRACTOR SHALL CONTACT THE CITY'S DEVELOPMENT SERVICES ENGINEERING INSPECTION TO SCHEDULE A

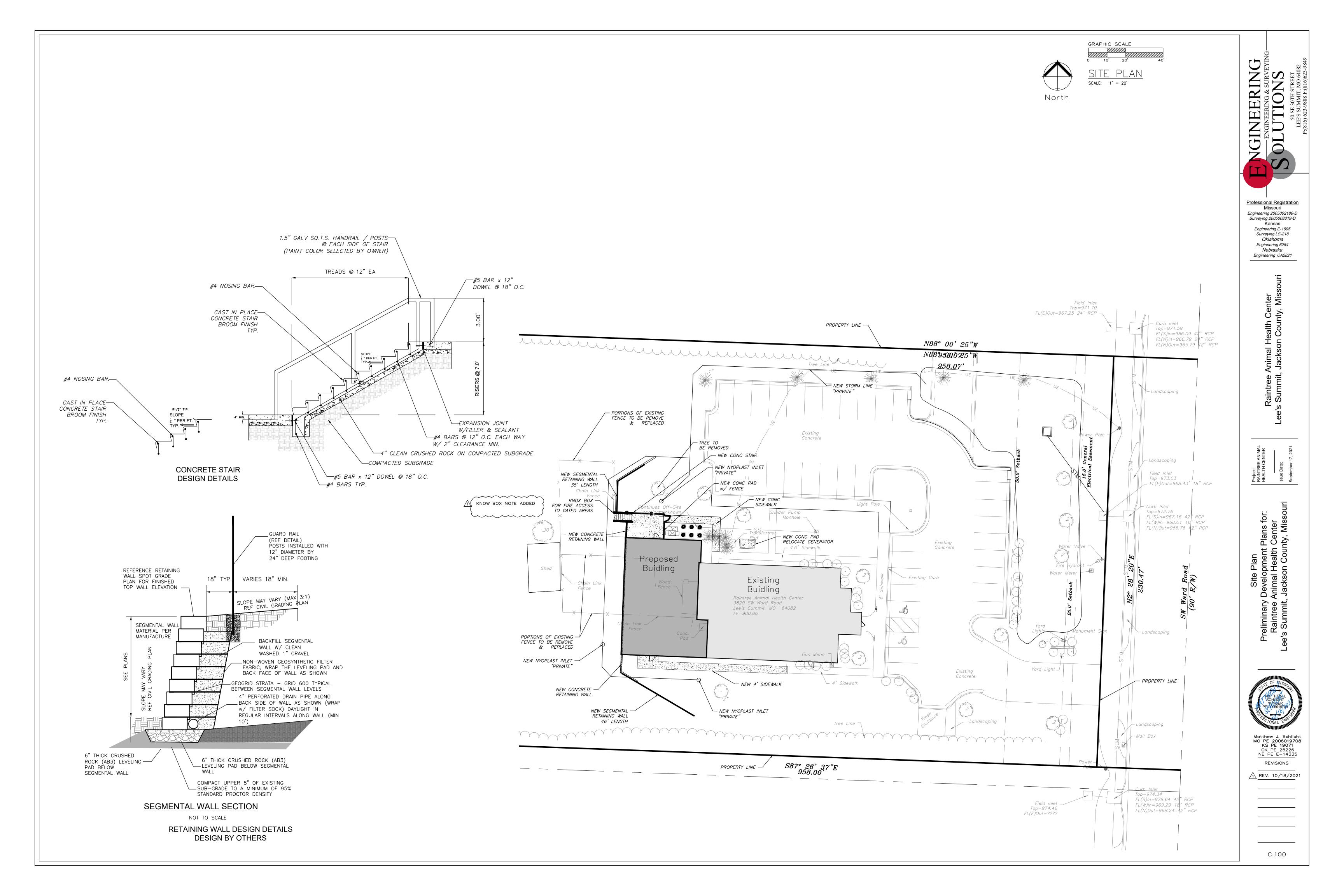
PRE-CONSTRUCTION MEETING WITH AN INSPECTOR PRIOR TO ANY LAND DISTURBANCE WORK AT (816) 969-1200. 5 ~ THE CONTRACTOR SHALL NOTIFY ENGINEERING SOLUTIONS AT 816.623.9888 OF ANY CONFLICT WITH THE IMPROVEMENTS PROPOSED BY

THESE PLANS AND SITE CONDITIONS. 6 ~ THE CONTRACTOR SHALL NOTIFY THE CITY ENGINEER AND OBTAIN THE APPROPRIATE BLASTING PERMITS FOR A REQUIRED BLASTING. IF BLASTING IS ALLOWED, ALL BLASTING SHALL CONFORM TO STATE REGULATIONS AND LOCAL ORDINANCES.

ALL CONSTRUCTION SHALL FOLLOW THE CITY OF LEE'S SUMMIT DESIGN AND CONSTRUCTION MANUAL AS ADOPTED BY ORDINANCE 5813. WHERE DISCREPANCIES EXIST BETWEEN THESE PLANS AND THE DESIGN AND CONSTRUCTION MANUAL, THE DESIGN AND CONSTRUCTION MANUAL SHALL PREVAIL.

NG $\boldsymbol{\alpha}$ Professional Registration Missour Engineering 2005002186-D Surveying 2005008319-D Kansas Engineering E-1695 Surveying LS-218 Oklahoma Engineering 6254 Nebraska Engineering CA2821 Ce. ealth Coui Τς ٦ ee mit Rair s Sui Project RAINTI HEALT Plans Cente ntv. Mi λt, ent SHEE. S COVER 5 Preliminary Develo Raintree Animal e's Summit Motthew J. Schlicht MO PE 2006019708 KS PE 19071 OK PE 25226 NE PE E-14335 REVISIONS A REV. 10/18/2021

C.001







 $\frac{\text{GRADING PLAN}}{\text{SCALE: 1" = 50'}}$

<u>Notes</u>

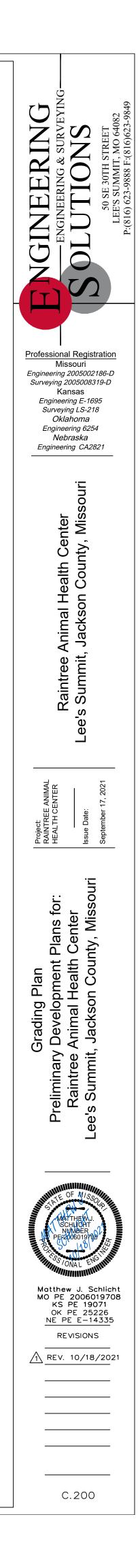
1. Contractor is responsible for verifying all existing utility locations prior to excavation 2. There are no known natural or artificial water storage detention areas, or

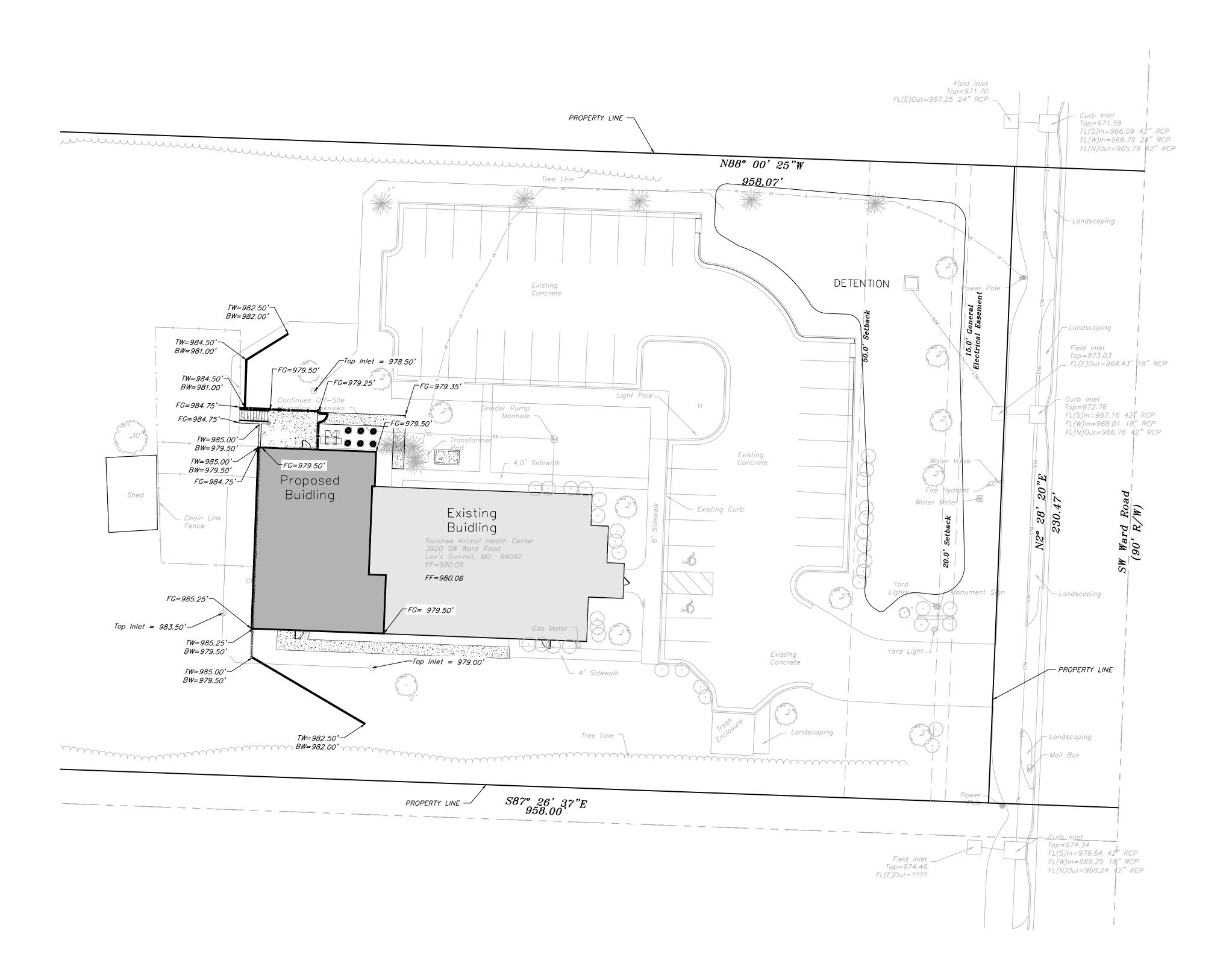
wetlands in the area designated for construction 3. No part of the project lies within the 100 year flood plain

4. All erosion and sediment control measures need to be implemented prior to construction 5. Additional erosion control may be required by the Clty Engineer, Design Engineer or Owner at any time problematic areas are noted in the field or existing measures are found to be ineffective

6. Soil Stabilization of disturbed areas shall be completed within 14 days of construction inactivity

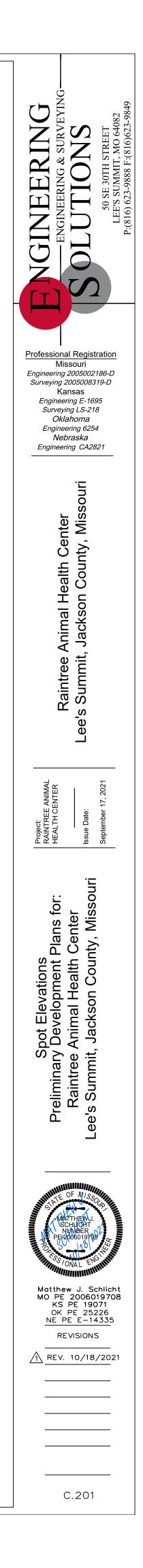
7. Contractor responsible for all density testing of roadway subgrade and granular base.

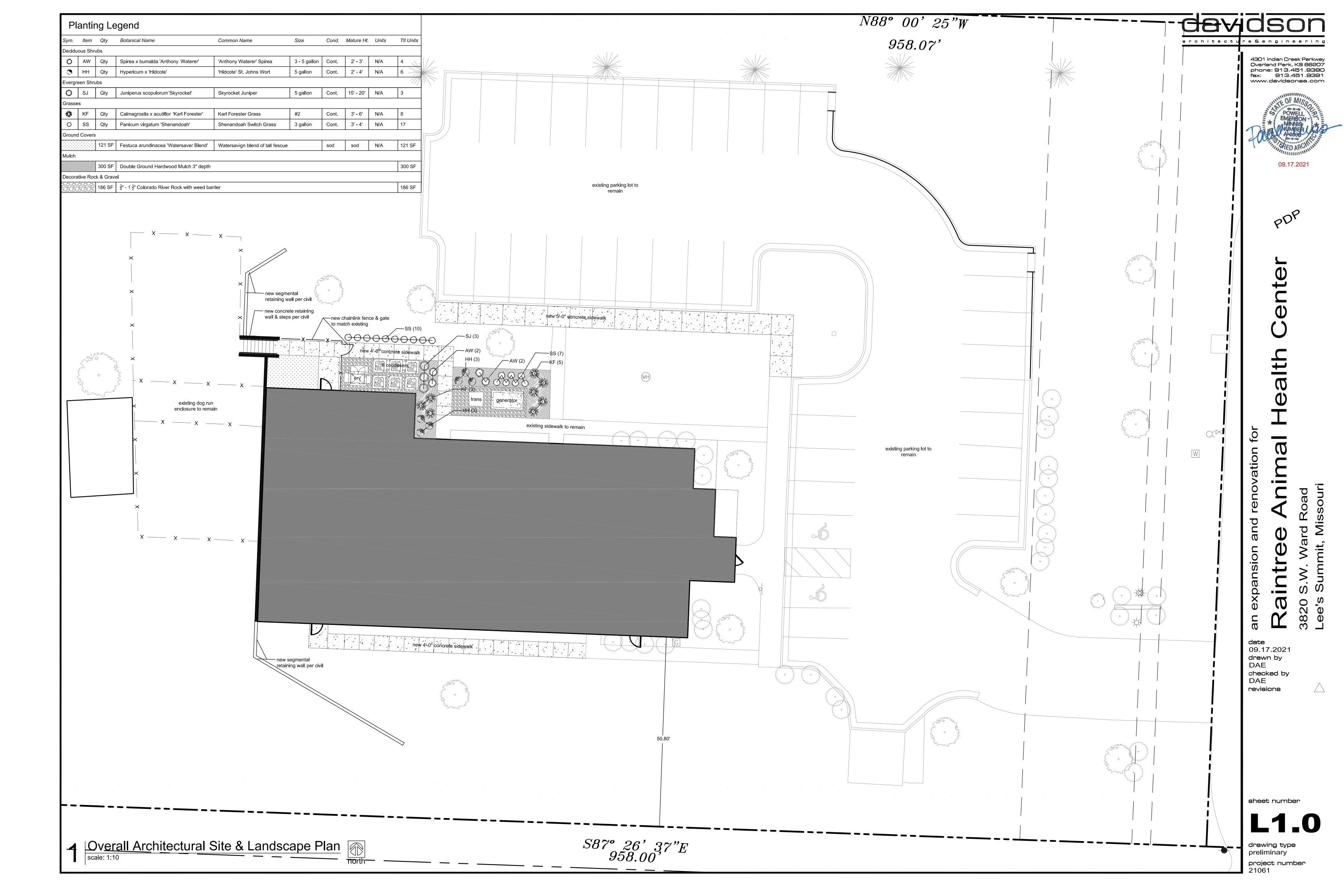


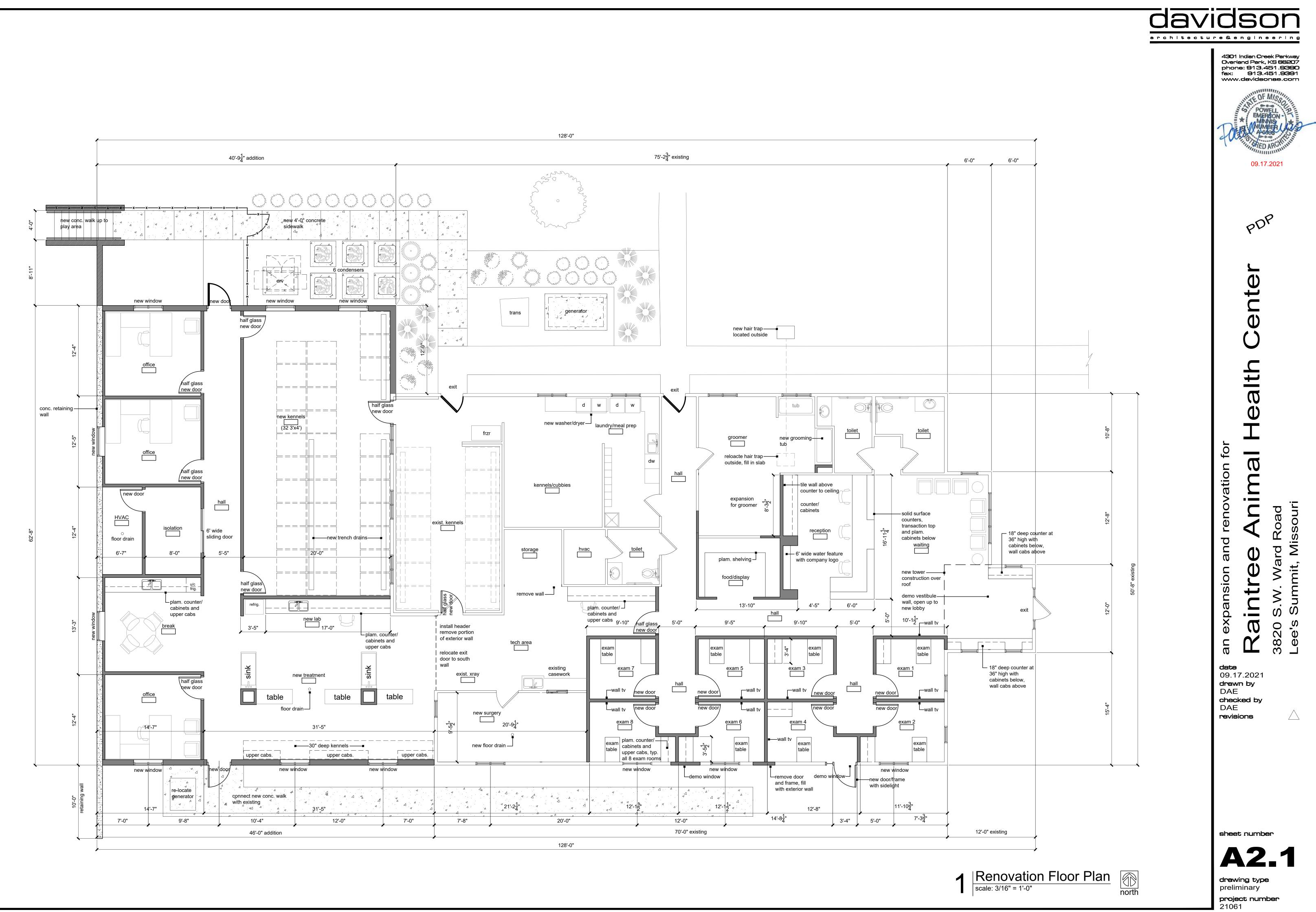





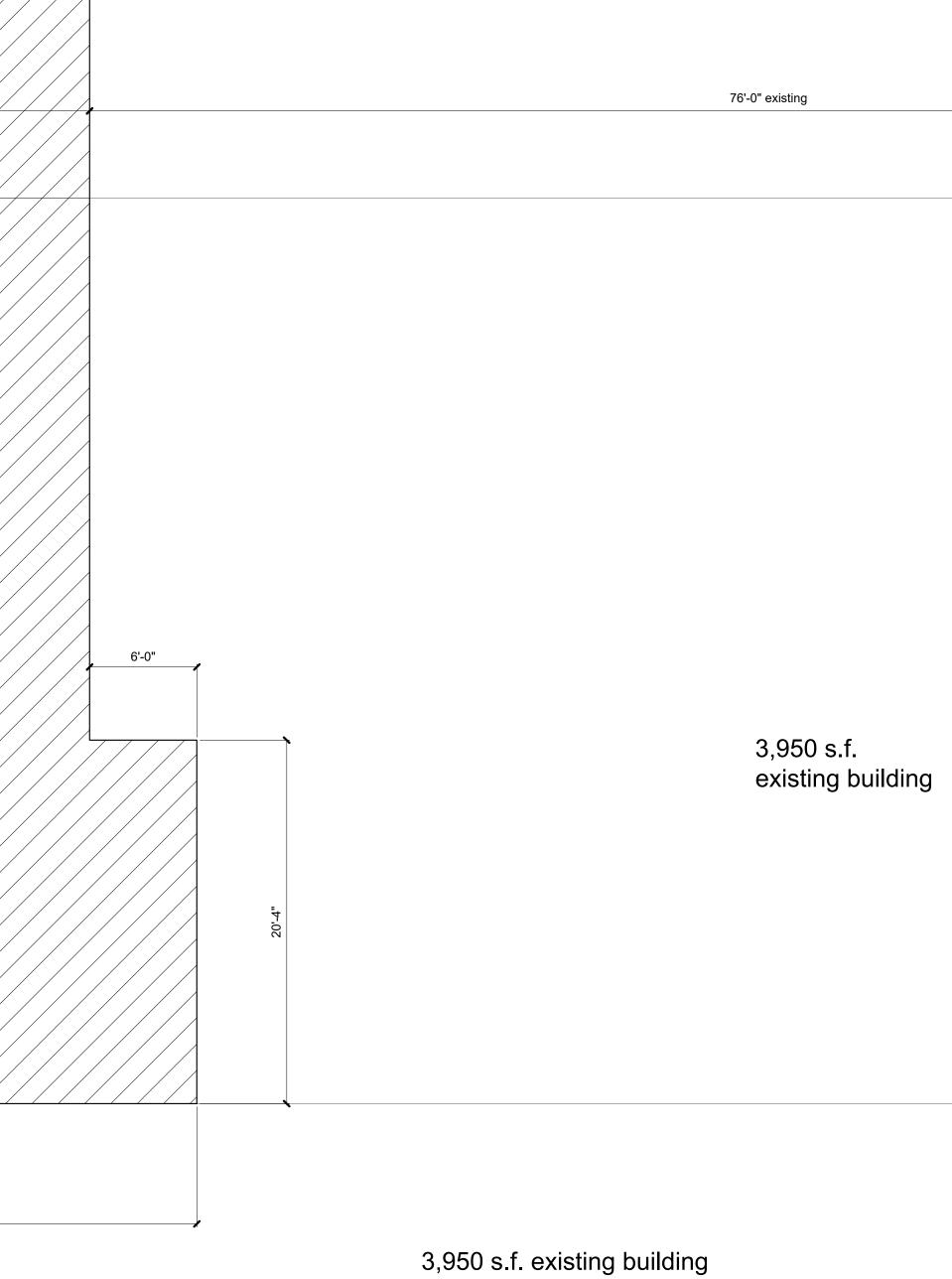
 $\frac{SPOT ELEVATIONS}{SCALE: 1" = 20'}$








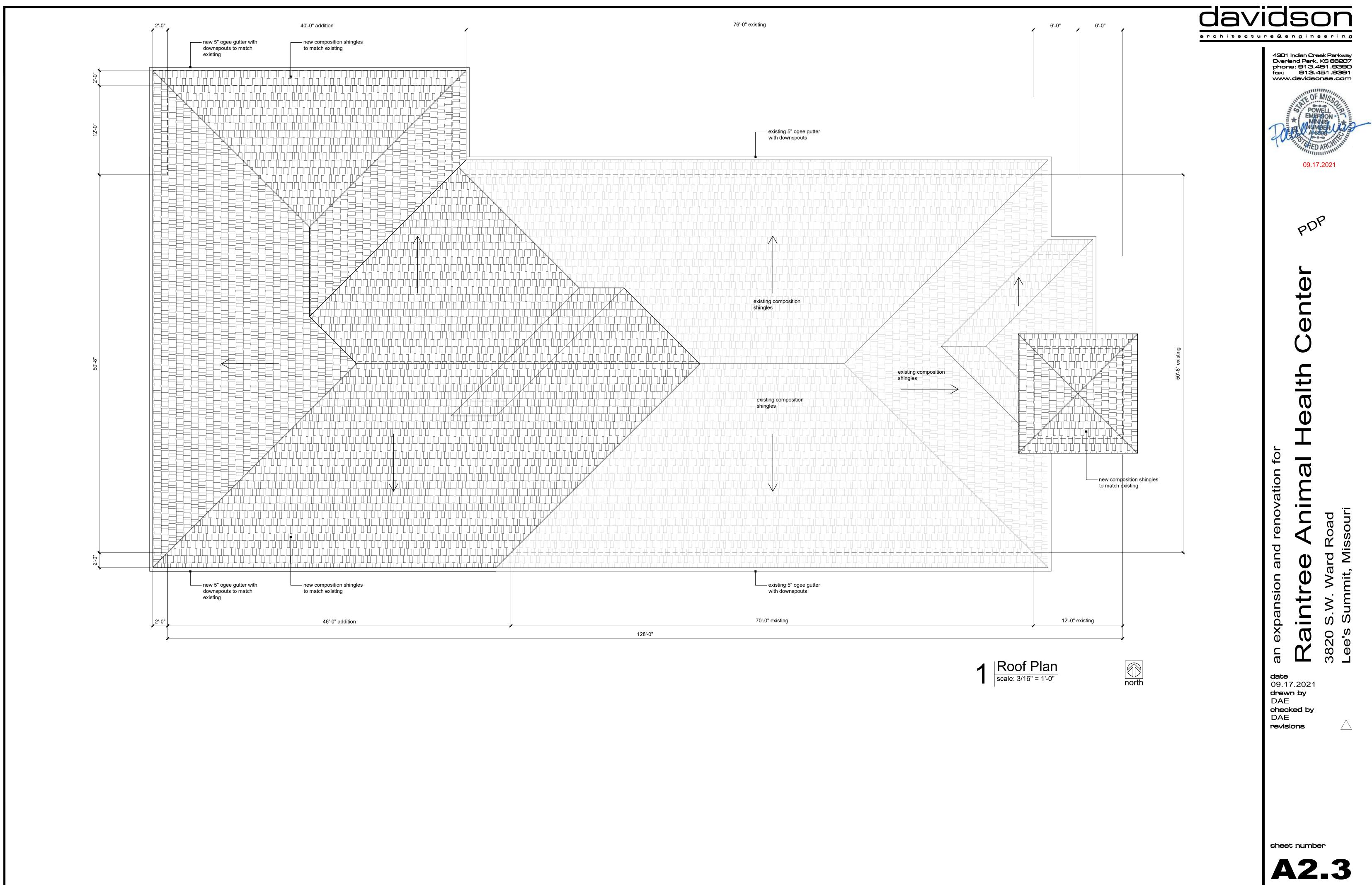




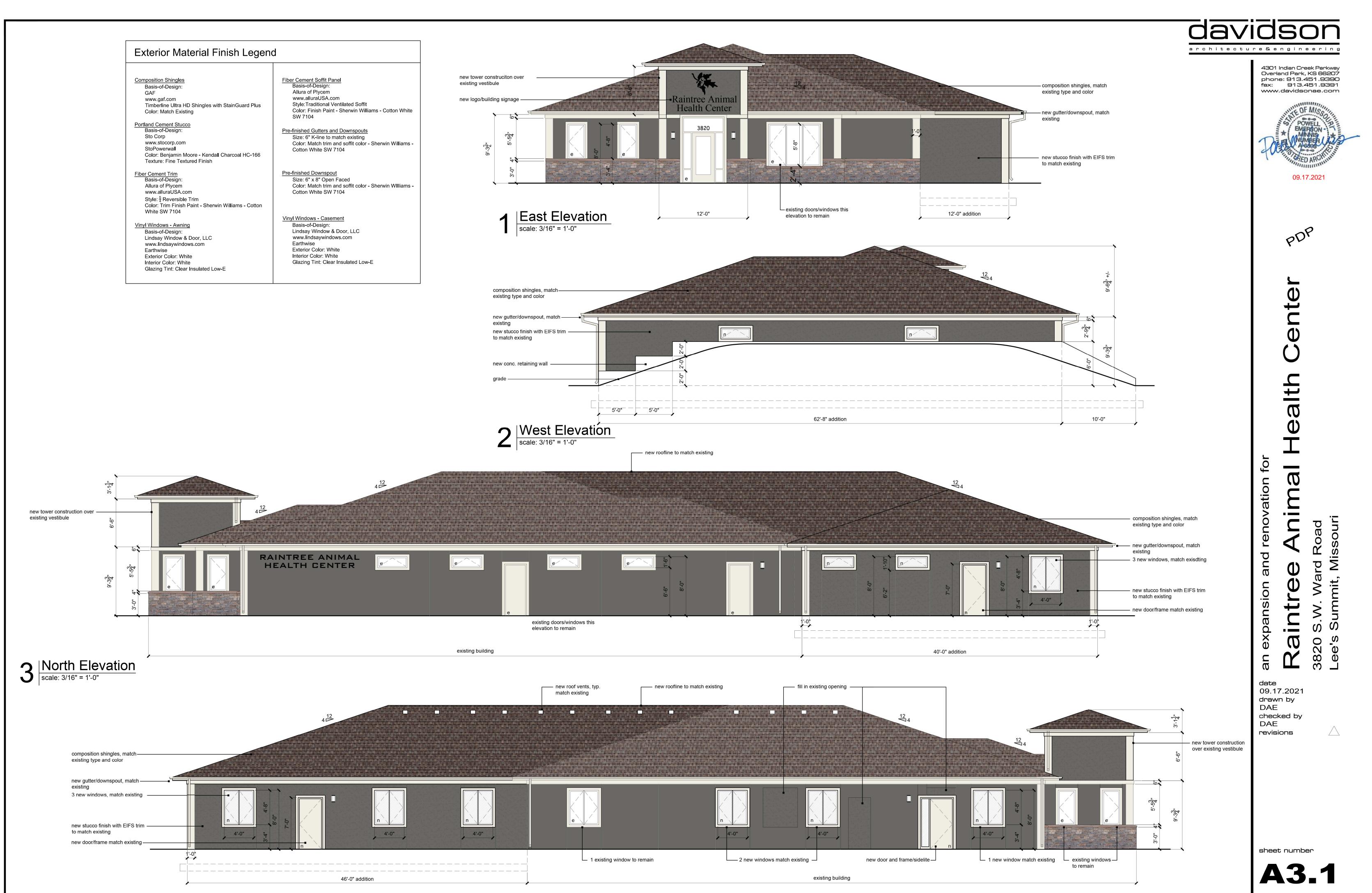
 $\frac{2,630 \text{ s.f. addition}}{6,580 \text{ s.f. total}}$



drawing type preliminary **project number** 21061



drawing type preliminary **project number** 21061



4 South Elevation scale: 3/16" = 1'-0" drawing type preliminary project number 21061